OIL POLLUTION RESEARCH AND TECHNOLOGY PLAN

Fiscal Years 2022-2027



INTERAGENCY COORDINATING COMMITTEE ON OIL POLLUTION RESEARCH (ICCOPR)

December 2021

































DISCLAIMER

This Oil Pollution Research and Technology Plan (OPRTP) presents the collective opinion of the 16 departments and agencies that constitute the members of Interagency Coordinating Committee on Oil Pollution Research (ICCOPR), regarding the status and current focus of the federal oil pollution research, development, and demonstration program (established pursuant to section 7001(c) of the Oil Pollution Act of 1990 (33 U.S.C. 2761(c))). The statements, positions, and research priorities contained in this OPRTP may not necessarily reflect the views or policies of an individual department or agency, including any component of a department or agency that is a member of ICCOPR. This OPRTP does not establish any regulatory requirement or interpretation, nor implies the need to establish a new regulatory requirement or modify an existing regulatory requirement.

TABLE OF CONTENTS

TABLE OF	F CONTENTS	3
	IGURES	
	ABLES	
	CRONYMS	
	DNS	
	/E SUMMARY	
INTRODU	CTION	32
Backgro	ound	32
Purpose	e of the Plan	33
Scope a	and Use of the Plan	34
PART ON	E – OIL POLLUTION RESEARCH	36
1.	The Need for Oil Pollution Research	36
1.1	U.S. Oil Production	38
1.2	History of Oil Spills in the U.S.	41
1.3	Analysis of the Oil Spill System	44
1.4	Potential High-Risk Spill Sources	46
1.4.1	Exploration and Production Facilities	46
1.4.2	Onshore and Offshore Pipelines	47
1.4.3	Railroads	49
1.4.4	Refining and Storage Operations	50
1.4.5	Maritime and Riverine Transport – Tank Vessels (Ships & Barge) and Non-Tank Vessels	52
1.4.6	Oil Tankers	52
1.4.7	Renewable Energy Systems	55
1.5.	Regional and Geographic Areas of Interest	56
2.	Federal Oil Pollution Research	59
2.1	ICCOPR	59
2.1.1	Origin	59
2.1.2	ICCOPR Membership	59
2.2	Other Federal Stakeholders and Entities	
2.2.1	Arctic Executive Steering Committee (AESC)	70
222	Deepwater Horizon Natural Resource Damage Assessment (NRDA) Trustee Council	71

2.2	.3	Department of the Interior (DOI) Inland Oil Spill Preparedness Program (IOSPP)	71
2.2	.4	National Offshore Safety Advisory Committee (NOSAC)	71
2.2	.5	Federal Oil Spill Team for Emergency Response Remote Sensing (FOSTERRS)	72
2.2	.6	Federal Rail Administration (FRA)	72
2.2	.7	NOAA RESTORE Act Science Program	72
2.2	.8	Gulf Restoration Science Programs Ad Hoc Coordination Forum	73
2.2	.9	Gulf Coast Ecosystem Restoration Council	73
2.2	.10	Gulf States Marine Fisheries Commission (GSMFC)	73
2.2	.11	Gulf of Mexico Fishery Management Council (GMFMC)	74
2.2	.12	U.S. Marine Mammal Commission (MMC)	74
2.2	.13	National Academy of Sciences Gulf Research Program (GRP)	74
2.2	.14	National Institute of Environmental Health Sciences (NIEHS)	75
2.2	.15	U.S. National Response Team (NRT) - Science and Technology (S&T) Committee	75
2.2	.16	National Science Foundation (NSF)	76
2.2	.17	North American Wetlands Conservation Act (NAWCA) Gulf of Mexico Funds	76
2.3	F	ederal Research Laboratories and Testing Facilities	77
2.3	.1	Ohmsett	77
2.3	.2	USCG Research, Development, Test and Evaluation (RDT&E)	77
2.3	.3	USCG National Center of Expertise (NCOE) for the Great Lakes	77
2.3	.4	USCG Marine Safety Laboratory	78
2.3	.5	U.S. EPA National Risk Management Research Laboratory (NRMRL)	78
2.3	.6	USGS National Crude Oil Spill Fate and Natural Attenuation Research Site	78
2.3	.7	USACE Research and Development Center (ERDC)	79
2.3	.8	Hollings Marine Laboratory (HML)	80
2.3	.9	U.S. Naval Research Laboratory (NRL) Detachments	80
2.3	.10	Pacific Northwest National Laboratory (PNNL)	80
2.4	С	oastal and Ocean Research Vessels	81
2.4	.1	USCG Vessels	81
2.4	.2	USEPA Vessels	81
2.4	.3	MARAD Vessels	81
2.4	.4	NOAA Vessels	82
2.5	0	il Spill Field Research	82
3.	N	on-Federal Oil Pollution Research Entities	82
3.1	S	ate Organizations	83

	3.1.1	Alaska Department of Environmental Conservation (ADEC)	83
	3.1.2	California Office of Spill Prevention and Response (CAOSPR)	83
	3.1.3	Florida	84
	3.1.4	Pacific States/British Columbia Oil Spill Task Force	84
	3.1.5	Texas General Land Office (TXGLO)	84
	3.1.6	Washington Department of Ecology (WADOE)	85
3.	2 In	dustry	85
	3.2.1	American Petroleum Institute (API) Joint Industry Task Force (JITF)	85
	3.2.2	American Salvage Association (ASA)	85
	3.2.3	Arctic Oil Spill Response (OSR) Joint Industry Program (JIP)	86
	3.2.4	Association of Petroleum Industry Co-op Managers (APICOM)	86
	3.2.5	Industry Technical Advisory Committee (ITAC)	86
	3.2.6	International Petroleum Industry Environmental Conservation Association (IPIECA)	86
	3.2.7	International Spill Control Organization (ISCO)	87
	3.2.8	International Tanker Owners Pollution Federation (ITOPF)	87
	3.2.9	Petroleum Environment Research Forum (PERF)	87
	3.2.10	Pipeline Research Council International (PRCI)	87
	3.2.11	Spill Control Association of America (SCAA)	88
3.	3 In	dependent Research Interests	88
	3.3.1	Cook Inlet Regional Citizen's Advisory Committee (CIRCAC)	88
	3.3.2	Gulf of Mexico Alliance (GOMA)	
	3.3.3	Gulf of Mexico Research Initiative (GoMRI)	89
	3.3.4	National Fish and Wildlife Federation (NFWF)	89
	3.3.5	The Native Village of Eyak	90
	3.3.6	Ocean Energy Safety Institute (OESI)	90
	3.3.7	Oil Spill Recovery Institute (OSRI)	91
	3.3.8	Pew Charitable Trusts (PCT) Arctic Science Program	91
	3.3.9	Prince William Sound Regional Citizen's Advisory Committee (PWSRCAC)	92
	3.3.10	Ship Structure Committee	92
	3.3.11	World Wildlife Foundation (WWF) Arctic Program	92
3.	4 Ad	cademia	92
	3.4.1	Arctic Domain Awareness Center (ADAC)	93
	3.4.2	Florida RESTORE Act Center of Excellence Program (FLRACEP)	93

3.4.3	Gulf of Mexico Research Consortia	93
3.4.4	Gulf of Mexico University Research Collaborative (GOMURC)	96
3.4.5	Harte Research Institute for Gulf of Mexico Studies (HRI)	96
3.4.6	Integrated Ocean Observing System (IOOS)	96
3.4.7	Louisiana State University (LSU) Center for Energy Studies	97
3.4.8	Mississippi Based RESTORE Act Center of Excellence (MBRACE)	97
3.4.9	Monterey Bay Aquarium Research Institute (MBARI)	97
3.4.10	NOAA's National Sea Grant College Program	98
3.4.11	National University Rail (NURail) Center	98
3.4.12	Oil Spill Academic Task Force (OSATF)	98
3.4.13	Poker Flat Research Range	98
3.4.14	RESTORE Act Center of Excellence for Louisiana (LA-COE)	99
3.4.15	Subsea Systems Institute (SSI)	99
3.4.16	Texas OneGulf	99
3.4.17	Scripps Institution of Oceanography (SIO)	99
3.4.18	UAA/SIT Center of Excellence for Maritime Research (CMR)	100
3.4.19	U.S. Coast Guard Academy (USCGA) Center for Arctic Study & Policy (CASP)	100
3.4.20	University of New Hampshire (UNH) Oil Spill Centers	100
3.4.21	Woods Hole Oceanographic Institution (WHOI)	101
3.5 I	nternational Efforts	101
3.5.1	Arctic Council	101
3.5.2	Australia	102
3.5.3	Canada	103
3.5.4	Centre of Documentation, Research and Experimentation on Accidental Water Pollution (CEDRE)	104
3.5.5	China	104
3.5.6	European Union (EU)	105
3.5.7	France	105
3.5.8	International Maritime Organization (IMO)	106
3.5.9	Kill-Spill	107
3.5.10	Mexico	107
3.5.11	Norway	108
3.5.12	Russia	109
3.5.13	United Kingdom (UK)	109

3.6	Non-Federal Oil Pollution Testing Facilities	. 110
3.6.1	COOGER Testing Facilities	. 110
3.6.2	P. CEDRE Technical Facilities	. 110
3.6.3	Churchill Marine Observatory (CMO)	. 110
3.6.4	International Institute for Sustainable Development (IISD) Experimental Lakes Area (ELA).	. 111
3.6.5	Ocean, Coastal and River Engineering Research Center	. 111
3.6.6	PRCI Technology Development Center (TDC)	. 112
3.6.7	SINTEF Sealab	. 112
3.6.8	Texas A&M Corpus Christi Center for Coastal Studies (CCS)	. 112
3.6.9	Texas A&M Corpus Christi National Spill Control School (NSCS)	. 113
4.	Structuring Oil Pollution Research	. 113
4.1	Introduction to the Oil Spill Research Framework	. 113
4.2	Classes	. 114
4.3	Standing Research Areas (SRAs)	. 116
4.3.1	1 Prevention SRAs	. 117
4.3.2	2 Preparedness SRAs	. 123
4.3.3	Response SRAs	. 125
4.3.4	1 Injury Assessment and Restoration SRAs	. 131
4.4	Research Needs	. 134
4.5	Projects	. 134
5.	Knowledge Transfer and Advancement	. 135
5.1	Factors Affecting Research and Technology Program Success	. 135
5.1.1	1 Funding	. 135
5.1.2	2 Continuity of Research	. 137
5.1.3	3 Field Testing	. 138
5.1.4	Building the Next Generation of Researchers	. 138
5.1.5	5 Public Perceptions	. 140
5.2	Communicating Research and Technology Efforts	. 140
5.2.1	1 ICCOPR OPRTP	. 140
5.2.2	2 ICCOPR Biennial Reports to Congress	. 140
5.2.3	3 ICCOPR Meetings	. 141
5.2.4	4 Meetings with Other Entities	. 141
5.2.5	5 Demonstration Proiects	. 142

5.2.	6 Conferences	142
5.2.	7 Workshops and Seminars	143
5.2.	8 Publications	143
5.2.	9 Newsletters	144
5.2.	10 Internet and Social Media	144
5.3	Monitoring the Status of Oil Pollution Technologies	144
PART TW	O – ESTABLISHING RESEARCH PRIORITIES	145
6.	Oil Pollution Research Needs Identification and Prioritization Process	145
6.1	Research Needs Identification Process	146
6.1.	1 Identification of Sources for Research Needs	146
6.1.	2 Subject Matter Expert (SME) Research Needs Evaluation	146
6.1.	3 Data Call	148
6.1.	4 Public Listening Sessions	149
6.1.	5 Extraction and Consolidation of Research Needs	149
6.1.	6 Assignment of Research Needs to an SRA	149
6.2	Research Need Prioritization Process	150
6.2.	Development of Research Needs Survey	150
6.2.	2 Administration of Survey to SMEs	151
6.2.	3 Processing of Survey Results	151
6.2.	4 Identification of Top Priority Research Needs for Each SRA	152
7.	Assessment of Oil Spill Technologies and Noteworthy Oil Spills	153
7.1	Oil Groups	153
7.2	Assessment of Current and Emerging Technologies	153
7.2.	Bioremediation	153
7.2.2	2 Skimmers	154
7.2.3	3 Sorbents	155
7.2.4	Solidifying Agents	155
7.2.5	Dispersants	156
7.2.6	S In-Situ Burning (ISB)	157
7.2.7	7 Remote Sensing	157
7.2.8	,	
7.2.9	Remotely Operated Vehicles (ROVs)	159
7.2 ′	10 Unmanned Aerial Systems (UAS)	159

7.2.1	1 Booms 160	
7.2.1	2 Herding Agents	161
7.2.1	3 Models/Common Operating Pictures (COPs)	161
7.2.1	4 Pipeline System Technology	162
7.2.1	5 Rail Transportation Technology	162
7.2.1	6 Geohazard Identification	163
7.2.1	7 Well Control Technologies	163
7.2.1	8 Subsea Automation and Reliability	164
7.3	Influence of Environmental Conditions on Response Equipment	165
7.4	Noteworthy Oil Spill Incident	165
7.4.1	Vessel Spills	166
7.4.2	2 Offshore Drilling Operations	170
7.4.3	3 Offshore Pipeline Spills	172
7.4.4	Onshore Pipeline Spills	174
7.4.5	Facility Spills	176
8.0	Current State of Oil Pollution Knowledge	178
8.1	UNH Oil Spill Centers Workshops	178
8.2	U.S. Department of Energy (USDOE) Programs	183
8.3	National Petroleum Council: Arctic Potential – Realizing the Promise of U.S. Arctic Oil and Resources	
8.4	Industry Reports	184
8.5	NAS: Spills of Diluted Bitumen from Pipelines: A Comparative Study of Environmental Fate, Effects, and Response (2016)	
8.6	NAS: The Use of Dispersants in Marine Oil Spill Response (2020)	186
8.7	GoMRI Synthesis and Legacy	187
8.8	ADAC: Arctic Incidents of National Significance (IoNS) Workshops	189
8.9	NAS GRP Workshops	190
8.10	Prince William Sound (PWS) OSRI	192
9.0	Oil Spill Research and Technology Priority Research Needs	193
9.1	Prevention Priority Research Needs	195
9.1.1	10000 Series: Human Error Factors Research Priorities (Section 4.3.1.1)	195
9.1.2	2 10100 Series: Offshore Facilities and Systems Research Priorities (Section 4.3.1.2)	196
9.1.3	3 10200 Series: Onshore Facilities and Systems Research Priorities (Section 4.3.1.3)	197
9.1.4	10300 Series: Waterways Management Research Priorities (Section 4.3.1.4)	198

9.1.5	10400 Series: Vessel Design Research Priorities (Section 4.3.1.5)	199
9.1.6	10500 Series: Drilling Research Priorities (Section 4.3.1.6)	200
9.1.7	10600 Series: Rail and Truck Transportation Research Priorities (Section 4.3.1.7)	201
9.1.8	10700 Series: Pipeline Systems Research Priorities (4.3.1.8)	202
9.1.9	10800 Series: Geohazards Research Priorities (4.3.1.9)	. 203
9.1.10	10900 Series: Subsea Systems Automation and Reliability Research Priorities (4.3.1.10)	204
9.2 F	Preparedness Priority Research Needs	205
9.2.1	20000 Series: Pre-spill Baseline Studies Research Priorities (4.3.2.1)	205
9.2.2	20100 Series: Response Management Systems Research Priorities (Section 4.3.2.2)	206
9.2.3	20200 Series: Renewable Energy Systems Research Priorities (Section 4.3.2.3)	207
9.3 F	Response Priority Research Needs	208
9.3.1	30000 Series: Structural Damage Assessment and Salvage Research Priorities (Section 4.3.3.1)	208
9.3.2	30100 Series: At-Source Control and Containment Research Priorities (Section 4.3.3.2)	209
9.3.3	30200 Series: Chemical and Physical Modeling and Behavior Research Priorities (4.3.3.3)	. 209
9.3.4	30300 Series: Oil Spill Detection and Surveillance Research Priorities (Section 4.3.3.4)	212
9.3.5	30400 Series: In- and On-water Containment and Recovery Research Priorities (Section 4.3.3.5)	213
9.3.6	30500 Series: Shoreline Containment and Recovery Research Priorities (Section 4.3.3.6)	214
9.3.7	30600 Series: Dispersants Research Priorities (Section 4.3.3.7)	215
9.3.8	30700 Series: In-Situ Burning (ISB) Research Priorities (Section 4.3.3.8)	217
9.3.9	30800 Series: Alternative Chemical Countermeasures Research Priorities (Section 4.3.3.9) 218
9.3.10	30900 Series: Oily and Oil Waste Disposal Research Priorities (Section 4.3.3.10)	219
9.3.11	31000 Series: Bioremediation Research Priorities (Section 4.3.3.11)	220
9.4 I	njury Assessment and Restoration Priority Research Needs	221
9.4.1	40000 Series: Environmental Effects and Ecosystem Recovery Research Priorities (Sectio 4.3.4.1)	
9.4.2	40200 Series: Environmental Restoration Methods and Technologies Research Priorities (Section 4.3.4.2)	223
9.4.3	40300 Series: Human Safety and Health Research Priorities (Section 4.3.4.3)	224
9.4.4	40400 Series: Sociological and Economic Effects Research Priorities (Section 4.3.4.4)	225
REFERENC	ES	227
APPENDIC	ES	245
A. 1	Numbered List of Standing Research Areas (SRAs)	245
R I	ist of Research Priorities (Raw Data) and Sources – 2021 Database	245

C.	Survey Technical Report	245
D.	Potential Impacts to Spill Response Options	. 245

LIST OF FIGURES

Figure 1- 1 Torrey Canyon oil spill in 1967 (Source: ITOPF, 2017).	Error! Bookmark not defined.
Figure 1- 2 The start of the commercial oil industry in the U.S. – Wells Museum)	
Figure 1- 3 The Lakeview Gusher, CA; the U.S.'s single largest we Valley Geology)	
Figure 1- 4 Petroleum and other Liquid Estimated Consumption, bpd) for 1949 - 2019 in the U.S. (Source: EIA, 2020b)	•
Figure 1- 5 U.S. domestic shale gas plays (Source: EIA, 2016)	40
Figure 1- 6 Shipments of U.S. crude oil moved by pipeline, tanker (2000 – 2019) (Source: Bureau of Transportation Statistics, 2020)	
Figure 1- 7 Largest oil spills affecting U.S. waters (1969-2017) (Sc	ource: NOAA, 2017)42
Figure 1- 8 Volume of oil spills by source in the USCG's jurisdictic 2017)	
Figure 1- 9 Oil spills from pipeline and rail transportation (2002-2	2 016) (Source: Ramseur, 2 017) 44
Figure 1- 10 Oil Supply Chain (Source: VanHaverbeke, 2012)	Error! Bookmark not defined.
Figure 1- 11 Canada crude oil export by destination (2018) (Sour defined.	ce: EIA, 2019)Error! Bookmark not
Figure 1- 12 Active and proposed Canadian and U.S. tar sands oil CAPP)	·
Figure 1- 13 Total crude oil transported by rail (thousand bbls) (S	ource: EIA, 2020c)50
Figure 1- 14 Decline in the number of tanker spills vs the growth (Source: ITOPF, 2019)	•
Figure 1- 15 Number of spills (>700 tonnes) from 1970 to 2019 (
Tigare 1 13 Namber of Spins (>700 tollies) from 1370 to 2013 (Source: ITOPF, 2019)54
Figure 1- 16 Quantities of oil spilt 7 tonnes and over (rounded to (Source: ITOPF, 2019)	nearest thousand) from 1970 to 2019
Figure 1- 16 Quantities of oil spilt 7 tonnes and over (rounded to	nearest thousand) from 1970 to 2019 54 ources (1776-2019) (Source: EIA,

Figure 4-1 The Oil Pollution Research Categorization Framework Classes Error! Bookmark not defined.
Figure 6-1 Major Steps in the Research Needs (RN) Identification and Prioritization ProcessesError! Bookmark not defined.
Figure 9- 1 The Oil Spill Research Categorization Framework Error! Bookmark not defined.

LIST OF TABLES

Table 1- 1 Spill Events that Occurred in the Path of Hurricane Katrina (2005) (Source: Pine, 2006)	51
Table 1- 2 Oil spills impacting navigable U.S. waterways from 2018 – 2020 (Source: USDHS, 2020)	52
Table 2- 1 ICCOPR Membership	60
Table 4- 1 SRAs assigned within the four research Classes Error! Bookmark not def	ined
Table 6- 1 Uniform Research Need Evaluation Rubric	147
Table 6- 2 Research Needs Completed from 2015 - 2021 OPRTP	147
Table 9- 1 SRAs by Research Class	194

LIST OF ACRONYMS

Acronym	Name	
AAAS	American Association for the Advancement of Science	
ACER	Alabama Center for Ecological Resilience	
ADAC	Arctic Domain Awareness Center	
ADDOMEx	Aggregation and Degradation of Dispersants and Oil by Microbial Exopolymers	
ADEC	Alaska Department of Environmental Conservation	
AESC	Arctic Executive Steering Committee	
AIP	Australian Institute of Petroleum	
AIS	Automatic Identification System	
AMOP	Arctic and Marine Oil Spill Program	
AMOSC	Australian Marine Oil Spill Centre	
AMSA	Australian Maritime Safety Authority	
ANWR	Arctic National Wildlife Refuge	
API	American Petroleum Institute	
APICOM	Association of Petroleum Industry Co-op Managers	
ARTES	Alternative Response Technologies Evaluation System	
ASA	American Salvage Association	
ASTM	American Society for Testing and Materials	
ASV	Autonomous Surface Vehicles	
AUV	Autonomous Underwater Vehicles	
BAST	Best Available and Safest Technology	
bbl (s)	Barrel (equals 42 U.S. Gallons)	
BIA	Bureau of Indian Affairs	
BIO COOGER	DFO Canada's Bedford Institute of Oceanography Center for Offshor Oil, Gas and Energy Research	
BLM	Bureau of Land Management	
BOEM	Bureau of Ocean Energy Management	
ВР	British Petroleum	
Bpd	Barrels per day	
BSEE	Bureau of Safety & Environmental Enforcement	
C-IMAGE	Center for the Integrated Modeling and Analysis of the Gulf Ecosystem	
C-MEDS	Consortium for the Molecular Engineering of Dispersant Systems	
CAOSPR	California Office of Spill Prevention and Response	
CARMMHA	Consortium for Advanced Research on Marine Mammal Health Assessment	
CARTHE	Consortium for Advanced Research on Transport of Hydrocarbon in the Environment	
CASP	Center for Arctic Study & Policy	
CBD	NRL's Chesapeake Bay Detachment	
CCS	Center for Coastal Studies	
CDFW	California Department of Fish and Wildlife	
CEDRE	Centre of Documentation, Research and Experimentation on Accidental Water Pollution	

CEQ	Council on Environmental Quality	
CFR	Code of Federal Regulations	
CIRCAC	Cook Inlet Regional Citizen's Advisory Committee	
CMO	Churchill Marine Observatory	
CMR	Center of Excellence for Maritime Research	
	Consortium for Oil Spill Exposure Pathways in Coastal River-Dominated	
CONCORDE	Ecosystems	
СОР	Common Operating Picture	
CPF	Coastal Protection Fund	
CRADA	Cooperative Research and Development Agreement	
CRGC	Consortium for Resilient Gulf Communities	
CRRC	Coastal Response Research Center	
CRREL	USACE's Cold Regions Research and Engineering Laboratory	
CSE	Center for Spills and Environmental Hazards	
CSIRO	Commonwealth Scientific and Industrial Research Organization	
CSOMIO	Consortium for Simulation of Oil-Microbial Interactions in the Ocean	
CWA	Clean Water Act	
CWC	Coastal Waters Consortium	
DECC	Department of Energy and Climate Change	
DEED C	Deep Sea to Coast Connectivity in the Eastern Gulf of Mexico	
DEEP-C	Consortium	
DEEPEND	Deep Pelagic Nekton Dynamics of the Gulf of Mexico Consortium	
DEI	Diversity, Equity, and Inclusion	
DEP	Department of Environmental Protection	
DFO	Department of Fisheries and Oceans Canada	
DHHS	Department of Health and Human Services	
USDHS	Department of Homeland Security	
USDOE	U.S. Department of Energy	
DOI	U.S. Department of the Interior	
USDOT	U.S. Department of Transportation	
DPP	Disaster Preparedness Program	
DRC	Disaster Response Center	
DROPPS	Dispersion Research on Oil: Physics and Plankton Studies Consortium	
DSD	Dispersant Spray Drift	
DWH	Deepwater Horizon	
EC	European Commission	
ECCC	Environment and Climate Change Canada	
ECOGIG	Ecosystem Impacts of Oil and Gas Inputs to the Gulf Consortium	
EEP	Environmental Emergencies Program	
EEZ	Exclusive Economic Zone	
EIA	U.S. Energy Information Administration	
EMSA	European Maritime Safety Agency	
EO	Environmental Observing	
USEPA	U.S. Environmental Protection Agency	
EPPR	Emergency Prevention, Preparedness and Response Working Group	
ERDC	USACE Engineer Research and Development Center	
ERRC	European Response Coordination Center	
ERT	Environmental Response Team	
LIVI	Environmental response ream	

ERW	Electric Resistance Welded
LI \ V V	LICCUITO INCUISTATION VICTORIA

ESB	Environmental Specimen Bank	
ESI	Environmental Sensitivity Index	
ESP	BOEM Environmental Studies Program	
EU	European Union	
FACA	Federal Advisory Committee Act	
FMSAS	•	
FEMA	Florida Marine Spill Analysis System Federal Emergency Management Agency	
FIO	Florida Institute of Oceanography	
FLRACEP	Florida RESTORE Act Center of Excellence Program	
FOSC	Federal-On Scene Coordinator	
FOSTERRS		
	Federal Oil Spill Team for Emergency Response Remote Sensing	
FRA	Federal Railroad Administration	
FRP	Facility Response Plan	
FY	Fiscal Year	
GAO	Government Accountability Office	
GEBF	NFWF Gulf Environmental Benefit Fund	
GIS	Geographic Information Systems	
GISR	Gulf of Mexico Integrated Spill Response Consortium	
GMFMC	Gulf of Mexico Fishery Management Council	
GOMA	Gulf of Mexico Alliance	
GoMOSES	Gulf of Mexico Oil Spill and Ecosystem Science	
GoMRI	Gulf of Mexico Research Initiative	
GOMURC	Gulf of Mexico University Research Collaborative	
GRIIDC	Gulf of Mexico Research Initiative Information and Data Cooperative	
GRP	National Academy of Sciences Gulf Research Program	
GSMFC	Gulf States Marine Fisheries Commission	
GuLF Study	Gulf Long-Term Follow-up Study	
GW	Gigawatts	
HML	Hollings Marine Laboratory	
HMTA	Hazardous Materials Transportation Act	
HPHT	High Pressure/High Temperature	
HRI	Harte Research Institute	
HROV	Hybrid ROV	
IARPC	Interagency Arctic Research Policy Committee	
ICCOPR	Interagency Coordinating Committee on Oil Pollution Research	
ICECON	Ice Conditions Index	
IISD-ELA	International Institute for Sustainable Development Experimental Lakes Area	
ILI	In-Line Inspection	
IMO	International Maritime Organization	
IOGP	International Association of Oil and Gas Producers	
IoNS	Incidents of National Significance	
IOOS	Integrated Ocean Observing System	
IOSC	International Oil Spill Conference	
IOSPP	DOI's Inland Oil Spill Preparedness Program	

	Intermeticanal Detrologue Industry Facility was extal Concernation	
IPIECA	International Petroleum Industry Environmental Conservation Association	
ISB	<i>In-situ</i> Burn	
ISCO	International Spill Control Organization	
ITAC	Industry Technical Advisory Committee	
ITOPF	International Tanker Owners Pollution Federation Limited	
IWI	Intentional Wellhead Ignition	
JCP	Joint Contingency Plan	
JITF	Joint Industry Task Force	
JIP	Joint Industry Program	
LA-COE	RESTORE Act Center of Excellence for Louisiana	
LADC-GEMM	Littoral Acoustic Demonstration Center - Gulf Ecological Monitoring and Modeling Consortium	
LEGEEPA	General Law of Ecological Equilibrium and Environmental Protection	
LiDAR	Light Detection and Ranging	
LNG	Liquefied Natural Gas	
LRAUV	Long Range AUV	
LSU	Louisiana State University	
LTDM	Long Term Data Management	
MARAD	Maritime Administration	
	Marine Pollution (International convention for the Prevention of	
MARPOL	Pollution from Ships)	
MBARI	Monterey Bay Aquarium Research Institute	
MBRACE	Mississippi Based RESTORE Act Center of Excellence	
MCA	Maritime and Coastguard Agency	
MEMAC	Marine Emergency Mutual Aid Center	
META	Maritime Environmental and Technical Assistance	
MMC	U.S. Marine Mammal Commission	
MMPA	Marine Mammal Protection Act	
MMS	[former] Minerals Management Service	
MOC-A	Marine Operations Center, Atlantic	
MOC-P	Marine Operations Center, Pacific	
MOC-PI	Marine Operations Center, Pacific Islands	
MOSSFA	Marine Oil Snow Sedimentation and Flocculent Accumulation	
MPD	Managed Pressure Drilling	
MPRI	Multi-Partner Research Initiative	
MRS	Marine Rescue Service	
MSA	China Maritime Safety Administration	
MSL	PNNL Marine Sciences Laboratory	
MW	Megawatts	
NAS	National Academy of Sciences	
NASA	National Aeronautics & Space Administration	
NAVSEA	Naval Sea Systems Command	
NAWCA	North American Wetlands Conservation Act	
NCOE	National Center of Excellence	
NCP	National Contingency Plan	
	Hadenar contingency i lan	

NDDE	N · · · ID · · · · · · · · · · · · · · ·	
NDRF	National Defense Reserve Fleet	
NEBA	Net Environmental Benefit Analysis	
NEEC	National Environmental Emergencies Center	
NEPA	National Environmental Policy Act	
NESDIS	NOAA's National Environmental Satellite, Data, and Information Service	
NETL	USDOE's National Energy Technology Laboratory	
NFWF	National Fish and Wildlife Federation	
NGO	Non-governmental Organization	
NIEHS	National Institute of Environmental Health Sciences	
NIH	National Institutes of Health	
NIMS	National Incident Management System	
NIST	National Institute of Standards and Technology	
NMFS	NOAA's National Marine Fisheries Service	
NOAA	National Oceanic and Atmospheric Administration	
NOS	NOAA's National Ocean Service	
NOSAC	National Offshore Safety Advisory Committee	
NOWPAP MERRAC	Marine Environmental Emergency Preparedness and Response RAC of NOWPAP	
NPC	National Petroleum Council	
NPFC	United States Coast Guard's National Pollution Funds Center	
NPS	National Parks Service	
NRC	National Response Center	
NRDA	Natural Resource Damage Assessment	
NRL	U.S. Naval Research Laboratory	
NRMRL	U.S. EPA National Risk Management Research Laboratory	
NRPT	NOAA Regional Preparedness Trainings	
NRT	U.S. National Response Team	
NSAR	National Strategy for the Arctic Region	
NSAR-IP	National Strategy for the Arctic Region Implementation Plan	
NSCS	National Spill Control School	
NSF	National Science Foundation	
NT	Northern Territory	
NTNU	Norwegian University of Science and Technology	
NTSB	National Transportation Safety Board	
NUI	Nereid Under Ice	
NURail	National University Rail (NURail) Center	
NWS	NOAA's National Weather Service	
OCS	Outer Continental Shelf	
OESI	Ocean Energy Safety Institute	
OG21	Oil and Gas for the 21st Century	
OMAO	NOAA's Office of Marine and Aviation Operations	
OPA 90	Oil Pollution Act of 1990	
OPRTP	Oil Pollution Research & Technology Plan	
OR&R	NOAA's Office of Response & Restoration	
ORSEC	Organisation de la Réponse de SÉcurité Civile	
MARITIME	organisation de la Reponse de Sedifité Civile	
OSATF	Oil Spill Academic Task Force	
OSC	On Scene Coordinator	
USC	On Scene Coordinator	

OSHA	Occupational Safety & Health Administration	
OSIM	Ocean-Sea Ice Mesocosm	
OSLTF	Oil Spill Liability Trust Fund	
OSMRE	Office of Surface Mining and Reclamation and Enforcement	
OSR	Oil Spill Response	
OSRI	Oil Spill Recovery Institute	
OSRO	Oil Spill Response Organization	
OSP	Oil Sands Products	
OSPR	Oil Spill Preparedness and Response	
OSPD	BSEE's Oil Spill Preparedness Division	
OSV	Ocean Survey Vessel	
OSWG	Oil Spill Working Group	
PAH	Polycyclic Aromatic Hydrocarbons	
PCT	Pew Charitable Trusts	
PDARP	Programmatic Damage Assessment and Restoration Plan	
PEIS	Programmatic Environmental Impact Statement	
PEMEX	Petróleos Mexicanos	
PEMSEA	Partnerships in Environmental Management for the Seas of East Asia	
PERF	Petroleum Environmental Research Forum	
PERSGA/MEMA	PERSGA Marine Emergency Mutual Aide Center	
C	FERSOA Marine Linergency Mutual Alue Center	
PHMSA	Pipeline & Hazardous Materials Safety Administration	
P.L.	Public Law	
PLET	Pipeline End Termination	
PNNL	Pacific Northwest National Laboratory	
PRCI	Pipeline Research Council International	
PROMAM	Navy's Marine Environment Protection Division	
PSBCOSTF	Pacific States/British Columbia Oil Spill Task Force	
PSC	Polar Security Cutter	
PWS	Prince William Sound	
PWSRCAC	Prince William Sound Regional Citizen's Advisory Committee	
RAC	Regional Activity Center	
RAPID	Rapid Response Research	
RAR	Resources at Risk	
RB&P	Regions, Budget, and Policy	
RDC	USCG Research & Development Center	
RDT&E	USCG Research, Development, Test, and Evaluation	
R&D	Research & Development	
R&T	Research & Technology	
RECOVER	Relationships of Effects of Cardiac Outcomes in Fish for Validation of Ecological Risk Consortium	
REMPEC	Regional Marine Pollution Emergency Response Center for the Mediterranean Sea	
REMPEITC- Caribe	Regional Marine Pollution Emergency Information and Training Center for the Wider Caribbean	
REMUS	Remote Environmental Monitoring Unit	
RESTORE	Resources and Ecosystem Sustainability, Tourist Opportunities, and Revived Economies of the Gulf Coast States Act	
RFP	Request for Proposal	
ROPME	Regional Organization for the Protection of the Marine Environment	

ROV	Remotely Operated Vehicle	
ROW	Right of Way	
RRS	Rapid Response Solution	
RRT	Regional Response Team	
RSPA	[former] Research and Special Projects Administration	
RV	Research Vessel	
S&L	GoMRI Synthesis and Legacy	
S&T	Science and Technology	
SCAA	Spill Control Association of America	
SCAT	Shoreline Cleanup Assessment Technique	
SETAC	Society of Environmental Toxicology and Chemistry	
SIO	Scripps Institution of Oceanography	
SIT	Stevens Institute of Technology	
SMART	Special Monitoring of Applied Response Technologies	
SME	Subject Matter Expert	
SONS	Spill of National Significance	
SPCC	Spill Prevention, Control & Countermeasures	
SRA	Standing Research Area	
SRM	Standard Reference Materials	
SSC	NOAA Scientific Support Coordinator	
SSI	Subsea Systems Institute	
STEM	Science, Technology, Engineering, and Mathematics	
SUPSALV	NAVSEA Supervisor of Salvage and Diving	
TAP	Trajectory Analysis Planner	
TC	TransCanada	
TDC	Technology Development Center	
TEES	Texas A&M Engineering Experiment Station	
TXGLO	Texas General Land Office	
UAA	University of Alaska Anchorage	
UAS	Unmanned Aerial Systems	
UIUC	University of Illinois Urbana-Champaign	
UNEP	United Nations Environment Program	
UK	United Kingdom	
UNH	University of New Hampshire	
USACE	United States Army Corps of Engineers	
USARC	United States Arctic Research Commission	
USBR	U.S. Bureau of Reclamation	
USCG	United States Coast Guard	
USCGA	United States Coast Guard Academy	
USDA	United States Department of Agriculture	
USGS	United States Geological Survey	
USFA	United States Fire Administration	
USFWS	United States Fish and Wildlife Service	
USV	Unmanned Surface Vehicle	
UTC	University Transportation Center	
VOC	Volatile Organic Compound	
WADOE	Washington Department of Ecology	
	0	

WHOI	Woods Hole Oceanographic Institution	
WWF	World Wildlife Foundation	

DEFINITIONS

ICCOPR uses the following definitions solely for purposes of this Oil Pollution Research and Technology Plan (OPRTP). These definitions do not reflect all existing/relevant statutory and/or regulatory definitions and do not supersede any statutory or regulatory requirements.

- **Allision** is the running of one vessel against another vessel or structure that is stationary. An allision is different from a collision in that a collision is the running of two moving vessels against each other.
- **Applied Research** is any systematic study to gain knowledge or understanding necessary to determine the means by which a recognized and specific need may be met, in this case related to advancing knowledge about oil spill prevention, preparedness, response, mitigation, and restoration/recovery.
- **Basic Research** is any systematic study directed toward fuller knowledge or understanding of the fundamental aspects of phenomena and of observable facts without specific applications towards processes or products in mind.
- Baseline Study refers to studies conducted to gather a set of critical observations or data that provide a basis for comparing conditions before and after an action or event. Baseline studies document the ecological and socioeconomic conditions of an area before an oil system activity or potential spill occurs. These studies providea basis for assessing changes or damages that occur as a result of the activities ora spill.
- **Collision** means the running of two vessels against each other (both under power). A collision is different from an allision where only a single vessel is underway and strikes a stationary vessel or structure.
- **Damages** means injury to natural resources, to real or personal property, loss of subsistence use of natural resources, loss of governmental revenues, loss of profits or earning capacity, and increased cost of additional public services. Damages also include the cost of assessing these injuries. Removal costs and damages covered by OPA 90 are defined in 33 U.S.C § 2702(b)(2).
- **Demonstration** refers to activities that are part of research or development (i.e., that are intended to prove or to test whether a technology or method does, in fact, work). Demonstrations intended primarily to make information available about new technologies or methods should not be included in this definition (NSF, 2009).

- **Development** is any systematic application of knowledge or understanding, directed toward the production of useful materials, devices, and systems or methods, including design, development, and improvement of prototypes and new processes to meet specific requirements.
- **Discharge** means any emission (other than natural seepage), intentional or unintentional, and includes, but is not limited to spilling, leaking, pumping, pouring, emitting, or dumping of oil that is not permitted.
- **Dispersants** means those chemical agents that emulsify, disperse, or solubilize oil into the water column or promote the surface spreading of oil slicks to facilitate dispersal of the oil into the water column
- **Facility** means any structure, group of structures, equipment, or device (other than a vessel) that is used for one or more of the following purposes: exploring for, drilling for, producing, storing, handling, transferring, processing, or transporting oil. This term includes any motor vehicle, rolling stock, or pipeline used for one or more of these purposes. The OPA 90 definition of a facility is codified at 33 U.S.C § 2702(b)(2).
- National Contingency Plan refers to the National Oil and Hazardous Substances Pollution Contingency Plan (40 CFR Part 300), the federal government's blueprint for responding to both oil spills and hazardous substance releases. The NCP is the result of efforts to develop a national response capability and promote coordination among the hierarchy of responders and contingency plans.
- Natural Resource Damage Assessment (or assessment) means the process of collecting and analyzing information to evaluate the nature and extent of injuries resulting from an incident and determine the restoration actions needed to bring injured natural resources and services back to baseline and make the environment and public whole for interim losses.
- **Natural Resources**, for purposes of injury assessment and restoration, refers to land, fish, wildlife, biota, air, water, ground water, drinking water supplies, and other such resources belonging to, managed by, held in trust by, appertaining to, or otherwisecontrolled by the United States (including the resources of the exclusive economiczone), any State or local government or Indian tribe, or any foreign government. Natural resources, for other purposes, may include minerals such as oil and gas.
- Oil refers to oil of any kind or in any form, including, but not limited to, petroleum, fuel oil, sludge, oil refuse, and oil mixed with wastes other than dredged spoil. It may also refer to: fats, oils, or greases of animal, fish, or marine mammal origin; vegetable oils, including oils from seeds, nuts, fruits, or kernels; and, other oils and greases, including synthetic and mineral oils. The Clean Water Act (CWA)

- definition of oil is codified at 33 U.S.C. § 1251 et seq.; the OPA definition of oil is codified at 33 U.S.C. § 2701 et seq.
- The *Oil Pollution Act of 1990* (OPA 90), codified at 33 U.S.C § 2701 *et seq.*, is a law that amended the CWA and addressed the wide range of problems associated with preventing, responding to, and paying for oil pollution incidents in navigable waters of the United States. Title VII of OPA 90 established ICCOPR.
- An *Oil Spill* is a non-permitted occurrence or series of occurrences having the same origin, involving one or more vessels, facilities, or any combination thereof, resulting in the discharge or substantial threat of discharge of oil into or upon navigable waters of the United States, adjoining shorelines, or the exclusive economic zone (e.g., oil spill in coastal waters from a tanker). This term also includes discharges of oil on land with the potential to reach any waters of the United States.
- *Oil Spill Response Organizations* (OSROs) are companies that specialize in cleaning up oil spills. They often serve as contractors or subcontractors for spill response efforts.
- An *On-Scene Coordinator* (OSC) is the federal official pre-designated by EPA or the USCG to coordinate and direct responses under Subpart D of the NCP. It also refers to a designated representative of a lead Federal agency to coordinate and direct removal actions under Subpart E of the NCP. General responsibilities of OSCs are found in 40 CFR 300.120. OSCs are sometimes referred to as Federal On-Scene Coordinators (FOSCs).
- **Preparedness** is an activity, program, or system developed prior to an oil spill to support and enhance the ability of personnel and organizations to prevent, respond to, and recover from an oil spill or other adverse event.
- **Prevention** is an on-going activity to minimize the likelihood of discharges of oil into the environment. Prevention may be a long-term approach to looking at the fundamentals of minimizing the potential of oil spills with the goal to identify, minimize, and mitigate risks.
- **Release** means any spilling, leaking, pumping, pouring, emptying, discharging, injecting, escaping, leaching, dumping, or disposing of oil into the environment.
- **Research** is the systematic study directed toward fuller scientific knowledge or understanding of the subject studied. (NSF, 2009)
- **Response** includes all activities involved in containing and cleaning up oil to: 1: maintain safety of human life; 2: stabilize a situation to preclude it from worsening, and; 3: minimize adverse environmental and socioeconomic impacts by coordinating all containment and removal activities to carry out a timely, effective response.
- **Restoration** is the process of restoring an affected area or resource to its pre-incident state. Restoration can take several months to many years and may require

technical and financial assistance from a variety of sources. Restoration efforts are primarily concerned with actions that involve rebuilding destroyed property, reemployment of effected stakeholders, rehabilitating, replacing, or acquiring the equivalent of injured natural resources and the services they provided prior to the damage being inflicted and the repair of other essential infrastructure.

Submerged and subsurface oil refers to oil that is not floating on the water surface.

- **Surface Washing Agent** is any product that removes oil from solid surfaces, such as beaches and rocks, through a detergency mechanism and does not involve dispersing or solubilizing the oil into the water column.
- **Technology** is the study, development, and application of devices, machines, and techniques for manufacturing and productive processes. Technology also includes tools, equipment, and methods or methodologies that apply scientific knowledge or tools. For purposes of this plan, technology represents the application of knowledge or widgets to the development and/or usage of equipment, systems and organizational capabilities for oil spill prevention, preparedness, response, and restoration.
- **Vessel** means every description of watercraft or other artificial contrivance used, or capable of being used, as a means of transportation on water.

EXECUTIVE SUMMARY

Title VII of the Oil Pollution Act of 1990 (OPA 90) established the Interagency Coordinating Committee on Oil Pollution Research (ICCOPR) to coordinate a comprehensive program of oil pollution research, technology development, and demonstration. Pursuant to Section 7001(b) of OPA 90, ICCOPR developed the Oil Pollution Research and Technology Plan (OPRTP) to implement the Federal research and development program.

ICCOPR published its first version of the OPRTP in 1992 and published a revised version in 1997. These two versions provided an initial baseline assessment and analysis of: agency roles and responsibilities; status of knowledge of oil pollution prevention, response, and mitigation technologies; priority research and development needs; and an estimate of resources and time needed to implement the program.

The purpose of the FY 2015-2021 version of the OPRTP, and subsequent revisions, is to provide current assessments of the oil pollution research needs and priorities. ICCOPR intends to update this OPRTP every six years to reflect advancements in oil pollution technology and changing research needs. This ongoing planning process will capitalize on the unique roles and responsibilities of member agencies to address oil pollution research and development needs and maintain awareness of research needs.

The OPRTP includes two parts. Part One, Oil Pollution Research, explains why oil pollution research is needed, the parties that are involved in the research, and presents ICCOPR's Oil Pollution Research Categorization Framework used for organizing the priority Research Needs. Part Two, Establishing Research Priorities, presents ICCOPR's priority Research Needs. It also explains the process that ICCOPR used to identify the research gaps and priorities, noteworthy oil spill events, and the current state of oil pollution knowledge. In future versions, Part One will remain relatively static; however, Part Two is expected to change significantly as research advances the state of knowledge and priority Research Needs are successfully addressed.

The <u>Introduction</u> and <u>Chapter 1</u>, <u>The Need for Oil Pollution Research</u>, describes the historical basis for oil pollution research and reviews trends in oil spills from different sources. ICCOPR member agencies share responsibilities to monitor changes in the oil spill system and find opportunities to improve technologies to meet changing needs. ICCOPR recognizes that activities in the: Arctic and Alaska; Inland Rivers and Laurentian Great Lakes; Gulf of Mexico, Atlantic, and Pacific Outer Continental Shelf (OCS) are all of high importance at this time.

<u>Chapter 2, Federal Oil Pollution Research</u>, describes the Federal entities involved in oil pollution research including the ICCOPR member agencies, other Federal research organizations and facilities. Similarly, <u>Chapter 3, Non-Federal Oil Pollution Research</u>

<u>Entities</u>, describes state, industry, tribal, independent organizations, academia, and international oil pollution research entities.

<u>Chapter 4, Structuring Oil Pollution Research</u>, presents ICCOPR's Oil Pollution Research Categorization Framework, which provides a common language and planning regime that would enable researchers and interested parties to identify and track research in each topic area. The Framework groups research into four broad Classes: Prevention, Preparedness, Response, and Injury Assessment and Restoration. ICCOPR further classified research within each Class into Standing Research Areas (SRAs), which represent the most common research themes encountered for spills.

<u>Chapter 5, Knowledge Transfer and Advancement</u>, describes ICCOPR's efforts to promote continuous improvement in the nation's ability to address oil pollution by monitoring the state ofknowledge and adjusting the program to meet changing needs. The OPRTP planning process emphasizes and strengthens the roles and responsibilities of the member agencies to assure that research advances the capabilities to reduce oil pollution.

<u>Chapter 6, Oil Pollution Research Needs Identification and Prioritization Process</u>, documents the process ICCOPR employed to establish the research priorities. ICCOPR established an R&T Working Group that identified more than 2,350 research gaps, consolidated them into 737 unique Research Needs, and evaluated them with the assistance of the results from a survey of 410 subject matter experts.

<u>Chapter 7, Assessment of Oil Spill Technologies and Noteworthy Oil Spills</u>, includes a summary of the different classes of oil and research on prevention, response, and mitigation technologies. This chapter also describes important oil spill events and lists the oil pollution research gaps that they illuminated. Spills associated with vessels, drilling operations, onshore pipelines, and facilities are included.

<u>Chapter 8, Current State of Oil Pollution Knowledge</u>, describes the sources and mechanisms that ICCOPR uses to obtain and share information on research needs and accomplishments.

<u>Chapter 9, Oil Spill Research and Technology Research Priorities</u>, presents ICCOPR's priority Research Needs. ICCOPR identified three top priorities for each SRA. For SRAs with many Research Needs (i.e., Dispersants), ICCOPR established subcategories of similar research. Three priority Research Needs were assigned to each subcategory. Below is a list of the SRAs and Subcategories for each Research Class.

PREVENTION (10000 Series)	
SRA	Subcategory (s)
Human Error Factors SRA	
Offshore Facilities and Systems SRA	Met-Ocean Effects; Surface Systems and Umbilicals
Onshore Facilities and Systems SRA	Tank/Piping Inspection, Operations, Design and Data; Emerging Issues
Waterways Management SRA	
<u>Vessel Design SRA</u>	
<u>Drilling SRA</u>	Deepwater Drilling/Technology; Reservoir Characterization
Rail and Truck Transportation SRA	
Pipeline Systems SRA	Threat/Damage Prevention; Leak Detection; Anomaly Detection/Characterization
Geohazards SRA	Monitoring; Identification & Characterization
Subsea Systems Automation and Reliability SRA	
PREPAREDNESS (20000 Series)	
SRA	Subcategory (s)
Pre-Spill Baseline Studies SRA	Habitats and Species Baselines; Oceanographic/Geologic Baselines; Environmental Baseline Planning
Response Management Systems SRA	
Renewable Energy Systems SRA	
RESPONSE (30000 Series)	
SRA	Subcategory (s)
Structural Damage Assessment and Salvage SRA	
At Source Control and Containment SRA	
Chemical and Physical Modeling and Behavior SRA	Arctic Behavior and Modeling; Oil Behavior Models; Transport Models; Oceanographic Models; Emerging Crude; Sinking Oil and Marine Oil Snow (MOS) Sedimentation and Flocculent Accumulation (MOSSFA)
Oil Spill Detection and Surveillance SRA	Remote Detection; Monitoring; Submerged Oil Detection
In- and On-water Containment and Recovery SRA	Control and Recovery Technology; Recovery Operations and Testing
Shore Containment and Recovery SRA	
Dispersants SRA	Cold Water and Ice Conditions; Behavior; Environmental Effects; Efficacy and Effectiveness; Fate; Subsurface
<u>In-situ</u> Burning SRA	Effectiveness and Impacts; Planning and Technology
Alternative Countermeasures SRA	
Oily and Oil Waste Disposal SRA	

Bioremediation SRA		
INJURY ASSESSMENT AND RESTORATION (40000 Series)		
SRA	Subcategory (s)	
Environmental Effects and Ecosystem Recovery SRA	Species Impacts; Toxicological and Sublethal Impacts; Sunken and Submerged Oil Impacts; Ecosystem and Habitat Impacts; Recovery; Risk Assessment and Impact Metrics	
Environmental Restoration Methods and Technologies SRA		
Human Safety and Health SRA	Safety; Human Exposure	
Sociological and Economic Effects SRA	Community and Economic Impacts; Human Impacts	

INTRODUCTION

Title VII of the Oil Pollution Act of 1990 (OPA 90) established the Interagency Coordinating Committee on Oil Pollution Research (ICCOPR) to "... coordinate a comprehensive program of oil pollution research, technology development, and demonstration among the federal agencies, in cooperation and coordination with industry, universities, research institutions, State governments, and other nations, as appropriate, and shall foster cost-effective research mechanisms, including the joint funding of research." Section 7001(c) of OPA 90 required ICCOPR to establish a federal oil pollution research and development (R&D) program. Pursuant to Section 7001(b) of OPA 90, ICCOPR developed the Oil Pollution Research and Technology Plan (OPRTP) to implement the federal research and development program.

Background

Federal oil pollution research efforts began to take shape in the late 1960s following the *Torrey Canyon* oil spill off the coast of England (Figure 1-1). At that time, the U.S. had neither the technical nor operational capacity to address a large oil spill in the marine environment. The federal government developed the first National Contingency Plan (FWPCA, 1968) to formalize the response and management to oil spills and began extensive oil pollution research over the next 20 years. Coordination of the federal research efforts was informal and on an ad hoc basis through conferences, workshops, and committees of researchers scheduling their projects at the National Oil and Hazardous Materials Simulated Environmental Test Tank (Ohmsett) facility. Nearly 30 years after the Torrey Canyon incident, the challenges posed by the response to the *Exxon Valdez* oil spill in 1989 continued to reveal the need for federal agencies to better coordinate their research. This need resulted in Title VII of OPA 90 establishing ICCOPR and creating the requirement for a comprehensive and coordinated research and technology plan.



Figure 1-1 Torrey Canyon oil spill in 1967 (Source: ITOPF, 2017)

ICCOPR submitted the original OPRTP to Congress in April 1992. As directed by OPA 90, ICCOPR provided the OPRTP to the National Research Council's Committee on Oil Spill Research and Development for review. Using input from the Councils Marine Board, ICCOPR started a revision of the plan to include topics related to spill prevention, human factors, and the field testing/demonstration of developed response technologies, ICCOPR released revised versions in 1997 and 2015.

As set forth in the 2015 plan, this 2022 updated plan will cover a six-year planning cycle (2022-2027). This ongoing planning process will capitalize on the unique roles and responsibilities of member agencies to address oil pollution research and development needs.

The OPRTP includes two parts. Part One, Oil Pollution Research, explains why oil pollution research is needed, the parties that are involved in the research, and presents ICCOPR's Oil Pollution Research Categorization Framework used for organizing the priority Research Needs. Part Two, Establishing Research Priorities, presents ICCOPR's priority Research Needs. It also explains the process that ICCOPR used to identify the research gaps and priorities, noteworthy oil spill events, and the current state of oil pollution knowledge. In future versions, Part One will remain relatively static; however, Part Two is expected to change significantly as research advances the state of knowledge and priority Research Needs are successfully addressed.

Purpose of the Plan

The 1992 version of the OPRTP provided Congress with an implementation plan for the new research and development program established by OPA 90. The 1992 Plan, and the 1997 revisions, provided an initial baseline assessment and analysis of: agency roles and responsibilities; status of knowledge of oil pollution prevention, response, and mitigation technologies; priority research and development needs; and an estimate of resources and time needed to implement the program. The purpose of the fiscal year (FY) 2015-2021 version was to provide an updated assessment of the oil pollution research needs and priorities to establish a new baseline for the new series of OPRTPs. The FY 2022-2027 version updates the FY 2015-2021 OPRTP to provide a current assessment of the oil pollution research needs and priorities. As stated in the Elijah E. Cummings Coast Guard Authorization Act of 2020, the requirements of this OPRTP are to:

- 1. Identify "current research programs conducted by Federal agencies, States, Indian tribes, 4-year institutions of higher education, and corporate entities;"
- 2. Assess "the current status of knowledge on oil pollution prevention, response, and mitigation technologies and effects of oil pollution on the environment;"
- 3. Identify "significant oil pollution research gaps, including an assessment of major technological deficiencies in responses to past oil discharges;"

- 4. Establish "national research priorities and goals for oil pollution technology development related to prevention, response, mitigation, and environmental effects;"
- 5. Assess "the research on the applicability and effectiveness of the prevention, response, and mitigation technologies to each class of oil;"
- 6. Estimate "the resources needed to conduct the oil pollution research and development program established pursuant to subsection (e), and timetables for completing research tasks;"
- 7. Summarize "research on response equipment in varying environmental conditions, such as in currents, ice cover, and ice floes;" and
- 8. Include "other information or recommendations as the Interagency Committee determines to be appropriate."

Scope and Use of the Plan

This OPRTP provides a basis for coordinating research to address oil pollution issues in the United States (U.S.). It is primarily directed at federal agencies with responsibilities for conducting or funding oil pollution research but can serve as a research planning guide for industry, academia, state governments, research institutions, and other nations.

Research, in the context of the OPRTP, includes both basic and applied developmental studies that are considered as peer-reviewed and published, as well as studies reported in the "grey literature," which is publicly available scientific literature that has not been peer-reviewed. The following National Science Foundation definitions apply with respect to the OPRTP:

Basic research is any systematic study directed toward fuller knowledge or understanding of the fundamental aspects of phenomena and of observable facts without specific applications towards processes or products in mind.

Applied research is any systematic study to gain knowledge or understanding necessary to determine the means by which a recognized and specific need may be met. ICCOPR interprets this to mean studies to advance knowledge about oil spill prevention, preparedness, response, mitigation, and restoration/recovery.

Development is any systematic application of knowledge or understanding, directed toward the production of useful materials, devices, and systems or methods, including design, development, and improvement of prototypes and new processes to meet specific requirements.

Technology is defined as making, usage, and knowledge of tools, machines, techniques, crafts, systems, or methods of organization in order to solve a problem or perform a specific function. ICCOPR believes this definition represents the application of knowledge

as well as the development and usage of the equipment, systems and organizational capabilities concerning oil spill prevention, preparedness, response, mitigation, and restoration/recovery.

At the federal level, this OPRTP provides information that can be used as a basis to conduct interagency coordination and track progress toward addressing the nation's research needs. It can also help federal agencies identify high-priority research emphasis areas and promote needed research based on priorities.

Additionally, ICCOPR recognizes that there are many valuable oil pollution research programs conducted by non-federal organizations and the private sector. It is ICCOPR's hope that these entities will consider the research needs outlined in this plan to help address the nation's oil pollution research priorities.

PART ONE – OIL POLLUTION RESEARCH

1. The Need for Oil Pollution Research

Oil is a dominant source of energy in the U.S., supplying the nation with approximately 37% of its energy needs (EIA, 2020a). Oil provides fuel for the transportation, industrial, and residential sectors and serves as a primary feedstock for making plastics. Oil is expected to remain a major source of energy in the U.S. for at least the next decade (EIA, 2021). With historical, current, and projected use and constant movement of oil, it is inevitable that spills will occur.

Spills of oil in the U.S. accompanied the inception of early commercial efforts for petroleum drilling in the early 19th century in the U.S. and continue to this day. The first oil discovery was on land at Oil Creek, PA in 1859 by George Bissel and Edwin Drake (Figure 1-2) (Pees, 2004). This success quickly led to additional commercial investments in oil drilling refining and marketing in the western Appalachian Mountains, where oil seeps were common. Commercial drilling projects rapidly spread to include areas in Southern California, Kansas, Oklahoma, Arkansas, Louisiana, and Texas by the late 1890s.




Figure 1-2 The start of the commercial oil industry in the U.S. – Oil Creek, PA, 1859 (Source: Drake Wells Museum)

In 1910, the largest onshore blowout in the U.S. and the world occurred at the Lakeview No. 1 well in the San Joaquin Valley, CA (Figure 1-3). The initial flow estimates ranged from 125,000 barrels per day (bpd) at the start to 90,000 bpd after one month. The well remained uncontrolled for 544 days with an estimated 9.4 million barrels (bbl) of crude released into the environment (one bbl = 42 U.S. gallons).



Figure 1-3 The Lakeview Gusher, CA; the U.S.'s single largest well blowout, 1910 (Source: San Joaquin Valley Geology)

Oil spills continued to occur, but it was not until the late 1960s that the national attention focused on the need to address the problems associated with them. In 1967, reaction in the U.S. to the *Torrey Canyon* oil spill off the coast of England resulted in the creation of the National Multiagency Oil and Hazardous Materials Contingency Plan in 1968 (FWPCA, 1968).

That Plan was superseded in 1970 when the Council on Environmental Quality (CEQ) published the National Oil and Hazardous Materials Pollution Contingency Plan in the Federal Register at 35 FR 8508 (CEQ, 1970).

In 1969, a well blowout and undersea faults spilled an estimated 42 million gallons of oil into the Santa Barbara Channel, one of the largest environmental disasters in the U.S. (NOAA, 2014). This spill further increased awareness of oil pollution problems and contributed to creation of the U.S. Environmental Protection Agency (USEPA), passage of the National Environmental Policy Act (NEPA), and establishment of the National Marine Sanctuaries System. It also prompted several federal agencies to begin oil pollution research programs.

Oil pollution research must continually evolve to keep pace with new oil spill risks and the environments where they occur. The process by which oil is produced, processed, and delivered to consumers is ever evolving. As technological advances make oil ventures more profitable, the oil industry seeks new areas for oil exploration and production. In turn, the transportation methods used to deliver that oil shift, affecting the location and magnitude of future oil spills. The technological advances that allow deep water oil exploration and production also pose new hazards and risks as evidenced by the British Petroleum (BP) *Deepwater Horizon* oil spill in 2010. This incident, and others such as the

Exxon Valdez oil spill, posed response challenges and revealed the need for additional oil pollution research.

There will be a need for oil pollution research as long as there is a demand for oil-based products. Human errors, mechanical failures, natural events, and accidents all have the potential to cause spills. This chapter examines the oil production system and patterns of oil spills that affect the oil pollution research needs addressed in this OPRTP.

1.1 U.S. Oil Production

The U.S. Energy Information Administration (EIA) reviewed the production, import, and consumption of petroleum and other liquids for the last 70 years from 1949 to 2019 (Figure 1-4). Beginning in 1970, the U.S experienced a steadily growing consumption rate that outstripped the U.S. petroleum production capabilities, resulting in an increase in net imports of petroleum products to address this shortfall (EIA, 2020b). In 1975, the Energy Policy and Conservation Act banned almost all exports of domestic U.S. crude oil. This was not considered a significant policy issue because U.S. crude oil production continued to decline. However, in almost every year since 2008, the annual oil production in the U.S. has increased, with the highest production levels occurring in 2019 (EIA, 2020b). Due to the increase in U.S. oil production, Congress repealed the Energy Policy and Conservation Act in 2015, allowing the free export of U.S. crude oil worldwide.

There was a large decrease in U.S. energy consumption in 2020 from an economic downturn that was in large part due to the COVID-19 pandemic. Energy demand for four U.S. end-use sectors (residential, commercial, transportation, and industrial) decreased to 90% of its 2019 level (EIA, 2021). The COVID-19-related energy demand decline was about 70% larger compared to the U.S. financial crisis in 2008 (EIA, 2021). Initially, oil production remained constant as demand decreased, leading to a surplus of oil at storage facilities. Consequently, crude oil prices dwindled along with other petroleum product prices, specifically gasoline. According to the U.S. Bureau of Labor Statistics, the producer prices for crude petroleum fell 71% from January to April 2020 (Camp, 2020). According to the EIA Annual Energy Outlook 2021, a return to 2019 (pre-pandemic) U.S. energy consumption remains highly uncertain (EIA, 2021).

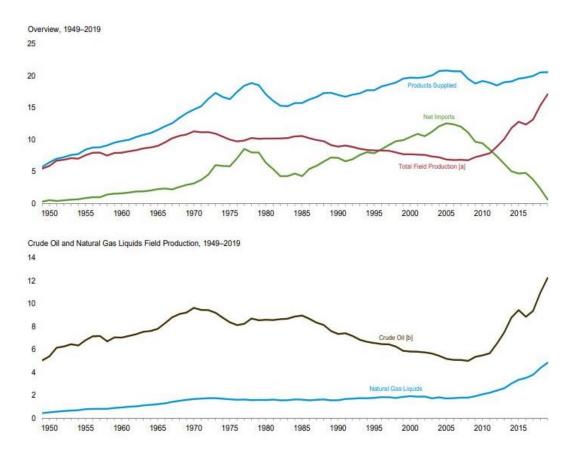


Figure 1- 1 Petroleum and other Liquid Estimated Consumption, Production and Net Imports (in million bpd) for 1949 - 2019 in the U.S. (Source: EIA, 2020b)

Of particular importance to the domestic production of oil was the discovery of the Bakken shale play in North Dakota and Montana (Figure 1-5). Shale plays are areas that have similar geological characteristics (e.g., basins, geologic depressions) that contain significant accumulations of oil or natural gas resources. Since 2000, Bakken production has steadily increased due to the application of hydraulic fracturing and horizontal drilling technologies. The Barnett Shale in Texas has been producing natural gas for more than two decades. Information gained from developing the Barnett Shale provided the initial technology template for developing other shale plays in the United States. Another important shale gas play is the Marcellus Shale in the eastern United States. While the Barnett and Marcellus formations are well-known shale gas plays in the U.S., more than 30 states overlie shale formations (Figure 1-5). The Marcellus natural gas play, which encompasses 104,000 square miles and stretches across Pennsylvania, West Virginia, and into southeast Ohio and upstate New York, is the largest source of natural gas in the United States.

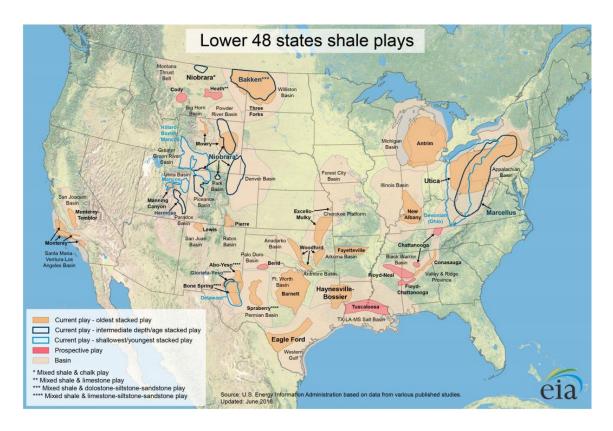


Figure 1-2 U.S. domestic shale gas plays (Source: EIA, 2016)

The U.S. uses tank vessel (ship and barge), pipeline (offshore and onshore), tank railcar (unit trains), and tanker trucks to transport oil from wells to refineries, and refined products to consumers (Figure 1-6). The U.S. has over 200,000 miles of pipelines in place to transport crude oil, refined products, and natural gas liquids (Allison & Mandeler, 2018). From 2014 to 2017, the U.S. saw a 64% decrease in the amount of crude oil that was transported by rail (Allison & Mandeler, 2018). This decline was due to the construction of new oil pipelines and fewer oil shipments from the Midwest to the other parts of the country where the refinery capacity exists. The most versatile form of transportation is trucks, since they do not rely on pipelines, railways, or navigable waterways. However, trucks are not as energy efficient as other transportation methods and therefore are typically only used for short-distance travel. Tank vessels are used to transport oil through bodies of water. Barge usage increased during the development of the Bakken Shale as oil could be shipped south from the Midwest by river to refineries along the Gulf Coast. Inland water transportation, such as barges, use about 75% less energy than trucks and 25% less energy than rail, but rely on navigable rivers that are close to the source and destination (Allison & Mandeler, 2018). Tankers are typically used for seaborne oil trade over long distances.

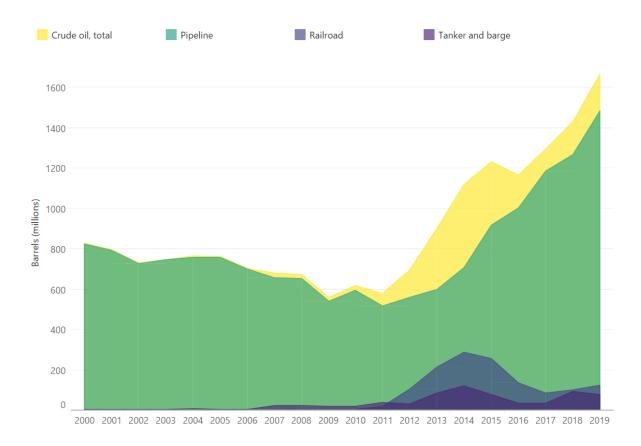


Figure 1- 3 Shipments of U.S. crude oil moved by pipeline, tanker and barge, and rail (millions bbls) (2000 – 2019) (Source: Bureau of Transportation Statistics, 2020)

1.2 History of Oil Spills in the U.S.

Oil spills can occur at any location where it is extracted, refined, transported, or used (Bureau of Transportation Statistics, 2018). The U.S. has experienced or been impacted by many marine oil spills (Figure 1-7):

- 1. *Deepwater Horizon* oil spill (April 20, 2010): an explosion occurred at the *Deepwater Horizon* drilling platform in the Gulf of Mexico causing 11 fatalities and more than an estimated 100 million gallons of oil to be released.
- 2. Exxon Valdez oil spill (March 24, 1989): the Exxon Valdez tanker ran aground in the Prince William Sound, AK causing a release of approximately 11 million gallons (0.26 million bbl) of oil.

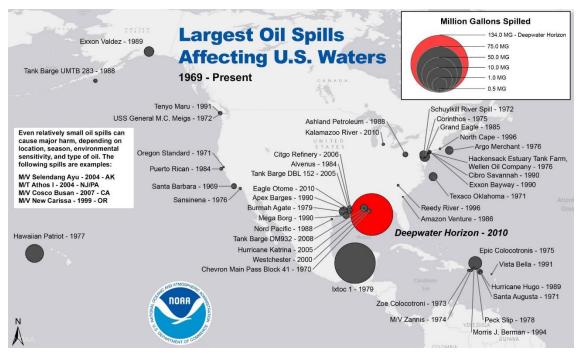


Figure 1-4 Largest oil spills affecting U.S. waters (1969-2017) (Source: NOAA, 2017)

Annual oil spill volumes from all sources, particularly tankers and barges, have declined greatly since the 1990s in comparison to previous decades (Figure 1-8). OPA 90, which was enacted after the 1989 *Exxon Valdez* oil spill, resulted in comprehensive changes to U.S. oil pollution by increasing spill liability and expanding federal response authority. These changes are likely partially responsible for this historical decline. The 2010 *Deepwater Horizon (Macondo)* oil spill is not included on Figure 1-7 because the spill volume is too large to be included on the same scale in the analysis for annual spill volumes over time. Figure 1-8 shows a spike in the year 2005 that is attributed to Hurricane Katrina in Louisiana and Mississippi, which caused an estimate 8 million gallons of oil to be spilled.

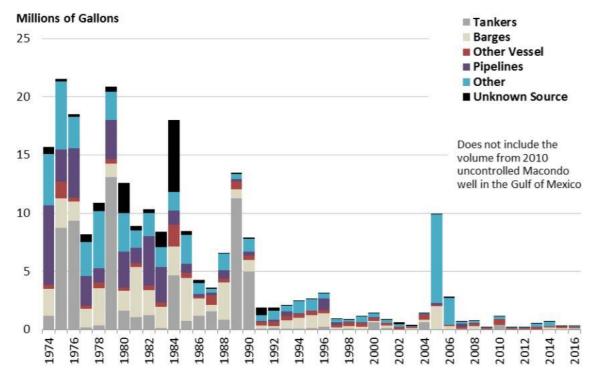


Figure 1-5 Volume of oil spills by source in the USCG's jurisdiction (1974-2016) USCG states that its Oil Spill Compendium includes spills that have been "investigated" by USCG. Incidents that fall within the jurisdiction of other agencies, or that are not required to be reported under existing Coast Guard regulations, may be included in the compendium. For example, starting in 2007, USCG data did not include spill data from onshore pipelines. The spill volume from the 2010 uncontrolled Macondo well is not included in the above figure: the magnitude of its spill volume (estimated at more than 100 million gallons) makes it difficult to compare to annual spill volumes. The figure does include an estimate of oil released (approximately 400,000 gallons) from the Deepwater Horizon mobile offshore drilling unit (Source: Ramseur, 2017).

In recent years, pipelines and rail transportation have gained attention due to the increase in domestic oil production. Specifically, between 2009 and 2014, the spills from rail transportation increased in response to the increased demand of oil transportation by railroads. As crude oil transportation by rail decreased in 2015 and 2016, so did the number of rail-related oil spills. Figure 1-9 illustrates the number of oil spill incidents and the spill volume for both rail and pipeline spills from 2002 to 2016.

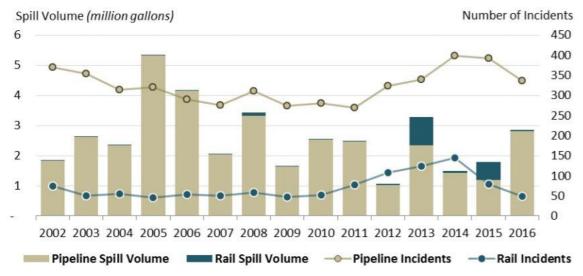


Figure 1-6 Oil spills from pipeline and rail transportation (2002-2016) (Source: Ramseur, 2017)

1.3 Analysis of the Oil Spill System

In their congressionally mandated review of the 1992 OPRTP, the National Research Council Marine Board recommended "...an analysis of the marine oil spill system, which consists of a variety of subsystems beginning with drilling for oil and ending at delivery of the product to the consumer." As shown on Figure 1-10, the oil spill system described by the Council consists of all components and nodes of the oil supply chain including all aspects of the oil handling and transport processes, succeeding environments affected as a spill spreads, and intervention techniques for preventing or minimizing environmental damage (Marine Board, 1993; 1994). The Council advocated that such an approach would identify critical nodes of potential failure within the system where ICCOPR could focus its research planning efforts.

ICCOPR agreed with the Council on the value of a systems analysis approach in research planning, but full implementation has been beyond the funding capabilities of the ICCOPR membership. In 2007, the United States Coast Guard (USCG) Research & Development Center (RDC) completed an analysis of the response system and used the results to identify and evaluate research opportunities as part of strategic planning to improve spill response (VanHaverbeke, 2012). ICCOPR member agencies also have expertise on specific components of the oil spill system. This base of knowledge on the system components provides a general framework from which ICCOPR plans its research coordination, and measures of effectiveness. The oil spill research categorization scheme, discussed in Chapter 4, reflects how ICCOPR used its understanding of the oil supply chain and oil spill response system to focus research planning as envisioned by the Council.

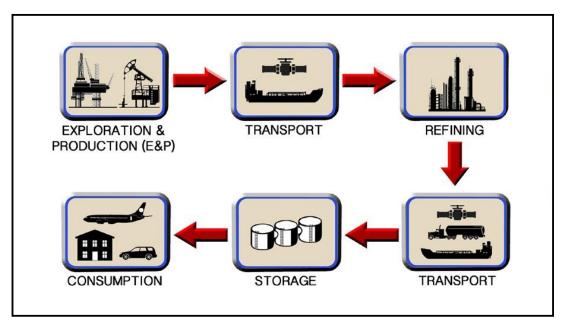


Figure 1-10 Oil Supply Chain (Source: VanHaverbeke, 2012)

For planning R&D activities, the supply chain for petroleum oils consists of five subsystems (Figure 1-10):

- Subsystem 1 Exploration and Production Facilities: This is the origination point of crude oil and includes onshore and offshore exploration and production facilities.
- Subsystem 2 Transportation: This is the transportation of foreign and domestic oil products (generally crude oil) to refineries in the U.S. either by tank vessel (ship and barge), pipeline (offshore and onshore), tank railcar (unit trains), or tanker trucks.
- Subsystem 3 Refining: Refining of crude oil into petroleum products includes the storage of crude oil, refining operations, storage of refined products, and the loading of refined products on tank vessels (ship and barge), tank railcars, and tanker trucks. In addition, refining would also encompass those activities that produce biofuels or vegetable oils. The latter products present many common and novel challenges compared to their traditional petroleum counterparts.
- Subsystem 4 Transport/Storage/Distribution: This subsystem involves the transportation of refined products to a bulk distribution storage facility by various modes of transportation, (e.g., product pipeline, tank vessel (ship and barge), tanker truck, tank railcars). At this point, imported refined products would enter the U.S. system, and exported refined products would leave. Tanker trucks may also deliver directly from a refinery storage to the end user (e.g., residences, retail gas stations).
- Subsystem 5 Consumption/Consumer/Retail/Industrial: This subsystem includes the retail gas station and the residential home heating oil segments of the system as well as industrial users (e.g., electric generation facilities).

Historical data are available to support claims that improved safety and operating procedures implemented have generally reduced the risk of a spill at any point along the system. However, because accidents cannot be eliminated, efforts to improve pollution prevention and response must be sustained.

1.4 Potential High-Risk Spill Sources

In the following sections, potential high-risk spill sources (i.e., exploration and production, onshore and offshore pipelines, railroads, refining and storage, vessels, renewable energy systems) are examined to highlight existing weaknesses and concerns, and the efforts being made to address them.

1.4.1 Exploration and Production Facilities

The spill record for domestic drilling and production prior to 2010 suggested that technology and procedures for preventing oil spills were being employed effectively. However, that trend was interrupted in 2010 when the *Deepwater Horizon* drilling rig experienced an uncontrollable well blowout resulting in a major oil spill. Even with modern equipment and safety measures, spills are a part of the oil and gas industry. The *Deepwater Horizon* blowout occurred when human errors circumvented the modern technological safeguards designed to prevent such an accident (National Commission, 2011).

Key factors that drive long-term demand for energy are a growing economy and population; increasing use of renewables, natural gas, electricity; and changing technology, behavior, and policy that affects energy efficiency in vehicles, end-use equipment, and lighting (EIA, 2021). The price of oil is the primary driver of projected drilling activity and U.S. oil production rates. Even though the COVID-19 pandemic created uncertainty about these factors, the U.S. continues to be an integral part of the global oil and natural gas market and is a significant source of the global supply (EIA, 2021). However, global attention is increasingly focused on the need for clean energy in order to mitigate the risks of climate change. Non-hydroelectric renewable energy is the fastest growing energy source (EIA, 2021). This is in part due to policies that have created incentives for renewable energy and the technology continues to become more affordable. This trend will likely increase in the future, leaving uncertainty about the long-term growth of the oil industry.

Renewable energy facilities use OPA regulated products, which behave differently than traditional crudes when released into the environment posing new challenges for responders. Research is needed to better understand the nature of the fluids used in renewable energy facilities and to prepare for future releases. To addresses current knowledge gaps about these fluids and renewable energy facilities, ICCOPR included renewable energy system research.

1.4.2 Onshore and Offshore Pipelines

In 2019, the U.S. had 224,045 oil pipelines and over 1.6 million gas pipelines (Bureau of Transportation Statistics, 2019). These pipelines are an integral part of the U.S. energy supply chain and provide vital support to other critical infrastructure such as power plants, airports, and military bases. Canadian oil exports to the U.S. have been increasing, primarily due to growing extraction from the oil sands in Western Canada (Figure 1-11). In 2019, 96% of Canada's crude oil export was to the United States (Figure 1-11) (EIA, 2019).

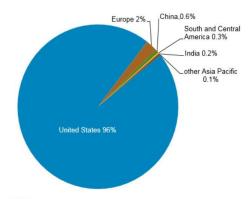


Figure 1- 11 Canada crude oil export by destination (2018) (Source: EIA, 2019)

Oil sands are a mixture of clay, sand, water, and heavy black viscous oil known as bitumen. After extraction, the bitumen is converted into an oil sands product (OSP) suitable for pipeline transport. Canada's OSPs are exported as either light, upgraded synthetic crude ("syncrude") or heavy crude oil that is a blend of bitumen diluted ("dilbit") with lighter hydrocarbons to ease transport. Figure 1-12 is a map of the active and proposed Canadian and U.S. oil pipelines carrying tar sands oil. In 2019, a presidential permit was issued to construct, connect, operate, and maintain pipeline facilities at the international boarder of the U.S. and Canada (i.e., the Keystone XL Pipeline). The Keystone XL Pipeline, as indicated on Figure 1-12, was proposed in 2008 to transport tar sands oil from Alberta, Canada to U.S. refineries through a more direct line than what is currently in place, therefore increasing the rate of oil that is transported to the U.S. In early 2021, further development was halted when the presidential permit was revoked for the Keystone XL Pipeline (Exec. Order 13990, 2021). In June 2021, the developer of the pipeline officially terminated the project.

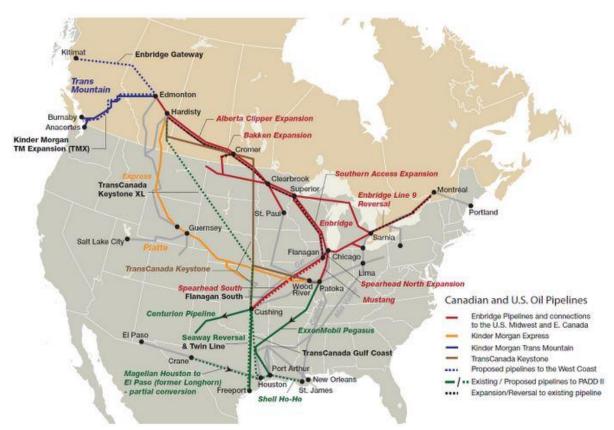


Figure 1-7 Active and proposed Canadian and U.S. tar sands oil pipelines and refineries (Source: CAPP)

The expansion of petroleum pipelines from Canada has generated considerable controversy in the U.S. One specific area of concern was the potential new risks of the OSPs to pipeline integrity. A Council panel (TRB, 2013) concluded, however, that diluted bitumen does not have any unique properties that make it more likely to cause internal failure of pipelines than other types of crude oil. Additional research is needed to understand the fate and transport of unconventional oils, relative to that of traditional crude oils and refined products.

Natural disasters, particularly hurricanes, are one of the biggest threats to offshore pipeline integrity (ABSG Consulting, 2018). In 2017, there were over 9,000 miles of active oil pipelines in the Gulf of Mexico Outer Continental Shelf (OCS) (ABSG Consulting, 2018). Since 1972, there have been over 70 spills (>50 bbls) from these pipelines (ABSG Consulting, 2018). Oil infrastructure, most of which is now over 40 years old and need updates and repairs, are especially vulnerable to the high winds, rough seas, and flooding caused by hurricanes (Whaling, 2018). Examples of weather damage to offshore pipelines due to storms are:

 In 2005, Hurricane Katrina and Rita, struck the Gulf of Mexico back-to-back destroying 115 oil platforms, damaged 558 pipelines, and spilled nearly 11 million gallons of crude oil into the Gulf (Whaling, 2018). • In 2012, Hurricane Isaac made landfall in Louisiana twice, which resulted in the release of 340,000 gallons of oil and hazardous chemicals and 192 tons of toxic gases from various energy facilities (Whaling, 2018).

Since the turn of the century, most pipeline spills have resulted from hurricanes while operational related oil spills have been gradually decreasing. The government and industry have taken numerous steps to improve pipeline safety, such as improved corrosion resistance, integrity testing, and requirements to identify pipelines before excavation; yet the offshore industry is still learning from previous incidents, making this factor an issue that will continue for the foreseeable future. Equipment failures are typically more likely to cause small to medium size oil spills, but can be a contributing factor in larger spills, as evidenced by the 2010 *Deepwater Horizon* oil spill in which a well blowout was cited as one factor in the duration of the incident. Due to the increase in natural disasters, coupled with the expansion of U.S. domestic production of oil and aging pipeline infrastructure, this will remain an area of great importance for the decades to come.

1.4.3 Railroads

Prior to the turn of the century, crude oil was transported mostly via pipeline and oceangoing tankers. Due to advancements in horizontal drilling and hydraulic fracturing, there was an increase in U.S. domestic oil production largely due to the oil produced from the Bakken formation. By 2010, oil production in the Bakken formation outpaced the growth of the pipeline capacity; this gap was filled by railroads. Due to the geographic location and lack of crude oil transportation infrastructure at the time, oil was transported from petroleum reserves to refineries by rail. The production from the Bakken field and the Canadian OSP areas resulted in a significant change in the number of trains and tank cars carrying petroleum. As shown in Figure 1-13, total crude oil transported by rail has declined since the peak in 2014. Several factors contribute to this decline, including the narrowing price difference between domestic and imported crude oil, the development of new crude oil pipelines, and declining domestic production in the Midwest and Gulf Coast onshore regions. In 2015, oil prices dropped significantly, and east coast refineries were able to buy oil cheaper from other sources than to transport Bakken oil by rail. Additionally, in 2017 the Dakota Access Pipeline began operating from the Bakken formation, thus further reducing the demand for rail transportation.

Total Crude Oil by Rail



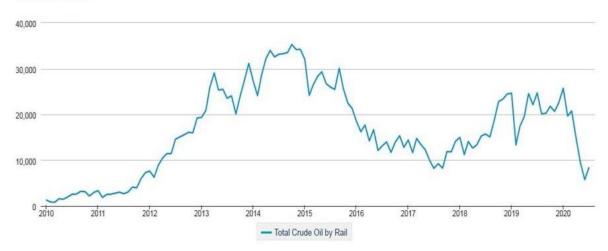


Figure 1-8 Total crude oil transported by rail (thousand bbls) (Source: EIA, 2020c)

In July 2013, as a freight train carrying Bakken oil derailed into the town of Lac-Mégantic, a region of Quebec, Canada, resulting in an explosion and subsequent fires. This catastrophic event sparked emergency meetings of the U.S. Railroad Safety Advisory Committee to discuss this accident and future prevention methods (Lac-Mégantic Railroad, 2013). Subsequently, in May 2015, the U.S. Department of Transportation (USDOT) issued a comprehensive final rule on tank car standards and operations for moving large volumes of flammable liquids by rail- particularly crude oil, denatured alcohol, and ethanol/gasoline mixtures - due to the concern with the quantity of Bakken crude being transported by rail and the increase in accidents. New policies, such as this, in addition to better operating practices and a decrease in oil transported via railroad has led to overall decline in railroad incidents from 747 in 2010 to 421 in 2019 (PHMSA, 2020). However, transporting oil by rail still presents dangerous risks, even with these precautions. On June 22, 2018, a freight train carrying crude oil derailed and resulted in the release of 160,000 gallons of oil discharged in Doon, lowa (NTSB, 2018a).

1.4.4 Refining and Storage Operations

Potentially damaging discharges of crude oil or petroleum products in a refinery or at a bulk storage terminal can and do occur at every point in this system (offloading, storage, loading). The factors that can influence the occurrence of these accidental discharges include: the design, construction, maintenance, operational activities, and human factors (e.g., extent of training).

Most of the crude oil produced in the U.S. is refined within the country to make petroleum products. As of 2020, the U.S. had 135 petroleum refineries in operation. This represents a decrease in the number of domestic refineries since 1982 when the U.S. had 301 refineries. Despite this decrease, the U.S. combined daily throughputs have slowly increased due to the expansion of existing oil refineries to approximately 19 million

bbl/day (EIA, 2020d). Increased throughput has occurred despite decreased numbers of refineries, because remaining refineries operate at increased capacities/efficiencies to compensate for the lack of production at decommissioned older facilities.

Thousands of above ground crude oil and refined product storage tanks are in service at refineries and other oil/product handling/storage facilities. Buried pipelines within refinery boundaries represent another source of leaks. Aging domestic refinery infrastructure increases the risk of spillage and better systems are needed to detect potential problems. The refinery process line is another possible source of leakage. In recent years, hurricanes have caused significant damage and oil spills at refineries and bulk storage terminals such as Hurricane Katrina in 2005 (Table 1-1). In 2017, Hurricane Harvey made landfall on the gulf coast of Texas. The storm damaged 22% of all oil refineries in the Houston, TX area, leaking 2 million pounds of toxic air pollutants in to neighboring communities (Whaling, 2018). Dozens of facilities burned off excess natural gas products because downstream production was halted, and storage was at capacity (Whaling, 2018). This was a similar protocol used by refineries in 2008 when Hurricane lke hit the Gulf of Mexico and caused refineries to burn off hundreds of pounds of toxic chemicals as part of emergency protocol.

Table 1-1 Spill Events that Occurred in the Path of Hurricane Katrina (2005) (Source: Pine, 2006)

Spill Events that Occurred in the Path of Hurricane Katrina (2005)				
Spill Location	Quantity (bbls)			
Bass Enterprises (Cox Bay)	90,000			
Shell (Pilot Town)	25,000			
Chevron (Empire)	23,600			
Murphy Oil (Meraux and Chalmette)	19,500			
Bass Enterprises (Pointe à la Hache)	10,980			
Chevron (Port Fourchon)	1,260			
Venice Energy Services (Venice)	595			
Shell Pipeline Oil (Nairn)	320			
Sundown Energy (West Potash)	310			

1.4.5 Maritime and Riverine Transport – Tank Vessels (Ships & Barge) and Non-Tank Vessels

A combination of federal, state, and international authorities is responsible for regulating tank and non-tank vessels in the U.S. These authorities are collectively responsible for creating and implementing legislation to prevent oil spills and handling the decisions and procedures that follow in the aftermath. There has been a reduction of operational and accidental oil spills in the U.S. that can largely be attributed to the domestic and international regulations that have improved shipping safety and increased limits of liability. These regulations required the phase-out of single hull tank vessels (ships and barges), and development of new tank vessels designs for double hulls to reduce accidental discharges in the event of grounding, collision, and allision. Operational preventative measures including mandatory tug escorts for tank ships transiting through environmentally sensitive areas in ports may also have contributed to the downward spillage trend by ensuring immediate assistance to a vessel experiencing a loss of propulsion or steerage.

There were over 1,000 U.S. oil spills from vessels that affected navigable U.S. waterways, releasing over 73,000 gallons of oil total (Table 1-2). This is a significant decrease from 2019, in which about 1,500 vessel spills released over 471,000 gallons of oil (Table 1-2). Typical causes of vessel spills include human error (e.g., inattention, procedural error, lack of situational awareness) and material failure or a combination of both.

Table 1-2 Oil spills impacting navigable U.S	. waterways from 2018 – 2020 (Source: U	JSDHS, 2020)
--	---	--------------

Vessel Type	2018 Incident	2018 Gallons Spilled	2019 Incident	2019 Gallons Spilled	2020 Incident	2020 Gallons Spilled
Tankship	18	1,520	24	47,710	16	636
Tank Barge	58	41,360	62	131,400	49	17,592
Other	1,901	299,574	1,414	291,929	1,219	54,782
Totals	1,977	342,454	1,572	471,039	1,284	73,010

^{*}Note: 'Other' vessel sources include commercial vessels, fishing vessels, freight barges/ships, oil recovery vessels, passenger vessels, recreational boats, etc.

1.4.6 Oil Tankers

Stricter regulations and improved operations of oil tankers have reduced the number of large (> 5,000 bbls) and medium (50 - 5,000 bbls) oil spills from tankers globally, and in the U.S., despite an increase in marine transportation of oil. Figure 1-14 depicts the inverse relationship between an increase in oil tanker movement and a decreasing trend in tanker oil spills.

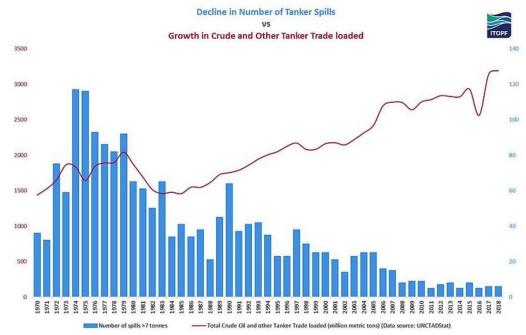


Figure 1- 9 Decline in the number of tanker spills vs the growth in crude, petroleum, and gas loaded (Source: ITOPF, 2019)

Following the grounding of the single-hull tank vessel *Exxon Valdez*, OPA 90 mandated that all newly built tank vessels have double hulls and that single-hull tank vessels be phased out and replaced by double-hulled vessels by January 1, 2015, for operations in U.S. waters. Similarly, requirements stemming from the International Convention for the Prevention of Pollution from Ships (MARPOL) have increased the safety of tanker transport. These changes have greatly reduced the number and volume of tanker spills.

The International Tanker Owners Pollution Federation Limited (ITOPF), which tracks oil spills from tankers, reports that 19 of the 20 largest spills from tankers occurred before 1970 (ITOPF, 2015). Figure 1-15 shows the downward trend in oil spills from tankers from 1970 to 2019. A similar trend is shown in Figure 1-16 indicating a decrease in the quantity of oil lost from tanker spills since the 1970s. It should be noted that a small amount of large oil spills comprises a large percentage of the total oil spilled.

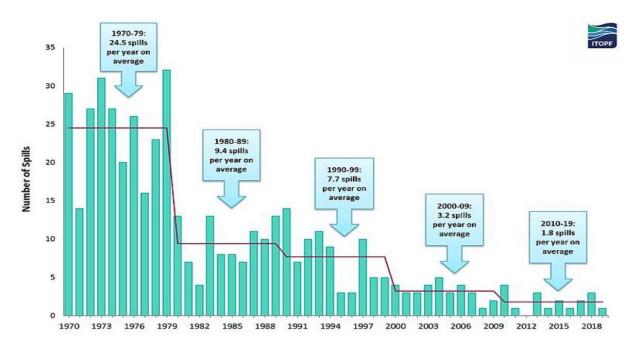


Figure 1- 10 Number of spills (>700 tonnes) from 1970 to 2019 (Source: ITOPF, 2019)

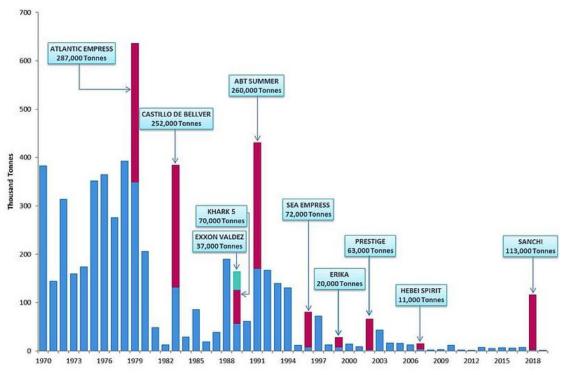


Figure 1- 11 Quantities of oil spilt 7 tonnes and over (rounded to nearest thousand) from 1970 to 2019 (Source: ITOPF, 2019)

Between 1970 and 2019, most tanker oil spills were caused by allisions/collisions and groundings. While the overall number of spills has decreased in that time period, the proportion of those spills caused by allisions/collisions has increased and those caused by groundings have decreased (ITOPF, 2019). While spills are decreasing, it is important to note that large tanker spills continue to occur and there is a need for continual research into vessel design and spill prevention measures.

1.4.7 Renewable Energy Systems

Energy consumption in the U.S. is trending toward greater use of renewable energy systems and there is a national push to develop wind and wave energy systems. As such, renewable energy systems will play a greater role over the six-year planning cycle. Prior to the mid-1800's, the U.S. used wood for almost all of its energy needs. From that point until the present, fossil fuels (coal, petroleum, and natural gas) have been the primary sources of energy in the U.S. (Figure 1-17). In recent decades, innovations and advanced technologies have resulted in the rise of using renewable energy and biofuels. Renewable energy is derived from natural sources or processes that are constantly replenished. For this reason, renewable energy is virtually inexhaustible. It includes biomass/biofuels (wood, wood waste, municipal solid waste, landfill gas, ethanol, biodiesel), hydropower, geothermal, wind, waves (hydrokinetic), and solar energy. As of 2019, renewable energy accounted for 11% of the U.S. primary energy consumption (Figure 1-18), surpassing coal energy consumption for the first time since 1885 (EIA, 2020a). EIA projects that the share of renewables in the U.S. electricity generation will increase from 21% in 2020 to 42% in 2050, with wind and solar generation largely responsible for the growth.

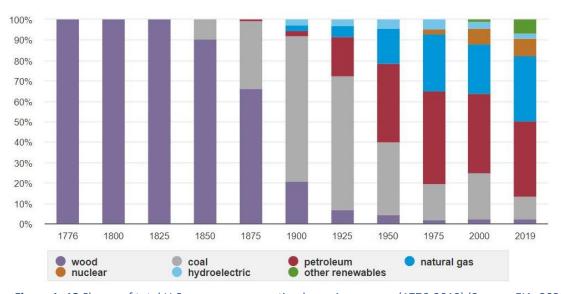


Figure 1-12 Shares of total U.S. energy consumption by major sources (1776-2019) (Source: EIA, 2020a)

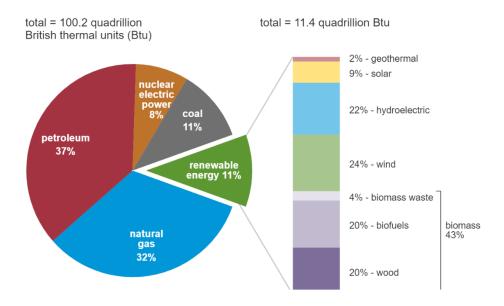


Figure 1-13 U.S. primary energy consumption by energy source in 2019 (Source: EIA, 2020a)

Renewable energy systems, such as biofuel manufacturing facilities, use fuels that are subject to federal regulations, including OPA 90. In the case of offshore wind, wind turbines are connected to centralized electrical service platforms that have the potential to release dielectric fluids and oils into the marine ecosystem (Louisiana State University, 2011). The dielectric insulating fluid used in electrical service platforms is typically a mineral oil, but vegetable-based oils can also be used. Spills of refined biofuels and vegetable oil products present new challenges compared to their petroleum counterparts. Due to the lack of color in dielectric fluids, detection, and monitoring of a release into the environment is challenging and requires further research (Louisiana State University, 2011). Response, recovery, and clean up protocols are still being developed as this industry grows. As renewable energy continues to increase and become part of the U.S. energy consumption, research in this field will also need to increase for adequate spill mitigation.

1.5. Regional and Geographic Areas of Interest

ICCOPR considers regional issues an important element in executing an effective oil pollution research and technology program. The applicability of research results can vary significantly between geographic regions due to their unique environmental characteristics. ICCOPR considers the following regional and geographic areas to currently be of high importance during the next six-year planning cycle: the Arctic and Alaska, Inland Rivers and Laurentian Great Lakes, Gulf of Mexico OCS, Atlantic OCS, and Pacific OCS.

The Bureau of Ocean Energy Management (BOEM) is operating under the 2017-2022 National OCS Oil and Gas Leasing Program, which established a schedule of oil and gas lease sales proposed in areas of the OCS. As of May 2021, there are about 2,287 active oil and gas leases on over 14.2 million OCS acres (BOEM, 2016). Areas with current and potential leasing activities include the Gulf of Mexico OCS, Atlantic OCS, and Pacific OCS.

<u>The Arctic and Alaska</u> – Warming temperatures in the Arctic and Alaskan waters have reduced the extent of sea ice, making offshore oil exploration more accessible. Additionally, as global demand for goods continues to grow, increased shipping in the region will occur. As shipping increases, so do the risks associated with operating in this environment. The U.S. has recently shown interest in expanding the oil and gas leases in the region including opening the Coastal Plains of the Arctic National Wildlife Refuge (ANWR) and all areas of the Federal OCS not under a moratorium to be offered up for lease. However, in 2021, the U.S. canceled new oil and gas lease sales in the Gulf of Mexico and in Cook Inlet, AK and put a temporary drilling moratorium on oil and gas activities in the ANWR. In its research planning efforts, ICCOPR maintains visibility of regional issues by coordinating with Regional Response Teams (RRT), states, Federal trustees, and regional research groups.

The oil industry is also interested in conducting oil and gas operations offshore in the Arctic. The Liberty Project, if developed, would be the first oil production facility in Federal waters off Alaska. Proposed in 2010, the Liberty Project has yet to begin development as a federal appeals court overturned the project's approval in 2020.

There is an increase in commercial shipping on two trans-Arctic sea routes – the Northern Sea Route close to Russia, and the Northwest Passage close to Alaska. Arctic waters are remote and subject to extreme and harsh environmental conditions. This creates unique challenges for oil spill recovery operations when compared to other regions of the U.S. To address these risks, the Arctic council's Agreement on Cooperation on Marine Oil Pollution Preparedness and Response in the Arctic addresses the risk of oil spills in this region through increasing oil spill response readiness and cooperation among Arctic countries. Additionally, technologies and strategies for responding to oil spills in ice-covered waters are continuously being developed and are a focus for R&D programs. Gaining a better understanding of the causal factors of oil spills, especially bunker spills, and effectiveness of response options in the arctic region is necessary as pressure to expand oil exploration in this region continues.

<u>Inland Rivers and Laurentian Great Lakes</u> – The production of oil and gas from the shale plays in the U.S. and oil sands regions in Canada has continually increased. Continued transport of oil shipment via pipeline and rail emphasizes the importance research to prevent, prepare, and mitigate for oil spills from train accidents, pipeline breaks, and tankers. Although most inland spills are not as large as marine spills, infrastructure and associated spills often occur on public lands and private property which can have a direct

impact on local communities (e.g., drinking water supplies, local fishing). The economic impact of the spill to these communities can be significant. In addition, the potential for these spills to affect freshwater rivers and lakes necessitates greater emphasis on research into non-marine response techniques.

Gulf of Mexico OCS and Deep Water Areas — A significant portion of U.S. oil related production and refining operations are located in the Gulf of Mexico. New offshore oil and gas exploration and development in this region is limited to the Central and Western Gulf of Mexico. In 2018, about 94% of the total acreage of Federal offshore waters was inaccessible to offshore oil and natural gas development, including the Eastern Gulf with a vast majority of it under a drilling moratorium until 2022 (API, 2020a). The deep water portion of the Gulf of Mexico continues to attract interest in oil and gas exploration and development. There are 1,261 active leases and 2,547 approved applications to drill at depths greater than 1,000 meters (BOEM, 2021). The Gulf of Mexico is increasingly exporting oil produced in the region, exporting over one million bbls in 2019. This is significant increase compared to five years earlier, when the Gulf had an annual export of just under 70,000 bbls in 2014 (EIA, 2020g).

Advances in drilling technology enabled industry to expand operations into progressively deeper areas of the Gulf. It is also the site of two of the largest oil spills from well blowouts, *Deepwater Horizon* and *Ixtoc I*, as well as numerous other smaller spills. Federal offshore oil production in the Gulf of Mexico makes up 17% of the total U.S. oil production (EIA, n.d.). Additionally, over 45% of the total U.S. refining capacity is located along the Gulf Coast. Given the activity in this region, and recent large oil spills, this region will continue to be important for oil spill response operations for the next several years.

Atlantic OCS – At present no oil leases are active in the Atlantic OCS Region and no oil and gas lease sales are proposed under the current 2017-2022 OCS oil and gas leasing program (BOEM, 2016). Historically, there have been leases and wells drilled in this OCS, but none are active. This region is being developed for wind and wave energy resources. As of March 2021, BOEM has issued 12 leases for offshore wind farms along the eastern seaboard. Future spills in this region will present unique challenges during response operations due to the nature of the oils used for the turbines, transformers, cables, and other systems, along with the unique geological features of the region.

<u>Pacific OCS -</u> The Pacific OCS region has the development of conventional (e.g., oil and natural gas) and renewable energy, specifically wind and wave energy offshore of California, Oregon, Washington, and Hawaii. Currently, the Pacific OCS has 32 active leases consisting of 23 oil and gas platforms and over 200 miles of pipeline (BOEM, n.d.). The current 2017-2022 National OCS Program does not include any proposed leases off the U.S. Pacific coast. Federal lease sales within the Pacific OCS took place between the years of 1961-1984, with only Central and Southern California being offered after 1964. With new development in this region, it is important to note that spills continue to occur,

such as the 2015 Refugio Beach Oil Spill. Over 100,000 gallons of oil were spilt when an underground, onshore pipeline ruptured near Refugio State Beach.

2. <u>Federal Oil Pollution Research</u>

ICCOPR serves to coordinate research by its member federal agencies and other federal research entities to promote a coordinated approach to addressing oil pollution issues. This section describes ICCOPR and the other federal research entities.

2.1 ICCOPR

2.1.1 Origin

Congress created ICCOPR in Title VII of OPA 90. The Committee's membership, roles, and responsibilities are outlined in the original Public Law (P.L.) that mandated its creation, as amended, and codified in the United States Code. Consequently, when referencing ICCOPR, it is generally cited with: *Oil Pollution Act of 1990, § 7001, 104 Stat. 484, 559-564 (1990) (33 U.S.C. 2761).*

ICCOPR is charged with two general responsibilities to: (1) prepare a comprehensive, coordinated federal oil pollution research and development plan; and (2) promote cooperation with industry, universities, research institutions, state governments, and other nations through information sharing, coordinated planning, and joint funding of projects. ICCOPR reports on its activities to congress every two years.

2.1.2 ICCOPR Membership

ICCOPR is comprised of sixteen (16) federal independent agencies, departments, and department components. The USCG chairs ICCOPR. The National Oceanic and Atmospheric Administration (NOAA), the Bureau of Safety and Environmental Enforcement (BSEE), and USEPA rotated as the vice chair every two years from FY2012 to FY2021. NOAA will serve as the permanent vice chair upon completion of this report.

OPA 90 originally stipulated that ICCOPR include representation from the: Department of Commerce, including NOAA and the National Institute of Standards and Technology (NIST); the Department of Energy (USDOE); Department of the Interior (DOI), including the Minerals Management Service (MMS) and the U.S. Fish and Wildlife Service (USFWS); USDOT, including the USCG, the Maritime Administration (MARAD), and the Research and Special Projects Administration (RSPA); Department of Defense, including the U.S. Army Corps of Engineers (USACE) and the Navy; USEPA; National Aeronautics and Space Administration (NASA); and U.S. Fire Administration (USFA) in the Federal Emergency Management Agency (FEMA).

Today ICCOPR's original membership remains mostly intact, but with some changes (Table 2.1). In 2012, USDOI reorganized MMS to form BSEE and BOEM – both of which are now members of ICCOPR. Additionally, USCG and FEMA reorganized under U.S. Department of Homeland Security (USDHS) and USDOT re-designated RSPA as the Pipeline and Hazardous Materials Safety Administration (PHMSA). In 2013, ICCOPR added the U.S. Arctic Research Commission (USARC) to help address emerging issues associated with the Arctic and cold weather environments. In 2021, ICCOPR welcomed its newest member, U.S. Geological Survey (USGS).

Table 2- 1 ICCOPR Membership

Member	Current U.S. Department	Notes	
USCG	Homeland Security	Transferred from USDOT	
FEMA/USFA	Homeland Security	Originally Independent	
MARAD	Transportation		
PHMSA	Transportation	Agency renamed from RSPA	
USFWS	Interior		
BSEE	Interior	Formerly part of MMS	
воем	Interior	Formerly part of MMS	
NOAA	Commerce		
NIST	Commerce		
Navy	Defense		
USACE	Defense		
USDOE	Energy		
USEPA	Independent		
NASA	Independent		
USARC	Independent	Added in 2013	
USGS	Interior	Added in 2021	

ICCOPR membership may continue to evolve to fully address new research challenges when agency missions change or there are changes in patterns of oil exploration, production, and transportation. OPA 90 provides that the President may designate other agencies as members of ICCOPR. The President delegated this power to the Secretary of the "Department in which the Coast Guard (USCG) operates" through Executive Order 12777 (October 18, 1991) Section 8(h) and as amended by Executive Order 13286 (March

5, 2003). The Secretary of Homeland Security delegated this power to USCG Commandant in USDHS Delegation No. 0170.1, II.80. ICCOPR may also invite other federal agencies to participate in a non-voting observer role.

The diversity of ICCOPR's membership reflects Congress' intent to adequately address the full spectrum of oil spill prevention, preparedness, response, and restoration research. Each organization bears unique regulatory responsibilities, research capabilities and/or technical expertise that collectively give ICCOPR its knowledge and networks for tackling varying oil pollution research and technology issues. The following sections discuss each of ICCOPR's member organizations and their connections to oil pollution research. Some organizations directly oversee oil pollution research programs, while others provide guidance and resource support or specialized expertise.

2.1.2.1 U.S. Coast Guard (USCG)

USCG serves as the Chair of ICCOPR in accordance with OPA 90. It also serves as the vice-chair of the U.S. National Response Team (NRT) and a co-chair of RRTs. USCG, together with USEPA, has the primary responsibility for federal oil spill response activities. In accordance with the National Contingency Plan (NCP), USCG is the lead agency for response to spills in the U.S. coastal zone as defined in 40 CFR 300.5.

USCG provides pre-designated Federal On-Scene Coordinators (FOSCs) for spills in the coastal zone (all U.S. waters). In addition to spill response, USCG also has statutory and operational responsibility for oversight of ship design and construction, periodic vessel inspections, investigation of marine casualties, waterways management, and port safety and security (including the regulation of hazardous cargoes). These activities help USCG improve pollution prevention and response capabilities.

Since 1969, the USCG RDC in New London, CT, has been the agency's sole facility performing applied oil pollution research, development, testing, and evaluation (RDT&E), experimentation and demonstrations (see Section 2.3.2). A USCG National Center of Excellence (NCOE) is in development in the Great Lakes region to study the impacts of oil spills in freshwater environments and help develop effective responses (see Section 2.3.3).

USCG also hosts the National Response Center (NRC), which serves as the NRT communications center and the official federal point of contact for pollution incident reports. The NCP (40 CFR Part 300) requires that the NRC be notified in the event of an oil spill into navigable waters. The USCG's National Pollution Funds Center (NPFC) administers the Oil Spill Liability Trust Fund (OSLTF) and provides funding from the OSLTF Emergency Fund for responses, compensates claimants for cleanup costs and damages, and takes action to recover costs from responsible parties. The NPFC also provides funding from the OSLTF Principal Fund for operations and R&D.

2.1.2.2 National Oceanic and Atmospheric Administration (NOAA)

NOAA serves as the designated Vice Chair of ICCOPR. It provides science, service and stewardship for the oceans and atmosphere; with a goal of healthy ecosystems, communities and economies that are resilient in the face of change. Many components of NOAA may support response to a major oil spill including the National Ocean Service (NOS), National Weather Service (NWS); the National Marine Fisheries Service (NMFS); the National Environmental Satellite, Data, and Information Service (NESDIS); and the Office of Marine and Aviation Operations (OMAO). A core component of the support is NOAA's Office of Response and Restoration (OR&R) and its network of Scientific Support Coordinators (SSCs) who respond to approximately 120 oil spills annually, primarily in the coastal zone. The SSCs serve as the primary scientific advisors to FOSCs, coordinating scientific expertise from federal and state agencies, academia, industry, and the local community (40 CFR 300.145). NOAA support includes: assessments of hazards, predictions of fate and behavior (trajectories); recommendations on cleanup and mitigation methods and endpoints; emergency consultations on protected resources; environmental information and data management; wildlife operations; meteorological, hydrological, and oceanographic observations and forecasts; and satellite imagery access and analysis.

NOAA supports the NRT and RRTs with delegated Department of Commerce representatives and serves on workgroups and area committees on activities associated with preparedness, assessment, and restoration. NOAA develops and applies tools for emergency response support, transitioning research into operations. In coordination with states and other federal agencies, NOAA produces environmental sensitivity index (ESI) maps, which rank coastal areas and biota by sensitivity to oil and identify priority locations to be protected during a spill. Federal, state, and local agencies use these ESIs to plan for and respond to oil spills.

As a Federal Natural Resource Trustee for living marine resources and their habitat, NOAA is required to: assess the injuries that result from an oil spill, determine, and recover monetary compensation and using those sums, restore, rehabilitate, or recover the equivalent of the damaged resources. NOAA is also responsible for the issuance and implementation of regulations governing oil spill damage assessment.

2.1.2.3 National Institute of Standards and Technology (NIST)

Founded in 1901, NIST is a non-regulatory federal agency within the U.S. Department of Commerce. NIST's mission is to promote U.S. innovation and industrial competitiveness by advancing measurement science, standards, and technology in ways that enhance economic security and improve quality of life. NIST has a long history of scientific, technical and measurement support to other federal agencies and U.S. industry on a reimbursable basis.

NIST maintains unique measurement facilities and has an experienced technical staff able to assist with oil spill response and oil pollution research providing a wide variety of scientific and measurement services. NIST can develop for sampling protected species, archive marine animal specimens associated with oil spills, conduct interlaboratory comparison exercises for laboratories involved in assessing oil contamination, provide measurements of contamination in archived marine mammals and seabirds, and assist with measuring oil flow from well blow-outs.

NIST develops Standard Reference Materials (SRMs) for crude oil and other fossil-fuel materials and additionally, has groups involved with research in Fire and Pipeline Safety. NIST maintains and manages the Marine Environmental Specimen Bank (ESB) that contains marine mammal samples dating back as far as the Exxon Valdez oil spill damage assessment and includes marine organism samples from the Pacific Islands, Alaska, and coastal regions of the lower 48 states. NIST has worked more than 30 years developing environmental specimen banking technology so that samples can be used to understand environmental exposure and effects from oil and other contaminants. Because samples have been collected continuously from many locations, they provide a resource to establish pre-spill baseline conditions.

2.1.2.4 U.S. Department of Energy (USDOE)

USDOE works to ensure America's energy security and prosperity by addressing energy and environmental challenges with research and technology solutions. They focus on ensuring the prudent development of America's oil and natural gas resources through R&D that improves the safety and environmental performance of oil and natural gas exploration and production.

In its offshore research program, USDOE works toward mitigating the risks and challenges associated with drilling and production operations through a research portfolio dedicated to oil spill prevention. Completed and ongoing research focuses on: geologic uncertainty; drilling and completions; surface systems and umbilicals; and subsea systems reliability/automated safety systems.

Onshore, USDOE focuses on prudent development of unconventional oil and gas resources with emphasis on resource characterization, protecting water quality, increasing water availability, protecting air quality, and reducing induced seismicity associated with wastewater injection. The advent of shale gas development also brings a host of safety and environmental issues including: 1) demand for water for use in hydraulic fracturing; 2) protection of drinking water aquifers; 3) evaluation of the safety of chemicals used in fracturing; 4) environmental impacts resulting from the treatment and/or disposal of produced or fracture flowback water; 5) air quality impacts; and 6) community safety issues.

USDOE's National Energy Technology Laboratory (NETL) conducts laboratory, field, and modeling research on offshore oil spill prevention, focusing on reducing and mitigating the risk of loss of well control. Onshore modeling includes life cycle analysis of natural gas and modeling of methane emissions.

Some of USDOE's research programs are collaborative with other agencies. In 2020, USDOE and BSEE announced a collaboration for improved safety and environmental stewardship in offshore energy exploration and production operations. The agencies offered up to \$40 million in funding over a 5-year period, for the Ocean Energy Safety Institute (OESI 2.0). OESI 2.0 expands the scope of OESI (established in 2013) and facilitates research and development related to offshore oil, natural gas, wind, and marine hydrokinetic energy production, with a focus on safety, environmental monitoring, and operational improvements.

2.1.2.5 Bureau of Safety and Environmental Enforcement (BSEE)

The bureau works to promote safety, protect the environment, and conserve energy resources offshore through vigorous regulatory oversight and enforcement. BSEE develops standards and regulations to enhance operational safety and environmental protection in connection with the exploration and development of offshore oil, natural gas, and renewable energy sources on the U.S. OCS; and undertakes actions to ensure compliance with those standards and regulations. BSEE has two research programs that support its mission. The Technology Assessment Program supports research regarding operational safety and pollution prevention related to offshore oil and natural gas and renewable energy exploration and development. BSEE's Oil Spill Preparedness Division (OSPD) oversees oil spill research, planning, preparedness, and response programs. OSPD administers the Oil Spill Response Research Program, which is dedicated to improving oil spill response options. The major focus of the Program is to support BSEE's mission of ensuring offshore operators are prepared to respond to any potential oil spill. Research is conducted to improve the methods and technologies used for oil spill detection, containment, treatment, recovery, and cleanup.

As part of ensuring that offshore operators are prepared to respond to an oil spill, BSEE conducts: oil spill response plan reviews, government-initiated unannounced exercises, equipment inspections, audits of oil spill response organizations (OSROs), and spill management training. Risks identified through these activities are mitigated by directed changes to plans, training programs, equipment, response strategies, and BSEE-funded research projects.

BSEE also manages the operation of Ohmsett, the National Oil Spill Response Research & Renewable Energy Test Facility. Ohmsett is the only facility where full-scale oil spill response equipment testing, research, and training can be conducted in a marine

environment with oil under controlled environmental conditions (waves and oil types). OPA 90 mandates continued operation of Ohmsett (See Section 2.3.1).

2.1.2.6 Bureau of Ocean Energy Management (BOEM)

DOI'S BOEM manages the exploration and development of the nation's offshore energy resources on the U.S. OCS. It seeks to appropriately balance economic development, energy independence, and environmental protection through oil and gas leases, renewable energy development and environmental reviews and studies. BOEM conducts studies to improve pre-spill baseline information and estimates of oil spill transport, fate, and impacts to the environment. BOEM manages an Environmental Studies Program (ESP), which has included: development and use of oil transport and weathering models; measurement of oil effects in laboratory and field conditions on marine organisms including birds, fish, and mammals; identification of sensitive biological resources; and assessment of the social and economic impacts of oil development. While some of the ESP consists of in-house investigations, BOEM manages a substantially larger program that is conducted by contractors, industry, universities, and other federal agencies. BOEM formed a committee with NAS since 2015 to provide independent expertise on environmental science and assessment for offshore energy resources. All reports, conference proceedings, and peer-reviewed publications generated by the ESP studies are archived in the Environmental Studies Program Information System and are accessible at https://marinecadastre.gov/espis/.

2.1.2.7 U.S. Fish and Wildlife Service (USFWS)

The DOI's USFWS has trustee responsibility for migratory birds, threatened and endangered species, certain marine mammals, anadromous and catadromous fish, and national wildlife refuge lands. The USFWS is the primary DOI entity that responds to oil spills, provides information and advice on safeguarding sensitive habitats and protected species (including advice on use of dispersants and other chemicals) and oversees the rescue and the rehabilitation of oiled birds and certain marine mammals. It works closely with state fish and wildlife agencies to ensure the protection of potentially affected fish and wildlife and takes an active role in protecting USFWS lands, such as national wildlife refuges. USFWS, in its role as trustee, is also the most active DOI entity in natural resource damage assessment (NRDA) and restorations. In addition to civil actions, USFWS may also pursue criminal violations of the Migratory Bird Treaty Act, Marine Mammal Protection Act, and Endangered Species Act.

USFWS's R&D efforts are focused on identifying chemical pollutants and their metabolites in biological tissues; defining and mapping wetlands, other critical habitats, and natural resources; inventorying species of particular concern, including threatened and endangered species; developing biological indicators and economic tools for damage

assessment; and determining biological requirements for sustaining viable populations and habitats and identifying factors contributing to their demise. The R&D efforts help DOI meet its operational needs and the requirements of OPA 90.

2.1.2.8 Maritime Administration (MARAD)

USDOT MARAD is tasked with promoting the use of waterborne transportation and its seamless integration with other segments of the transportation system, and the viability of the U.S. Merchant Marine. MARAD's role in maritime transportation spans many areas involving ships and shipping, shipbuilding, port operations, vessel operations, national security, environment, and safety. MARAD supports the Maritime Environmental and Technical Assistance (META) program, which focuses on environmental research and demonstration projects. MARAD collaborates extensively with stakeholders from all transportation sectors and modes to accomplish its mission to improve and strengthen the U.S. marine transportation system. Through long range planning and analysis, its Office of Policy and Plans develops plans for integrating the MARAD's activities with those of other appropriate government agencies, as well as private sector marine transportation stakeholders.

2.1.2.9 Pipeline & Hazardous Materials Safety Administration (PHMSA)

The mission of USDOT's PHMSA is to protect people and the environment from the risks of hazardous materials transportation by establishing national policy, setting, and enforcing standards, providing education, and conducting research to prevent oil spills and hazardous materials incidents. PHMSA's Office of Pipeline Safety promulgates and enforces regulations addressing the design, construction, operation, and maintenance of pipeline systems. PHMSA's Pipeline Safety Research Program supports the mission by funding technology development research and generating and sharing new technical knowledge with decision makers in support of planning, evaluation, and implementation of pipeline safety programs. This research focus provides near-term solutions that increase safety, reduce environmental impact, and improve reliability of the nation's pipeline system.

PHMSA, through its Office of Hazardous Materials Safety, provides support to federal agencies in oil spill related areas such as logistics management, transportation infrastructure, telecommunications, command and control systems, expert computer systems, facilities maintenance management, mobilization preparedness, and hazardous materials transportation by any mode.

2.1.2.10 U.S. Army Corps of Engineers (USACE)

USACE maintains specialized equipment and personnel that can be used in oil spill response activities. The Corps also maintain hydropower electric generating equipment, navigation channels, removing obstructions, and performing structural repairs. Their Engineering R&D Center (ERDC) supports soldiers, military installations, and civil works projects (e.g., water resources, environmental missions) as well as for other federal agencies, state, and municipal authorities (see section 2.3.9). USACE also works with U.S. industry through innovation agreements. ERDC has seven laboratories in four states: Cold Regions Research and Engineering Laboratory (CRREL) in Hanover, NH; Construction and Engineering Research laboratory in Champaign, IL (see section 2.3.8); Geospatial Research Laboratory in Alexandria, VA; and the Coastal and Hydraulics, Geotechnical and Structures, Environmental, and Information Technology Laboratories in Vicksburg, MS. CRREL maintains unique cold temperature facilities to conduct research on oil spill detection and response in Arctic and other ice-covered waters. Other USACE research with applicability to oil pollution issues includes providing technical support on wind and wave effects, diffusion, remote sensing, satellite imaging, image enhancement systems, alternative methods for removing oil, shoreline cleanup, and environmental evaluation, effects, and mitigation.

USACE also assists in design and construction and, on a reimbursable basis, provides technical manpower and support for federal agencies involved in any aspect of R&D described in this Plan. As the nation's engineering agency, the USACE manages one of the largest federal environmental missions: restoring degraded ecosystems; constructing sustainable facilities; regulating waterways; managing natural resources; and cleaning up contaminated sites from past military activities and has capabilities for assisting in the engineering aspects of conducting various research projects.

2.1.2.11 U.S. Navy

Naval Sea Systems Command's (NAVSEA) Directorate of Ocean Engineering, Supervisor of Salvage and Diving (SUPSALV) provides technical, operational, and emergency capabilities in marine salvage, pollution abatement, diving, diving system certification, and underwater ship husbandry to improve Fleet readiness and capability across the globe. SUPSALV provides the Navy with oil pollution expertise, as required by the Federal Water Pollution Control Act. SUPSALV has expertise in preventing and responding to oil spills from ships. Upon the request of an FOSC, it may provide technical assistance in the ocean engineering disciplines of marine salvage, shipboard damage control, pollution abatement, diving, diving system certification, and underwater ship husbandry.

SUPSALV maintains specialized containment, collection, and removal equipment designed for salvage-related and nearshore to open-sea pollution incidents. The

equipment designs and systems make them transportable and sustainable in the field. SUPSALV has successfully deployed and operated its equipment at almost every major oil spill in the past 35 years.

2.1.2.12 U.S. Fire Administration (USFA)

As an entity of FEMA, USFA provides national leadership to foster a solid foundation for fire and emergency services in prevention, preparedness, and response. The Agency was established by Public Law 93-498, the Federal Fire Prevention and Control Act of 1974, which called for: 1) the establishment of a National Fire Academy to advance the professional development of the fire service personnel and of other persons engaged in fire prevention and control activities; 2) a technology program of development, testing, and evaluation of equipment for use by the nation's fire, rescue, and civil defense services; 3) the operation of a National Fire Data Center for the selection, analysis, publication, and dissemination of information related to the prevention, occurrence, control and results of fires of all types; and 4) education of the public to overcome indifference toward fire and fire prevention. USFA focuses on supplementing, not duplicating, existing programs of training, technology and research, data collection and analysis, and public education. While USFA does not directly conduct oil spill pollution research, it provides valuable emergency service expertise and connectivity to several emergency management programs.

2.1.2.13 U.S. Environmental Protection Agency (USEPA)

USEPA serves as the Chair of the NRT, as co-chair of all the RRTs. USEPA works closely with the USCG in coastal spill response activities. In accordance with the NCP, USEPA is the lead agency for response to spills in the inland USEPA provides pre-designated On-Scene Coordinators (OSCs) for the inland zone, and maintains assets that can be used for command, control, and surveillance of oil spills. USEPA also provides legal expertise on the interpretation of applicable environmental statutes.

USEPA issues and implements federal regulations regarding oil spills under the Clean Water Act (CWA), including the NCP. It implements spill prevention regulations for non-transportation-related facilities. Through Subpart J of the NCP, USEPA maintains a Product Schedule of dispersants and other oil spill mitigating substances and regulates their use during spill response.

USEPA provides expertise on cleanup technologies and the environmental effects of oil spills. Its Environmental Response Team (ERT) is a group of highly trained scientists and engineers whose capabilities include multimedia sampling and analysis, hazard evaluation, contamination monitoring, cleanup techniques, and overall technical support to the OSCs. The USEPA's R&D activities include the development of test protocols to

evaluate the efficacy and toxicity of spill mitigating agents (e.g., dispersants), and research to determine the fate and effects of oil following a spill.

2.1.2.14 National Aeronautics and Space Administration (NASA)

NASA develops and maintains several technologically advanced airborne and satellite systems suitable for spill observation and mapping. The agency's multi-disciplinary team of scientists, engineers and computer modelers also analyzes vast archives of data for insights into Earth's interconnected systems atmosphere, ocean, ice, land, and biosphere; and provides that data to the global community. NASA designs and deploys airborne, ground-based, and ocean-going field campaigns to study the earth from the stratosphere and deep ocean to the remote ice caps at the poles. NASA also works with other government agencies and partner organizations to apply NASA data and computer models to improve decision-making and problem solving.

2.1.2.15 U.S. Arctic Research Commission (USARC)

The USARC is an independent federal agency created by the Arctic Research and Policy Act of 1984. It consists of a nonpartisan advisory body of scientists, physicians, indigenous leaders, and industry representatives appointed by the President and supported by staff located in Washington, D.C. and Anchorage, AK. The commission sets U.S. Arctic research policy and builds cooperative links in research including: 1) the U.S. Arctic research program, 2) international research partners, and 3) Alaska. The law requires the commission inform Congress on the progress of the executive branch in reaching goals set by the Commission and on their adoption by the Interagency Arctic Research and Policy Committee (IARPC). The commission plays an active role in the work of several interagency committees, including the Arctic Policy Group, chaired by the U.S. Department of State, which oversees U.S. participation in the eight-nation Arctic Council. The commission is a statutory member of the North Pacific Research Board and the North Slope Science Initiative. USARC is also a member of: various committees of the National Ocean Governance Structure; the interagency Extended Continental Shelf Task Force; the Scientific Ice Expeditions Interagency Committee, involving U.S. Navy nuclear submarines in the Arctic; the Alaska Ocean Observing System; the International Permafrost Association; and the Consortium for Ocean Leadership.

2.1.2.16 U.S. Geological Survey (USGS)

USGS supports an array of scientific capabilities and assets that address many elements of oil pollution research. As a science agency for DOI, the USGS provides science leadership and collaborations with other federal agencies during oil spill response. USGS research capabilities related to oil pollution include to inform policies and practices to avoid exposure to toxic substances, mitigate environmental deterioration from

contaminants, provide cost-effective cleanup and waste- disposal strategies, and reduce future risk of contamination. USGS science primarily focuses on inland areas, but also includes nearshore and offshore environments.

USGS oil pollution related capabilities include long-term monitoring of the *Exxon Valdez*, *Deepwater Horizon*, and inland oil spills. USGS has expertise in water quality characterization, oil fingerprinting, submerged oil and oil-particle formation, transport, and resuspension of oil in fresh waters, riverine 2D particle transport/hydrodynamic simulations, ecotoxicology, time of travel studies for freshwater systems, and geospatial data collection of visible spill plumes, applicable to spill response events in marine and freshwater environments. In addition, USGS provides biological survey assistance for natural resources and contaminants and can contribute distribution information about sensitive species (e.g., seabirds, otters, invertebrates in the marine environment). USGS also provides extensive expertise and information for Natural Resource Damage Assessments (e.g., aerial surveys, abundance estimation, remote sensing).

2.2 Other Federal Stakeholders and Entities

Several Federal stakeholders and organizations also conduct research or affect oil pollution research. These include Federal independent organizations (e.g., committees, councils), agencies not currently members of ICCOPR, and ICCOPR member components that do not actively participate within ICCOPR. Other entities set Federal policies that guide or focus research initiatives on specific topics. ICCOPR maintains awareness of these stakeholders and works with them to coordinate research efforts.

2.2.1 Arctic Executive Steering Committee (AESC)

The AESC was formed in 2015 by Executive Order to provide guidance to executive departments and agencies and enhance coordination of Federal Arctic policies across agencies and offices, and, where applicable, with state, local, and Alaska Native tribal governments, Alaska Native organizations, academic and research institutions, and the private and nonprofit sectors. The AESC provides guidance and coordinates efforts to implement the priorities, objectives, activities, and responsibilities identified in National Security Presidential Directive 66/Homeland Security Presidential Directive 25, Arctic Regional Policy, the National Strategy for the Arctic Region (NSAR), the NSAR Implementation Plan (NSAR-IP), and related agency plans. The AESC does not conduct oil pollution research but can influence the policies guiding research in the Arctic.

2.2.2 *Deepwater Horizon* Natural Resource Damage Assessment (NRDA) Trustee Council

After the *Deepwater Horizon* oil spill, federal and state agencies came together to form the *Deepwater Horizon* NRDA Trustee Council. The council studied the effects of the oil spill and continues to restore the Gulf of Mexico to its pre-spill condition. The trustee council consists of four federal agencies, the NOAA, DOI, USEPA, and U.S. Department of Agriculture (USDA). Each of the five Gulf states (Alabama, Florida, Louisiana, Mississippi, and Texas) also have representatives on the council. Currently, the trustees are coordinating with other restoration efforts in the Gulf as needed.

2.2.3 Department of the Interior (DOI) Inland Oil Spill Preparedness Program (IOSPP)

DOI developed the Inland Oil Spill Preparedness Program (IOSPP) in 2015 due to the growth in domestic oil production and inland transportation. IOSPP facilitate participation by DOI in nation-wide oil spill preparedness and response activities by providing: DOI participation and coordination in regional, area, and geographic committee planning activities and in inland oil spill response exercises and drills held by other federal agencies; developing an online library of guidance, templates, and technical resources; and the development of DOI training programs to support inland oil spill contingency planning and response activities, focusing on protecting natural and cultural resources and tribal lands. The IOSPP representatives include: Bureau of Indian Affairs (BIA), Bureau of Land Management (BLM), USFWS, National Parks Service (NPS), Office of Surface Mining and Reclamation and Enforcement (OSMRE), USGS, and U.S. Bureau of Reclamation (USBR).

2.2.4 National Offshore Safety Advisory Committee (NOSAC)

The National Offshore Safety Advisory Committee (NOSAC) was established in 1988 and serves in an advisory capacity to USDHS on matters relating to the safety of offshore mineral and energy industries. The committee consists of 15 members who have expertise in the technology, equipment and techniques that are used in the exploration and recovery of offshore mineral resources. NOSAC is represented by a broad range of personnel from the offshore industry including petroleum production, offshore drilling, support vessel operators, offshore construction, subsea operations, diving, geophysical services, and arctic operations. The committee is a platform to collect technical recommendations from industry on new regulations, policy, and industry standards.

2.2.5 Federal Oil Spill Team for Emergency Response Remote Sensing (FOSTERRS)

The Federal Oil Spill Team for Emergency Response Remote Sensing (FOSTERRS) is an interagency working group organized in 2015 to facilitate the sharing of remote sensing capabilities and to discuss improvements in disaster response using remote sensing. Specifically, FOSTERRS seeks to promote information on airborne and spaceborne asset availability, limitations, capabilities and performance, and ancillary data needs to stakeholders and responders. FOSTERRS includes members from NOAA, NASA and USGS that have remote sensing assets and key end users. It also reaches out to the larger community involved in marine disaster response and the development and implementation of remote sensing best practices.

2.2.6 Federal Rail Administration (FRA)

The Department of Transportation Act of 1966 created the FRA with a mission to enable the safe, reliable, and efficient movement of people and goods in the nation. It is one of ten agencies within the USDOT concerned with intermodal transportation.

FRA's Office of Railroad Safety promotes and regulates safety throughout the nation's railroad industry. The office executes its regulatory and inspection responsibilities using a diverse staff of railroad safety experts who are responsible for five safety disciplines focusing on compliance and enforcement in hazardous materials, motive power and equipment, operating practices, signal and train control, and tracks.

2.2.7 NOAA RESTORE Act Science Program

In 2012, Congress passed (P.L. 112-141) the "Resources and Ecosystem Sustainability, Tourist Opportunities, and Revived Economies of the Gulf Coast States Act" (RESTORE Act). It transfers 80% of all administrative and civil penalties paid by responsible parties in connection with the *Deepwater Horizon* incident to a Gulf Coast Restoration Trust Fund. The RESTORE Act also establishes several programs, funded by the Trust Fund, to aid in the ecological and economic recovery of the Gulf Coast states. Section 1604 of the RESTORE Act directs NOAA to establish a Gulf Coast Ecosystem Restoration Science, Observation, Monitoring, and Technology Program (NOAA RESTORE Act Science Program). This program is funded by 2.5% of the Gulf Coast Ecosystem Restoration Trust Fund plus 25% of the Trust Fund's accrued interest. The Program can expend funds for marine and estuarine research; marine and estuarine ecosystem monitoring and ocean observation; data collection and stock assessments; pilot programs for fishery independent data and reduction of exploitation of spawning aggregations; and cooperative research.

2.2.8 Gulf Restoration Science Programs Ad Hoc Coordination Forum

The NOAA RESTORE Act Science Program is the lead of the Gulf Restoration Science Programs Ad Hoc Coordination Forum, which is a body focused on coordination and integration among entities funded through *Deepwater Horizon*-related penalty funds. Other members of this forum include the Gulf Coast Research Council, National Fish and Wildlife Foundation (NFWF), Gulf Environment Benefit Fund (GEBF), NAS, Gulf Research Program (GRP) serves to provide regular communication and coordination on Gulf of Mexico restoration related science between the ecological sciences programs funded from criminal penalties, settlement agreements, and programs funded due to the *Deepwater Horizon* oil spill.

2.2.9 Gulf Coast Ecosystem Restoration Council

In July 2012, the RESTORE Act established a Gulf Coast Ecosystem Restoration Council (the Council) to develop and implement a comprehensive plan to restore the ecosystem and the economy of the Gulf Coast region. The Initial Comprehensive Plan was approved in 2013 and provided a framework to implement a coordinated, region-wide restoration effort. The council updated it in 2016 to include the resolution of the *Deepwater Horizon* oil spill civil claims against BP. The council also holds public meetings to collect feedback on the funded priorities list. The council is comprised of governors from the five Gulf States affected by the *Deepwater Horizon* oil spill, the Secretaries from the DOI, DOC, USDA, USDHS, the Army, and the Administrator of the USEPA. The Gulf States recommended, and President Obama appointed the Secretary of Commerce as the Council's first Chair. Currently, a representative from the USEPA serves as the council chair.

2.2.10 Gulf States Marine Fisheries Commission (GSMFC)

GSMFC was established by an act of Congress (P.L. 81- 66) in 1949 as a compact of the five Gulf States with a charge to: "to promote better utilization of the fisheries, marine, shell and anadromous, of the seaboard of the Gulf of Mexico, by the development of a joint program for the promotion and protection of such fisheries and the prevention of the physical waste of the fisheries from any cause."

GSMFC provides coordination and administration for cooperative state and federal programs regarding marine fisheries resources. The GSMFC developed a fisheries disaster recovery program in response to Federal funding opportunities where fisheries disasters were declared. Since 2006, GSMFC has been responsible for the receipt and distribution of nearly \$277 million used in the Gulf states as they addressed the impacts of Hurricanes Katrina, Wilma, and Rita in 2005, and the *Deepwater Horizon* oil spill in 2010.

2.2.11 Gulf of Mexico Fishery Management Council (GMFMC)

The GMFMC is one of eight regional Fishery Management Councils established by the Fishery Conservation and Management Act of 1976. The council prepares fishery management plans for fishery resources from where state waters end out to the 200-mile limit of the Gulf of Mexico. These waters are also known as the Exclusive Economic Zone (EEZ). The Council consists of voting members from the NMFS, the five Gulf state marine resource management agencies, and nominees of the Gulf state governors. In addition, there are four nonvoting members representing the USCG, USFWS, Department of State, and the GSMFC. The GMFMC provides an advisory role in directing scientists on where to focus their research. Current priorities include research on species recovering from the *Deepwater Horizon* oil spill and long-term fisheries data.

2.2.12 U.S. Marine Mammal Commission (MMC)

The MMC is an independent agency of the U.S. government established under Title II of the Marine Mammal Protection Act (MMPA). The Commission provides independent oversight of all science, policy, and management actions of federal agencies affecting marine mammals and their ecosystems. The commission's main oil spill related roles are to oversee agencies charged with response, assessment, and restoration activities, and convene interagency working groups to coordinate those activities.

In 2014, the Commission released a Strategic Plan for 2015-2019. The plan centers on five strategic objectives: offshore energy, international, health and strandings, the Arctic, and fishery activities. The Commission focuses on marine mammals that are considered most vulnerable to human activities and the role marine mammals play in the economy.

The Commission administers a small annual grant program that supports projects aimed at meeting the conservation and protection goals of the MMPA. In addition, the Commission conducted an online survey of federally funded marine mammal research and maintains a data repository that provides information on what marine mammal research is being supported by federal agencies (e.g., which species, where, and at what cost). The survey helps to identify research gaps, highlighting areas of strength in federal research investment, and recommendations on needed actions and budget priorities.

2.2.13 National Academy of Sciences Gulf Research Program (GRP)

As part of the criminal settlement agreements following the *Deepwater Horizon* Oil Spill, the federal government asked the National Academy of Sciences (NAS) to establish a new program. The GRP was established in 2013 with \$500 million in criminal settlement funds entrusted to NAS as an endowment scheduled to end in 2043. The GRP works to advance and apply science, engineering and, public health knowledge to reduce the risk of future oil spill disasters and enables Gulf communities to prepare, mitigate, and recovery from

future events if they should occur. There are five GRP initiatives that are in various stages of development and implementation: offshore situation room, enhancing community resilience, understanding gulf ocean systems, the Gulf scholars' program, and the data fellowship program. As GRP grows, these initiatives will continue to evolve to meet new needs and challenges as they arise.

2.2.14 National Institute of Environmental Health Sciences (NIEHS)

NIEHS is one of 27 research institutes and centers that comprise the National Institutes of Health (NIH) of the Department of Health and Human Services (DHHS). The mission of the NIEHS is to reduce the burden of human illness and disability by understanding how the environment influences the development and progression of human disease. The NIEHS provides timely and responsive services. Such as the Gulf Long-Term Follow-up (GuLF) Study on the health of the workers and volunteers most directly involved in responding to the Deepwater Horizon oil spill. The GuLF Study is determining if oil spills and the exposure to crude oil and dispersants, affects physical and mental health. Between 2011 and 2013, about 33,000 cleanup workers were enrolled in the 10-year health study, making a significant contribution to their communities and to answering important public health questions. More than 11,000 of the participants completed home examinations, which included questionnaires and the collection of biological and environmental samples. The GuLF Study is currently tracking the health of participants by conducting follow-up telephone interviews that include detailed health questionnaires. The first follow-up occurred from 2013 - 2016 with more than 19,000 participants undergoing a phone interview and over 3,500 participants completing a comprehensive clinical exam.

2.2.15 U.S. National Response Team (NRT) - Science and Technology (S&T) Committee

The NRT is an organization of 15 Federal departments and agencies responsible for coordinating emergency preparedness and response to oil and hazardous substance pollution incidents. USEPA and USCG serve as Chair and Vice Chair, respectively. The NCP and the Code of Federal Regulations (40 CFR part 300) outline the role of the NRT and RRTs. Various federal statutes cite the NRT and RRTs including the Superfund Amendments and Reauthorization Act - Title III and the Hazardous Materials Transportation Act (HMTA).

The NRT's Science and Technology Committee provides a forum to fulfill the NRT's NCP delegated responsibilities in R&D. Specifically, NCP regulation 40 CFR 300.110(h)(6) lists as one of the NRT's responsibilities "Monitoring response-related research and development, testing, and evaluation activities of NRT agencies to enhance coordination, avoid duplication of effort, and facilitate research in support of response activities." Additionally, 40 CFR 300.110(g) states, "the NRT may consider and make

recommendations to appropriate agencies on ... necessary research, development, demonstration, and evaluation to improve response capabilities."

2.2.16 National Science Foundation (NSF)

NSF is an independent federal agency created by Congress in 1950 "to promote the progress of science; to advance the national health, prosperity, and welfare. NSF is the funding source for approximately 25% of all federally supported basic research conducted by U.S.'s colleges and universities with an annual budget of \$8.3 billion (FY 2020). It is the only federal agency that supports all fields of fundamental science and engineering, except for medical sciences. In addition to funding traditional topics, NSF also supports "high-risk, high pay-off" ideas to keep the U.S. at the leading edge of discovery. NSF issues limited-term grants to fund specific research proposals judged to be the most promising by a rigorous and objective merit-review system. Currently, they issue about 12,000 new awards per year, with an average duration of three years. NSF is divided into seven directorates, each has applications to oil pollution research: Biological Sciences, Computer and Information Science and Engineering, Engineering, Geosciences, Mathematical and Physical Sciences, Social, Behavioral and Economic Sciences, and Education and Human Resources. NSF also has a Rapid Response Research (RAPID) mechanism that enables research on unanticipated events, which funded more than 60 awards totaling nearly \$7 million during the *Deepwater Horizon* oil spill.

2.2.17 North American Wetlands Conservation Act (NAWCA) Gulf of Mexico Funds

The NAWCA through USFWS provides matching grants from the North American Wetlands Conservation Fund to organizations and individuals who have developed partnerships to carry out conservation projects in the U.S., Canada, and Mexico for the benefit of wetlands- associated migratory birds and other wildlife. As part of the *Deepwater Horizon* criminal settlement agreement, BP paid \$100 million to the Fund for the purpose of wetlands restoration and conservation located in states bordering the Gulf of Mexico or otherwise designed to benefit migratory bird species and other wildlife affected by the spill. The projects include research to monitor and evaluate restoration success.

2.3 Federal Research Laboratories and Testing Facilities

Several federal facilities provide opportunities for oil pollution research.

2.3.1 Ohmsett

Ohmsett, located at the Naval Weapons Station Earle Waterfront in Leonardo, NJ, is managed by BSEE. The facility includes an above ground concrete test tank that is one of the largest of its kind, measuring 666 ft. long by 66 ft. wide by 8 ft. The tank holds with 2.6 million gallons of saltwater. The Ohmsett test tank allows testing of full-scale oil pollution response equipment. The tank includes a wave generator that creates realistic sea environments, while state-of-the-art data collection and video systems record test results.

Government agencies, academia, public and private companies use Ohmsett as a research center to: test oil spill containment/clean-up equipment and techniques, test new designs in response equipment, evaluate acquisition options, validate research findings, and conduct training with actual oil spill response technologies.

2.3.2 USCG Research, Development, Test and Evaluation (RDT&E)

The USCG RDT&E program comprises the Office of RDT&E in Washington, D.C., and the RDC at New London, CT. The RDC is the USCG's sole facility performing RDT&E experimentation and demonstrations. It is responsible for evaluating the feasibility and affordability of mission execution solutions and providing operational and risk-management analysis at all stages of the acquisition process.

At any given time, the RDT&E program is working on more than 80 projects that support USCG requirements across all mission areas. The program also provides USCG leadership with the knowledge necessary for making strategic decisions. The RDT&E program leverages partnerships with academia and other government agencies. It also leverages Cooperative Research and Development Agreements (CRADAs) under the Technology Transfer Act to work with private industry to develop solutions to current and future technological challenges.

2.3.3 USCG National Center of Expertise (NCOE) for the Great Lakes

The Great Lakes region (Coast Guard District 9, D9) is a uniquely challenging environment for oil-spill preparedness and response. This vast, interconnected freshwater environment of rivers, lakes, and connecting channels experiences changing circulation patterns, severe weather, and seasonal, but varying ice-cover. The Great Lakes are a key environmental and economic resource for much of the nation, which increases the criticality of effective oil-spill response in the region. The Great Lakes region has pipelines,

railways, refineries, barge, and tanker traffic that transport the full scope of petroleum products (e.g., crude oils, bitumen, asphalt, gasoline, kerosene, other refined products) increasing the risk of damage from a spill and make response more challenging. The fact that four of the lakes straddle the U.S.- Canada boundary also means that any major response requires binational coordination. For all these reasons, Congress mandated that the Coast Guard establish the GL NCOE in 2018 (Public Law No: 115-282).

The Great Lakes NCOE will examine the impacts of oil spills in freshwater environments and help develop effective responses. It will focus on identifying gaps in Great Lakes oil spill research, monitoring, and assessing the current state of knowledge, conducting research, development, testing, and evaluation of freshwater oil spill response equipment, training first responders, and collaborating with the academic and private sector. The USCG is currently deciding on a site location and planning the development of the NCOE.

2.3.4 USCG Marine Safety Laboratory

The USCG MSL located in New London, CT provides forensic oil analysis and expert testimony in support of the oil pollution law enforcement efforts for marine investigators, districts, hearing officers, the NPFC, Department of Justice, and other federal agencies. The laboratory is the USCG's sole facility for performing forensic oil analysis.

2.3.5 U.S. EPA National Risk Management Research Laboratory (NRMRL)

NRMRL in Cincinnati, OH is USEPA's premier laboratory for risk management research and aims to advance scientific and engineering solutions to manage current and future environmental risks. NRMRL's research supports efforts to improve air quality, manage chemical risks, clean up hazardous waste sites, and protect the nation's waters. It conducts research at the basic bench and pilot-scale levels, exploring innovative solutions to pollution problems. The laboratory determines what environmental risks exist and how to manage those risks in a way best suited to protect human health and the environment.

2.3.6 USGS National Crude Oil Spill Fate and Natural Attenuation Research Site

The Minnesota National Crude Oil Spill Fate and Natural Attenuation Site located near Bemidji, MN, originated from an oil spill that occurred in 1979 when a pipeline transporting crude oil ruptured and released 10,000 bbl of crude petroleum to the land surface and shallow subsurface. In 1983, research began at the site through the support of the USGS' Toxic Substances Hydrology Program. Continuing USGS support has allowed hundreds of scientists from across the globe to visit this "underground observatory" and study the effects of a terrestrial crude oil spill including the physical, chemical, and

biological processes driving the degradation and transport of crude petroleum. Research from the site has been included in more than 200 scientific papers.

In 2008 and 2009, the Minnesota Pollution Control Agency, Enbridge Energy LLC, the USGS and Beltrami County created several agreements to formally establish the "National Crude Oil Spill Research Site in Bemidji, MN." The objective of these agreements was to create a self-sustaining research facility that brings academic researchers and practitioners (e.g., consultants, petroleum and pipeline industry representatives and pollution control officials) together thereby linking novel ideas to practical, on-the-ground applications.

2.3.7 USACE Research and Development Center (ERDC)

As discussed in Section 2.1.2.10, the USACE's ERDC includes seven laboratories located in four geographic locations, provides a broad array of services ranging from basic research to test and evaluation. ERDC capabilities to support oil spill efforts focus on; Emergency Response/Mitigation, activities that enhance the ability to conduct emergency response and mitigation; Remediation, activities designed to support tasks such as active intervention to ameliorate the oil contamination; and Recovery/Long Term Monitoring/Assessment activities supporting the monitoring and assessment of long-term environmental impacts associated with the spill.

USACE CRREL, located in Hanover, NH, aims to solve interdisciplinary and strategically important problems by advancing and applying science and engineering to complex environments, materials and processes in all seasons and climates, with unique core competencies related to the Earth's cold regions. CRREL maintains several unique and specialized research facilities at its Hanover location, including: 26 low-temperature research cold rooms; a refrigerated Ice Engineering Facility comprised of a 12,800 sq. ft. research area, a 3,600 sq. ft. by 8 ft. deep test basin, and a 120 ft. long water flume with tilting bed; a 1,320 sq. ft. by 7 ft. deep outdoor Geophysical Research Facility; a 40 ft. working length portable wave tank that can be located indoors within a cold facility for year round cold research or outdoors to support *in situ* burn tests; and a 29,000 sq. ft. environmentally controlled Frost Effects Research Facility.

CRREL also maintains a research permafrost tunnel in Fox, AK a 135- acre permafrost research site near Fairbanks, AK, and has project offices in Anchorage and Fairbanks. CRREL works with partners from industry, government agencies and educational institutions to develop scientific tools that can aid in effective oil spill response and provides unique facilities and cold region expertise to stakeholders to create effective spill response techniques for ice covered environments.

2.3.8 Hollings Marine Laboratory (HML)

The Hollings Marine Laboratory, located in Charleston, SC, was established as a joint facility combining partners from NOAA, NIST, the Medical University of South Carolina, the College of Charleston, and the South Carolina Department of Natural Resources. The laboratory is operated by NOAA NOS and houses NIST's Environmental Specimen Bank and environmental chemistry laboratories. Immediately after the *Deepwater Horizon* oil spill, the co-location of NOAA and NIST personnel was instrumental in planning and mounting NOAA's archiving of sample, monitoring protected species, and evaluating the quality of chemistry data produced by different laboratories. Oil spill related research continues at the HML with projects on biomarkers of oil exposure in protected species and effects of dispersants on marine organisms and humans.

2.3.9 U.S. Naval Research Laboratory (NRL) Detachments

The NRL detachment located at Stennis Space Center, in Mississippi, focuses on marine geosciences, oceanography, and underwater acoustics. The Oceanography Division and Marine Geosciences Division conduct studies applicable to oil pollution research.

The Oceanography Division is known for its combination of theoretical, numerical, and experimental approaches to oceanographic problems. It numerically models the ocean on the world's most powerful supercomputers and operates several highly sophisticated graphics systems to visualize ocean model results. The division maintains two satellite receiving systems, a computer network with automated processing capabilities for ocean color and advanced optical instrumentation and calibration facilities.

The Marine Geosciences Division conducts a broadly-based, program of scientific research and advanced technology development. This multidisciplinary program is directed towards maritime and other national applications of geosciences, geospatial information, and related technologies. Research includes investigations of basic processes within ocean basins and littoral regions. The division develops models, sensors, techniques, and systems to enhance Navy and Marine Corps systems, plans, and operations.

NRL's Chesapeake Bay Detachment (CBD) conducts research and technology development in radar, electronic warfare, optical devices, materials, communications, and fire. Oil pollution research conducted at NRL focuses on testing and improving *in-situ* burn (ISB) capabilities.

2.3.10 Pacific Northwest National Laboratory (PNNL)

The PNNL's Marine Sciences Laboratory (MSL), located in Sequim, WA on the Strait of Juan de Fuca, provides a platform for marine and freshwater ecological research, instrument and method development, and biotechnology research. The laboratory has

regional access to oceans and rivers that have experienced human impacts ranging from the uninhabited and protected coastlines of Olympic National Park to heavily developed shores around Seattle and Tacoma. The Marine Research Operations' Wet Laboratory performs innovative, water-oriented research. A variety of indoor and outdoor tanks provide capacity for bench-scale tests through large-scale outdoor mesocosm systems, including for studies using aquatic plants and animals.

2.4 Coastal and Ocean Research Vessels

2.4.1 USCG Vessels

USCG operational polar fleet includes one 399-ft heavy icebreaker (Coast Guard Cutter Polar Star, commissioned in 1976) and one 420-ft medium icebreaker (Coast Guard Cutter Healy, commissioned in 2000) and several other ice-capable tugs and tenders. These cutters are designed for open-water icebreaking. The first polar security cutter (PSC) is under design and is anticipated to be completed in 2024. PSCs will ensure continued access to polar regions and support the nation's economic, commercial, maritime, and national security needs.

2.4.2 USEPA Vessels

The USEPA operates two ships that monitor and assess impacts from ecological disturbances and ocean-based human activities on the ocean, Great Lakes, and coastal waters. USEPA's Ocean Survey Vessel (OSV) *Bold* operates under the statutory requirement to monitor the deposition of dredged materials under the Marine Protection, Research, and Sanctuaries Act of 1972. This Act regulates intentional ocean disposal of materials, authorizes any related research, and provides for the designation and regulation of marine sanctuaries. OSV *Bold* is equipped with state-of-the-art sampling, mapping, and analysis equipment and operates in the Atlantic and Pacific Oceans and the Caribbean Sea and monitors water quality, effects of dredged material, coral reef health, and other special assessments.

USEPA's Great Lakes National Program Office, based in Chicago, IL, operates R/V *Lake Guardian*, which conducts monitoring programs that sample water, aquatic life, sediments, and air to assess the health of the Great Lakes ecosystem.

2.4.3 MARAD Vessels

MARAD operates the National Defense Reserve Fleet (NDRF) of 100 ships that are available for use during oil spill exercises and education or training events and can provide housing during spill responses. The NDRF is available to support emergency shipping

operations during war and national emergencies. The fleet has anchorages in Fort Eustis, VA; Beaumont, TX; Suisun Bay in Benicia, CA; and at designated port facility berths.

2.4.4 NOAA Vessels

NOAA operates a wide assortment of hydrographic survey, oceanographic research, and fisheries survey vessels. NOAA Ships are operated by NOAA's Office of Marine and Aviation Operations (OMAO) through Marine Operations Centers in the Atlantic, Pacific, and Pacific Islands that manage nine, five, and two ships, respectively.

NOAA operates the nation's largest fleet of federal research ships, ranging from large oceanographic research vessels capable of exploring the world's deepest ocean, to smaller ships and boats with research and operational missions. The fleet supports a wide range of marine activities including fisheries research, nautical charting, and ocean and climate studies. NOAA line offices operate small boats located around the coasts and Great Lakes in support of NOAA's science, service, and stewardship missions, including research vessels capable of extended overnight operations.

NOAA OMAO's aircraft operate throughout the world providing a wide range of capabilities including hurricane reconnaissance and research, marine mammal and fisheries assessment, and coastal mapping.

2.5 Oil Spill Field Research

Federal oil pollution research is not limited to research facilities and laboratories. Oil spills can provide opportunities for federal agencies to conduct research on the fate, effects, and physical and chemical behavior of the spilled oil and the response of the natural environment. NOAA and USGS have ongoing research projects to study the long-term fate and effects of the *Exxon Valdez* oil spill. The *Deepwater Horizon* oil spill also provides many opportunities to study both the near-term and long-term effects of the spill and response. The Santa Barbara oil seeps, other natural seeps, and ongoing leaks from shipwrecks or damaged structures have been used for oil spill research.

Intentional releases have been used by many countries, most notably Norway, to demonstrate the effectiveness of spill control equipment or processes. Under controlled circumstances, these releases may provide an opportunity to conduct tests under actual spill conditions.

3. Non-Federal Oil Pollution Research Entities

Consistent with the mandates of OPA 90, ICCOPR cooperates with research programs of state governments, industry, academia, non-governmental organizations (NGOs), and other nations. The cooperation of federal and non-federal entities provides a community

approach to oil pollution research. The following sections describe non-federal entities that conduct or sponsor oil pollution research.

3.1 State Organizations

Several coastal states have established oil pollution research programs. These programs are in states affected by previous oil spills or where there are active oil exploration and production activities. Shale oil production has prompted some states to study the risks of hydraulic fracturing and transporting oil by rail and pipeline. This section describes state research programs.

3.1.1 Alaska Department of Environmental Conservation (ADEC)

Judgments entered in the criminal cases for the *Exxon Valdez* oil spill resulted in the appropriation of funds to the State of Alaska to enhance the ability of the state and industry to respond to oil spills. A total of \$2.5 million was made available to ADEC for projects under this program. The funds are used for research programs directed toward the prevention, containment, cleanup, and amelioration of oil spills in Alaska. In cooperation with other stakeholders, ADEC has developed a list of R&D projects dealing with such subjects as cleanup technology, non-mechanical response techniques, the fate and effects of spilled oil, oil spill contingency planning and preparedness, spill response training, incident-management systems, and spill prevention. Alaskan oil spill response cooperatives, private consultants, universities, and other state and federal agencies have conducted research under the program. California Office of Spill Prevention and Response (CAOSPR)

As a prevention and response organization, CAOSPR has the Department of Fish and Wildlife's public trustee and custodial responsibilities for protecting, managing, and restoring California's fish, wildlife, and plants. It is one of the few state agencies in the nation with response and public trustee authority for wildlife and habitats. This joint mandate ensures that prevention, preparedness, restoration, and response will provide the best protection for California's natural resources.

In 2014, California expanded CAOSPR's program to cover all state surface waters at risk of oil spills from any source, including pipelines, production facilities, and railroad shipments. This expansion provided critical administrative funding for industry preparedness, spill response, and continued coordination with local, state, and federal governments along with industry and NGOs.

Every two years, CAOSPR and Chevron host an Oil Spill Response Technology Workshop to expand responders' understanding of current and emerging technologies and help them achieve the best available protection for California waters. Representatives from all levels of government, industry, and NGOs participate in the biennial workshops.

3.1.3 Florida

The Florida Fish and Wildlife Research Institute's work includes assessment and restoration of ecosystems and studies of freshwater and marine fisheries, aquatic and terrestrial wildlife, imperiled species, and red tides. The institute develops the scientific information required to analyze and disseminate research products and engages in outreach activities to complement all programs.

The Florida Marine Spill Analysis System (FMSAS) is a powerful geographic information system (GIS) application that allows users to conduct oil spill planning activities and manage response and mitigation efforts during spill. From simple notes on nautical charts to specialized maps showing the location of sensitive resources or the location of an oil slick, many of the essential information components of planning and response actions require geospatial data. The FMSAS is designed to address five aspects of oil spill management: contingency planning; on-scene spill tracking and "Resources at Risk" (RAR) analysis; long-term monitoring; damage assessment; and general oil spill data management.

3.1.4 Pacific States/British Columbia Oil Spill Task Force

In 1989, following the *Nestucca* and *Exxon Valdez* oil spills, the Governors of Alaska, Washington, Oregon, and California, and the Premier of British Columbia, signed a Memorandum of Agreement that authorized the Pacific States/British Columbia Oil Spill Task Force (PSBCOSTF). These events highlighted the U.S. and Canada's common concerns regarding oil spill risks and the need for cooperation across the shared borders. In June 2001, a revised Memorandum of Cooperation was adopted to include the State of Hawaii and expand the focus to oil spill preparedness and prevention in the 21st century.

Now in its third decade, the task force provides a forum where its members can work with stakeholders from the Western US and Canada to implement regional initiatives that protect 56,660 miles of coastline from Alaska to California and the Hawaiian archipelago.

3.1.5 Texas General Land Office (TXGLO)

TXGLO is a national leader in oil spill research. The TXGLO R&D program has funded work on oil dispersants, shoreline cleaners, bioremediation, and high frequency radar. The R&D program focuses on response technology and alternative methods for removing oil from coastal waters.

Over the years, the TXGLO has coordinated with other state agencies, Texas' higher education institutions, and industry to establish viable research projects for oil spill prevention and response. Projects studied preventive technologies, spill detection, environmental data collection, chemical countermeasures, recovered materials management, and *in situ* burning.

3.1.6 Washington Department of Ecology (WADOE)

WADOE has program offices for oil pollution prevention, preparedness, response, resource damage assessment and recovery. The department conducts studies on the risks of oil transportation through the state and provides guidance to industry and the public on oil pollution issues. WADOE manages a Coastal Protection Fund (CPF) that collects monies from oil and hazardous materials spill damage assessments and penalties. CPF money funds projects to: restore or enhance public natural resources; investigate long-term effects of oil spills; and develop and implement aquatic land GIS. Funds may also be allocated for R&D on the causes, effects, and removal of pollution caused by the discharge of oil.

3.2 Industry

The oil industry plays an important part in oil pollution research. Industry approaches to exploration, production, transportation, and spill prevention evolve as new techniques are identified and new resources are found. Industry has several research programs to improve their practice to prevent oil spills and better respond to spills when they occur.

3.2.1 American Petroleum Institute (API) Joint Industry Task Force (JITF)

In the wake of the *Deepwater Horizon* oil spill of 2010, the API launched four JITFs to critically assess capabilities and performance. Each JITF used subject matter experts to identify best practices in offshore drilling operations and oil spill response. The identified best practices were shared across the industry and response community with the goal of ensuring environmental protection through enhanced safety.

The Oil Spill Preparedness and Response JITF examined industry's ability to respond to a "Spill of National Significance (SONS)" and the response to the *Deepwater Horizon* oil spill. This program covered: spill response planning, oils sensing and tracking, dispersants, *in situ* burning, mechanical recovery, shoreline protection, and alternate response technologies. All formal work on the JITFs has been completed and has resulted in numerous publications in theses topic areas.

3.2.2 American Salvage Association (ASA)

The ASA was created in 2000 for professional salvors dedicated to improving marine casualty response in North American coastal and inland waters. The ASA promotes cooperation among its members and works with federal and state agencies to identify ways to improve salvage and firefighting response. ASA encourages research to identify risks from sunken vessels and uses its members' experience to identify areas for additional research or technology development.

3.2.3 Arctic Oil Spill Response (OSR) Joint Industry Program (JIP)

The Arctic OSR JIP was a collaboration of nine international oil and gas companies (BP, Chevron, ConocoPhillips, Eni, ExxonMobil, North Caspian Operating Company, Shell, Statoil, and Total) to advance oil spill response capabilities. The JIP was initiated in 2012 under the International Association of Oil and Gas Producers (IOGP) and was completed in 2017. The JIP further improved Arctic oil spill response capabilities and provided a way to share knowledge among the participants and a broad range of stakeholders. The specific objectives of the JIP were to: improve Arctic oil spill response capabilities in dispersants, ISB, mechanical recovery, environmental effects, trajectory modeling, and remote sensing; develop a knowledge base to better assess the net environmental benefits of different response options; demonstrate the viability of existing oil spill response technologies in the Arctic and determine their operating boundaries; develop new oil spill response technologies for the Arctic; and to disseminate information on best practices for Arctic response.

3.2.4 Association of Petroleum Industry Co-op Managers (APICOM)

APICOM, founded in 1972, is an association of unaffiliated petroleum industry oil spill cooperative managers. APICOM exchanges information related to the management of an oil spill response cooperative. It also serves as a forum for the exchange of ideas related to oil spill response technologies, operations, regulations, and other issues of common interest to its members.

3.2.5 Industry Technical Advisory Committee (ITAC)

ITAC includes members from the oil spill response community that have oil pollution preparedness and response as their principal goal. ITAC acts as a focal point for technical issues and as a forum for exchanging information on response operations, technology, and training, as well as preparedness.

3.2.6 International Petroleum Industry Environmental Conservation Association (IPIECA)

IPIECA is the global oil and gas industry association that focuses on environmental and social issues. It develops, shares, and promotes good practices and knowledge to help the industry improve its environmental and social performance. It is the industry's principal channel of communication with the United Nations.

IPIECA's Oil Spill Working Group (OSWG) was established in 1987 and serves as a key international industry forum to help improve oil spill contingency planning and response around the world. It enables members to exchange information and best practices; supports industry and government cooperation at all levels; encourages ratification and

implementation of relevant international conventions; promotes 'Net Environmental Benefit Analysis' and the 'Tiered Response' approach to designing response strategies; and develops and communicates the industry's views and activities to external audiences.

3.2.7 International Spill Control Organization (ISCO)

ISCO is a not-for-profit organization established in London in 1984 with membership in 50 countries around the world. ISCO raises worldwide preparedness and co-operation in response to oil and chemical spills, promotes technical development and professional competency, and provides a focus for making the knowledge and experience of spill control professionals available to IMO, the United Nations Environment Program (UNEP), European Commission (EC), and other organizations. ISCO provides organizations with information on experiences, problems solved, and lessons learned by spill responders. It also keeps the spill response community informed of new developments and news through their website and newsletter.

3.2.8 International Tanker Owners Pollution Federation (ITOPF)

ITOPF is a not-for-profit organization established on behalf of the world's ship owners and their insurers to promote effective response to marine spills of oil, chemicals, and other hazardous substances. ITOPF provides a range of technical services including emergency response, advice on clean up techniques, pollution damage assessment, assistance with spill response planning, and training. It is a source of objective technical expertise on accidental spills of oil and chemicals from ships and as a source of comprehensive information on marine pollution. ITOPF invests in R&D to help fulfill its mission of promoting effective response to marine spills.

3.2.9 Petroleum Environment Research Forum (PERF)

PERF is a research and development joint venture, formed to provide a stimulus to and forum for the collection, exchange, and analysis of research information relating to the development of technology for health, environment and safety, waste reduction and system security in the petroleum industry. PERF is a non-profit organization comprised of member corporations in the petroleum industry. PERF does not participate in research projects, but provides a forum for members to collect, exchange, and study information relating to practical and theoretical science and technology. It provides a mechanism to establish joint research projects in the field.

3.2.10 Pipeline Research Council International (PRCI)

The PRCI was established in 1952 as the Pipeline Research Committee of the American Gas Association to address the problem of long-running brittle fractures in natural gas transmission pipelines. In substantially solving that problem within two years, the

committee demonstrated the benefit of industry collaboration and leveraging voluntary industry funding. The mission of PRCI is to be the global leader in collaborative energy pipeline research that provides safe, reliable, environmentally conscious, and efficient means of energy delivery. PRCI's goal is to improve current inspection and integrity assessment technologies and promote the development of new technologies for pipeline integrity management. Some of PRCI's recent research has addressed: corrosion (location and assessment), mechanical damage (location and assessment), Right of Way (ROW) monitoring, growth of construction defects, compressor and pump station safety, and monitoring.

3.2.11 Spill Control Association of America (SCAA)

SCAA, organized in 1973, promotes the interests of all groups within the spill response community. It represents spill response contractors, manufacturers, distributors, consultants, instructors, government, training institutions, and corporations working in the industry. SCAA partners with the USCG and APICOM on marine safety and environmental protection, to improve the effectiveness of spill response and promote sound risk management among private and governmental response organizations.

3.3 Independent Research Interests

Several independent organizations conduct or manage oil pollution research programs. These include NGOs, non-profit organizations, and committees with a mix of memberships including citizens, industry, and government organizations.

3.3.1 Cook Inlet Regional Citizen's Advisory Committee (CIRCAC)

OPA 90 established CIRCAC to create an avenue for public participation in the oversight of the Cook Inlet, AK oil industry. Since its inception, CIRCAC has formed environmental monitoring and oil spill prevention programs to promote safe production and transportation of oil. These programs focus on the efficacy, fate, transport, and effects of oil response methods likely to be used Cook Inlet on oil spills. It monitors the biological and chemical environment in Cook Inlet and nearby areas to detect effects of oil extraction operations. CIRCAC also has a Coastal Habitat Mapping Program to assess coastal habitats with an oil spill prevention and response tool that incorporates habitat data.

3.3.2 Gulf of Mexico Alliance (GOMA)

The Gulf state governors established the GOMA in 2004 in response to the U.S. President's Ocean Action Plan. GOMA's mission is to enhance the ecological and economic health of the Gulf region by encouraging collaboration among government agencies, businesses, education providers, and NGOs. It is a state-led network of partners working together on

projects related to the priority issues identified by the governors. GOMA's structure allows federal and state agency partners to focus funding priorities on the needs of the Gulf. It provides a forum to share knowledge, expertise, and collaborate to reduce duplication of efforts.

3.3.3 Gulf of Mexico Research Initiative (GoMRI)

On May 24, 2010, shortly after the *Deepwater Horizon* oil spill, BP announced a \$500 million commitment to fund GoMRI, a 10-year independent research program designed to study the effects of the oil spill and its associated response on the environment and public health in the Gulf of Mexico. GoMRI concluded in 2020. During its operation, it awarded funds for scientists to investigate the impacts of the oil, dispersed oil, and dispersants on the ecosystems of the Gulf of Mexico and affected coastal states in a broad context of improving fundamental understanding of the dynamics of such events and their environmental stresses and public health implications.

As directed by an independent Research Board, GoMRI issued grants for independent scientific research conducted at academic institutions, primarily those located in U.S. Gulf Coast states. The funds were distributed, using a peer review process. Researchers were required to publish their results in peer- reviewed scientific journals with no requirement for BP approval. This work resulted in more than 1,400 peer-reviewed publications.

The goal of GoMRI was to improve society's ability to understand, respond to and mitigate the impacts of petroleum pollution and related stressors of the marine and coastal ecosystems, with an emphasis on conditions found in the Gulf of Mexico. To document and exploit scientific achievements and advances, GoMRI underwent a Synthesis and Legacy (S&L) effort with the idea that synthesis will lead to new understanding and improved practices. A S&L Committee was established and subsequently identified eight core areas of focus and a set of guiding principles to maintain consistently through the process. In total, it is anticipated that nearly 50 unique products will result from the GoMRI synthesis effort culminating in the GoMRI Special Issue in Oceanography anticipated Spring 2021.

3.3.4 National Fish and Wildlife Federation (NFWF)

Congress created NFWF in 1984. It serves as a non-profit to aid in the protection and restoration of fish and wildlife and their habitats. The BP and Transocean Settlement Agreements with the U.S. established NFWF's GEBF to support projects that remedy harm to natural resources (e.g., habitats, species) where there has been injury to, or destruction or loss of use of resources resulting from the *Deepwater Horizon* oil spill. To date, the GEBF has supported 182 projects worth nearly \$1.5 billion. These projects compliment other conservation investments worth more the \$850 million, creating a total impact of more than \$2.3 billion. Awards have been invested in projects that restore and maintain

the ecological functions of landscape-scale coastal habitats, the ecological integrity of priority coastal bays and estuaries, ensure long term viability and resilience of habitats, and protect living resources.

3.3.5 The Native Village of Eyak

The Native Village of Eyak is a federally recognized self-governing Tribe in Alaska that provides services within the Tribe's use area: Prince William Sound, the Copper River, and the Gulf of Alaska. The Native Village of Eyak's Department of Environment & Natural Resources has capacity to mobilize and conduct research projects using imaging sonar, ground and ice penetrating radar, drone services, and environmental monitoring including analysis of contamination, resource assessments, water chemistry monitoring, and water quality monitoring.

3.3.6 Ocean Energy Safety Institute (OESI)

OESI was established under a BSEE sponsorship to facilitate research, development, and training of federal workers to remain current on state-of-the-art technology associated with oil and gas development. It provides recommendations and technical assistance on the determination of Best Available and Safest Technology (BAST), and implementation of operational improvements in the areas of offshore drilling safety and environmental protection, blowout containment and oil spill response. The OESI is a collaborative initiative involving government, academia, and scientific experts.

The Texas A&M Engineering Experiment Station's (TEES) Mary Kay O'Connor Process Safety Center manages the OESI, in partnership with the University of Texas at Austin and the University of Houston. The OESI provides a forum for dialogue, shared learning and cooperative research among academia, government, industry, and other NGOs, in offshore energy-related technologies and activities that ensure safe and environmentally responsible offshore operations.

OESI has developed a program of research, technical assistance, and education that serves as a center of expertise in offshore oil and gas exploration, development, and production technology, including technology specific to deep water and Arctic exploration and development.

It provides recommendations and technical assistance to BSEE and BOEM related to emerging technologies and the determination of BAST, and environmentally sound oil and gas development practices on the OCS. OESI provides assistance related to geological and geophysical sciences on the technical challenges of exploration and development, such as reservoir characteristics, geohazards, and worst-case discharge analyses.

OESI develops and maintains a domestic and international equipment failure reporting system and database of critical equipment failures related to control of wells that allows

the institute to identify reliability issues and industry trends. This system engages users and manufacturers of the equipment. OESI engages employees of federal agencies to participate in research and training to remain current on state-of-the-art technology associated with offshore oil and gas development and promote collaboration among the agencies, industry, standards organizations, academia, and NAS.

3.3.7 Oil Spill Recovery Institute (OSRI)

OPA 90 established OSRI in response to the 1989 Exxon Valdez oil spill. The Prince William Sound Science Center, a non-profit research and education organization in Cordova, AK, administers and houses OSRI. Congress mandated that OSRI: 1) identify and develop the best available techniques, equipment and materials for dealing with oil spills in the Arctic and sub-Arctic marine environment; 2) complement federal and state damage assessment efforts and determine, document, assess and understand the long-range effects of Arctic and sub-Arctic oil spills on the natural resources of Prince William Sound; and 3) understand and document the effects to the environment, the economy and the lifestyle and well-being of the people who are dependent on those resources. Subsequent legislation has provided OSRI with a funding mechanism to assure the research continues as long as oil exploration and development occurs in Alaska.

OSRI's 2021-2025 Research Plan outlines its four main programs to categorize research efforts:

- The Understand Program seeks to attain an interdisciplinary understanding of Arctic and Subarctic marine environments as they pertain to: baseline data; the source, transport, fate and effects of spilled oil; damage assessment; and the recovery following a spill.
- The **Respond Program** enhances oil spill response and mitigation capabilities in Arctic and Subarctic marine environments.
- The **Inform Program's** goal is to share information and educate the public on the issues of oil spill prevention, response, and effects through workshops, conferences, education, and outreach.
- Through its **Partner Program** OSRI shares funding, facilities, knowledge, and experience with other organizations.

3.3.8 Pew Charitable Trusts (PCT) Arctic Science Program

The PCT Arctic Science Program engages in numerous scientific activities to support conservation campaigns throughout the Arctic. These efforts include original fieldwork, analyses of existing data, and the sharing of scientific findings with a range of audiences.

Scientists provide expertise on marine conservation-related issues to the U.S., Canada, Greenland, and other Arctic nations.

3.3.9 Prince William Sound Regional Citizen's Advisory Committee (PWSRCAC)

OPA 90 established the PWSRCAC to promote partnership and cooperation among local citizens, industry, tribes, and government. PWSRCAC works to reduce pollution from crude oil transportation in Prince William Sounds and the Gulf of Alaska. It retains researchers to study oil transportation safety and the environmental effects of the Valdez Marine Terminal and tankers. PWSRCAC has five primary research areas: environmental monitoring, oil spill prevention planning, oil spill response operations, terminal operations, and maritime operations.

3.3.10 Ship Structure Committee

Since its inception in 1943, the Ship Structure Committee has sponsored and coordinated R&D projects to improve ship design, construction, operation, inspection, maintenance, and repair methodologies. The Committee's mission is to: enhance the safety of life at sea, promote technology and education advances in marine transportation, and protect the marine environment. This is done through advocating, participating in, and supporting cooperative R&D in structural design, life cycle risk management of marine structures, and production technologies. The committee includes representatives from the USCG, Navy, MARAD, American Bureau of Shipping, Transport Canada, Defense Research and Development Canada Atlantic, and the Society of Naval Architects and Engineers.

3.3.11 World Wildlife Foundation (WWF) Arctic Program

WWF is an NGO that focuses on conservation efforts on climate, food, forests, freshwater, oceans, and wildlife. WWF's Arctic Program was established in 1992 and has an office in every Arctic country other than Iceland. It is the only circumpolar environmental NGO present at the Arctic Council, where it holds observer status. The Arctic Program focuses on conservation efforts for critical Arctic species and their habitats, Arctic marine governance, climate research and communication, responsible industry, and developing a conservation strategy in the Arctic.

3.4 Academia

Extensive oil pollution research is conducted at academic institutions, either individually or as part of university consortia. These entities conduct and oversee basic and applied research to address oil pollution issues.

3.4.1 Arctic Domain Awareness Center (ADAC)

Hosted by the University of Alaska, ADAC is a USDHS Center of Excellence that develops and transitions technology solutions, innovative products, and educational programs to improve situational awareness and crisis response capabilities related to emerging maritime challenges posed by the Arctic environment. Launched in 2014, ADAC has expertise in marine robotics and unmanned vehicles, Arctic communication technologies, Arctic geophysical and maritime focused engineering, and environmental security. It has created unique long range autonomous underwater vehicles (AUVs) to aid in oil spill sensing and 3D mapping under the Arctic Ocean icepack. It has developed models for Arctic oil spills, ocean currents and sea ice that provide decision-support for Arctic disaster response, search and rescue, and humanitarian assistance. ADAC also created the Ice Conditions Index (ICECON), which forecasts up to 120 hours into the future using data from circulation and ice models developed by NOAA.

3.4.2 Florida RESTORE Act Center of Excellence Program (FLRACEP)

FLRACEP was established in 2010 as part of the RESTORE Act after the *Deepwater Horizon* oil spill, as a Florida Center of Excellence. Housed at the Florida Institute of Oceanography (FIO), FLRACEP focuses on coastal fisheries, wildlife, and ecosystem research/monitoring in the Gulf Coast region and comprehensive observation, monitoring, and mapping of the Gulf of Mexico. The program funds several projects through a state-overseen request for proposal (RFP) process.

3.4.3 Gulf of Mexico Research Consortia

Several university research consortia have been created to study the effects of the *Deepwater Horizon* oil spill. These consortia bring together researchers from universities, research institutes and other academic entities to collaborate on scientific studies in the Gulf of Mexico. Consortia activities combine research with scientific knowledge of the ecosystems of the Gulf of Mexico to advance the understanding of interactions that occurred and continue to occur among the marine and coastal ecosystems, and contaminants related to the spill.

GoMRI (see Section 3.3.3) provided funding for these consortia or their individual studies. GoMRI has funded multiple rounds of multi-year funding to 17 research consortia. These consortia played a critical role in addressing the GoMRI research themes. Consortia were comprised of four or more research institutions from the Gulf region, the U.S., and the international science community. GoMRI emphasized: interdisciplinary science and technology involving experts in physical, chemical, geological, and biological oceanography; marine biology; coastal and reef ecosystems, fisheries, and wildlife ecology; public health; and associated development of physical, chemical, and biological instrumentation, advanced modeling, and informatics. The activities combine research

with scientific knowledge of the ecosystems of the Gulf of Mexico to advance the understanding of interactions that occurred and continue to occur among the marine and coastal ecosystems, oil, and dispersants produced by the oil spill.

The Alabama Center for Ecological Resilience (ACER) studies the role biological diversity (genetic, taxonomic, and functional) plays in determining the resilience of northern Gulf of Mexico ecosystems to impacts of oiling and dispersants. ACER investigates resilience across many groups of organisms and at several organizational scales to help predict the impacts of different forms of disturbance on critical coastal ecosystems.

The Aggregation and Degradation of Dispersants and Oil by Microbial Exopolymers consortium (ADDOMEx) investigates the impacts of spilled oil and dispersants on microbes that produce extracellular polymeric substances. When extracellular polymeric substances and oil combine, they ultimately sink back to the seafloor. As dispersants can enhance or impede microbial activity depending on environmental conditions, ADDOMEx research may inform clean-up efforts after future oil spills.

The Consortium for Advanced Research on Marine Mammal Health Assessment (CARMMHA) investigates the effects of oil exposure on Gulf of Mexico marine mammals, including dolphins. This is a new consortium funded by GoMRI started in 2018.

The Consortium for Advanced Research on Transport of Hydrocarbon in the Environment (CARTHE) focuses on the physical distribution, dispersion, and dilution of petroleum and associated contaminants subject to currents, air-sea interactions, and tropical storms. CARTHE's main goal is to predict the fate of oil released into the environment to guide response and minimize damage to human health, the economy, and the environment.

The Center for the Integrated Modeling and Analysis of the Gulf Ecosystem (C-IMAGE) explores the impacts of oil spills on the Gulf of Mexico by comparing two Gulf oil spills, the *Ixtoc* and the *Deepwater Horizon*, to advance understanding of the processes, mechanisms, and environmental consequences of marine oil blowouts.

The Consortium for the Molecular Engineering of Dispersant Systems (C-MEDS) studies dispersants, an essential aspect in the response to large oil releases in deep ocean environments.

The Consortium for Oil Spill Exposure Pathways in Coastal River-Dominated Ecosystems (CONCORDE) improves prediction of future oil spill impacts in shallow waters where freshwater flow and irregular coastlines complicate currents and associated plankton movements.

The Consortium for Resilient Gulf Communities (CRGC) focuses on helping the Gulf of Mexico region understand and overcome stress brought on by events such as the Deepwater Horizon oil spill. CRGC's goal is to increase community resilience by strategic planning and risk communication with local stakeholder groups and provide guidance to policymakers for future disasters.

The Consortium for Simulation of Oil-Microbial Interactions in the Ocean (CSOMIO) synthesizes model developments and results to advance understanding of how microbial biodegradation influences accumulation of oil in the water column, in marine sediments of the deep ocean, and on the shelf. CSOMIO also investigates the impacts of potential future oil spills under different conditions to understand how they will influence biodegradation. This is a new consortium funded by GoMRI that started in 2018.

The Coastal Waters Consortium (CWC) assesses how oil and dispersant change, break down, and impact Gulf of Mexico coastal ecosystems. Specifically, CWC studies food web structure, shifts in populations, individual and ecosystem function during recovery, and the interaction of oil with other stresses on the ecosystem.

The Deep Sea to Coast Connectivity in the Eastern Gulf of Mexico consortium (Deep-C) studies deep sea to coast connectivity in the northeastern Gulf of Mexico and investigates the environmental consequences of the release of oil and dispersants on living marine resources and ecosystem health in the deep Gulf.

The Deep Pelagic Nekton Dynamics of the Gulf of Mexico consortium (DEEPEND) investigates deep water communities on short-term and long-term timescales to assess their recovery following the *Deepwater Horizon* oil spill using an integrated net system to collect animals from the surface to 1500 meters deep.

The Dispersion Research on Oil: Physics and Plankton Studies consortium (DROPPS) investigates the breakup of oil patches into droplets in various physical conditions (e.g., breaking waves) when dispersant and bacteria are present. DROPPS also explores oil movement and its interaction with oil-degrading bacteria, phytoplankton, and zooplankton.

The Ecosystem Impacts of Oil and Gas Inputs to the Gulf consortium (ECOGIG) investigates the ecological impacts of natural and human-caused oil and gas inputs on deep water ecosystems in the Gulf of Mexico. ECOGIG quantifies the impacts, fates, and dynamics of hydrocarbons in the Gulf and evaluates specific biological responses and adaptations to hydrocarbon exposure, both natural and human-caused.

The Gulf of Mexico Integrated Spill Response consortium (GISR) conducts field and laboratory experiments to improve understanding of the physical, chemical, and biological behavior of petroleum fluids as they transit the Gulf from a deep oil spill to the beaches, marshes, estuaries, or atmosphere.

The Littoral Acoustic Demonstration Center - Gulf Ecological Monitoring and Modeling consortium (LADC-GEMM) conducts acoustic surveys to assess regional cetacean populations (sperm whales, beaked whales, and dolphins) and provide recommendations for actions to improve stock recovery for these species.

The Relationships of Effects of Cardiac Outcomes in Fish for Validation of Ecological Risk consortium (RECOVER) examines the effects of oil on two ecologically and economically important species of fish in the Gulf of Mexico: Mahi-Mahi and Red Drum.

3.4.4 Gulf of Mexico University Research Collaborative (GOMURC)

Universities across five U.S. Gulf of Mexico states initiated several marine research consortia over the past decades. GOMURC is a region-wide alliance of these consortia that promotes the large-scale, long-term research initiatives required to address Gulf ecosystem-wide stressors such as oil spills, hurricanes, and climate change. GOMURC's mission goals and objectives include advocating for science and education activities that support science-based policies to restore and sustain Gulf natural resources and economy. The following five university consortia members of GOMURC represent 80 universities in the Gulf States: Alabama Marine Environmental Sciences Consortium, led by Dauphin Island Sea Lab, FIO, led by University of South Florida, Louisiana Universities Gulf Research Collaborative, led by Louisiana State University, Mississippi Research Consortium, led by University of Southern Mississippi, and Texas Research Consortium, led by the Texas A&M University-Corpus Christi.

3.4.5 Harte Research Institute for Gulf of Mexico Studies (HRI)

HRI, an endowed research arm of Texas A&M University-Corpus Christi, is dedicated to advancing the long-term sustainable use and conservation of the Gulf of Mexico. The institute serves as a research center of excellence in generating and disseminating knowledge about the Gulf of Mexico ecosystem and its critical role in the economies of North America. The institute's ecosystems group focuses on environmental flows and the effects of deep-sea oil and gas activities. HRI houses the Gulf of Mexico Research Initiative Information and Data Cooperative (GRIIDC), which is a data management system that stores scientific data generated by Gulf of Mexico researchers. HRI created and maintains GulfBase, the only free, searchable database of people, places, projects, events, and organizations in the Gulf of Mexico.

3.4.6 Integrated Ocean Observing System (IOOS)

IOOS is a national-regional partnership providing new tools and forecasts to improve safety, enhance the economy, and protect the environment. The U.S. IOOS Program Office is organized into two divisions that implement policies, protocols, and standards to implement IOOS and oversee the daily operations and coordination of the System: (1) Operations Division, and (2) Regions, Budget, and Policy (RB&P).

The Operations Division coordinates the contributions of federally owned observing and modeling systems and develops and integrates non-federal observing and modeling capacity into the system in partnership with IOOS regions. It serves as the system architect

for data processing, management, and communications, in accordance with standards and protocols established by the National Ocean Council, and leads nationwide program integration for modeling development, undersea glider operations, high frequency radar, and animal telemetry.

RB&P oversees several functions including management, budgeting, execution, policy, and regional and external affairs to further the advancement of U.S. IOOS. This division works to secure resources that help build the IOOS structure and the support ICOOS Act implementation in support of NOAA and other federal agency missions.

3.4.7 Louisiana State University (LSU) Center for Energy Studies

LSU's Center for Energy Studies conducts, encourages, and facilitates research and analysis to address energy-related problems or issues affecting Louisiana's economy, environment, or citizenry. The Center's research and policy analysis projects examine policies and trends affecting the energy industry, especially offshore developments. These projects aim to: measure the economic, safety, and environmental performance of the oil and gas industry; analyze the effects of deep-water development on the Gulf Coast economy; model the economics of the installation, removal and operation of offshore oil and gas platforms to forecast and evaluate regulatory and policy alternatives; and to identify trends and behavior important for planning, management, and regulation of the industry.

3.4.8 Mississippi Based RESTORE Act Center of Excellence (MBRACE)

MBRACE is Mississippi's Center of Excellence under the RESTORE Act. It is a consortium of four research universities (Jackson State University, Mississippi State University, The University of Mississippi, and The University of Southern Mississippi), with the University of Mississippi serving as the lead institution. MBRACE seeks sound comprehensive science and technology-based understanding of the chronic and acute stressors on the dynamic and productive waters and ecosystems of the northern Gulf of Mexico, and to facilitate sustainable use of the Gulf's important resources. MBRACE funded four projects in Fall 2017 that examine how ecological conditions relevant to oysters vary over time and between newly restored oyster reefs and adjacent unrestored oyster reefs in Mississippi Sound, Mississippi. In Spring 2020, MBRACE funded a second round supporting the original four projects for continued work. It also funded three projects through the Competitive Grants Program, also focused on water quality and oyster sustainability in Mississippi.

3.4.9 Monterey Bay Aquarium Research Institute (MBARI)

MBARI is a private, non-profit oceanographic research institute in Moss Landing, CA. Founded in 1987, MBARI is comprised of scientist and engineers that study the upper

ocean systems, midwater, and seafloor processes and in addition to developing technologies. They have multiple remotely operated vehicles (ROVs), AUVs, and autonomous surface vehicles (ASVs). MBARI used an AUV during the *Deepwater Horizon* oil spill to better understand the nature and extent of any plume of oil that was beneath the ocean's surface. MBARI has also collaborated with USCG and Woods Hole Oceanographic Institute (WHOI) to use AUVs to detect and track oil spills.

3.4.10 NOAA's National Sea Grant College Program

NOAA's National Sea Grant College Program is a network of 34 individual programs located in universities in every coastal and Great Lakes state, Puerto Rico, Lake Champlain, and Guam. These programs serve as the core of a dynamic, university-based network of over 300 institutions involving more than 3,000 scientists, engineers, educators, students, and outreach experts. The network engages academia and a wide variety of partners to address issues such as coastal hazards, sustainable coastal development, and seafood safety.

3.4.11 National University Rail (NURail) Center

In January 2012, the U.S. Department of Transportation awarded a grant of \$3.5 million to a multi-university consortium led by University of Illinois Urbana-Champaign (UIUC) to establish a rail transportation and engineering research center. Headquartered within the Department of Civil and Environmental Engineering, NURail was a consortium of seven partner colleges and universities with a combination of strengths in railway transportation engineering research and education in North America. NURail was the first University Transportation Center (UTC) focused solely on rail and concentrated on rail education and research to improve railroad safety, efficiency, and reliability. Some of NURail's research focused on strategies for crude oil transportation in the U.S. The center was funded for nine years ending in 2020.

3.4.12 Oil Spill Academic Task Force (OSATF)

OSATF is a consortium of scientists and scholars from institutions in Florida's State University System as well as from five of Florida's private universities and two marine laboratories working in collaboration with the Florida Department of Environmental Protection (DEP). The OSATF brings together expertise and resources to assist the state of Florida and the Gulf region in responding to and studying the Deepwater Horizon oil spill.

3.4.13 Poker Flat Research Range

Poker Flat Research Range is located northeast of Fairbanks, AK, and has a 10,000 square meter (100 x 100 m) shallow outdoor tank (less than 1 meter depth). It is operated by the

University of Alaska's Geophysical Institute under contract to NASA's Wallops Flight Facility, which is part of the Goddard Space Flight Center. In addition to launching sounding rockets, Poker Flat is home to many scientific instruments designed to study the arctic atmosphere and ionosphere. For ISB operations, the facility can support aerial application of both the herding agent and igniter from helicopters and unmanned aerial systems (UAS). It has been used for testing UAS and chemical herders for use during insitu burning in ice conditions.

3.4.14 RESTORE Act Center of Excellence for Louisiana (LA-COE)

Administered by the Water Institute of the Gulf since 2015, LA-COE was established under the RESTORE Act. It provides research directly relevant to the implementation of Louisiana's coastal mater plan though a competitive grant program and by providing coordination and oversight support to ensure that success metrics are tracked and achieved. LA-COE has an executive committee of senior research officials from Louisiana's universities and research organizations with a strong focus on coastal issues.

3.4.15 Subsea Systems Institute (SSI)

SSI is a collaboration between the University of Houston, Rice University, and the NASA's Johnson Space Center. SSI focuses on applied research to support engineering and technology development for offshore and deep-water exploration and production. SSI collaborations with the academic/research sector, the energy and space industries, and international organizations. It uses RESTORE Act and industry funding to support the collaborative development and validation of safe and efficient technologies for the exploration and production of hydrocarbons and deep-water resources.

3.4.16 Texas OneGulf

Texas OneGulf was established in 2015 as part of the RESTORE Act after *Deepwater Horizon* oil spill, as a Texas Center of Excellence. It advances research into oil spill impacts and long-term issues that threaten the health of the Gulf of Mexico. It is a nine-member consortium of research institution throughout Texas and has expertise in marine sciences, human health, sociology, economics, law, and policy. Texas OneGulf is forming the Texas OneGulf Agency Council to better inform OneGulf on decision-making needs and the development of projects. The council has representation from the Texas Commission on Environmental Quality, Texas Division on Energy Management, Texas General Land Office, Texas Parks and Wildlife Division, and Texas Water Development Board.

3.4.17 Scripps Institution of Oceanography (SIO)

Scripps Institution of Oceanography at the University of California San Diego is one of the oldest and largest centers for ocean, earth and atmospheric science research, education,

and public service in the world. Scripps' research includes physical, chemical, biological, geological, and geophysical studies of the oceans as well as natural hazards, including tsunamis, storm waves, floods, erosion, hurricanes, and harmful algal blooms.

3.4.18 UAA/SIT Center of Excellence for Maritime Research (CMR)

The USDHS S&T Directorate selected the University of Alaska Anchorage (UAA) and the Stevens Institute of Technology (SIT) as co-leads for a Center of Excellence for Maritime Research (CMR). The CMR will provide research to identify better ways to create transparency in the maritime domain along coastal regions and inland waterways, while integrating information and intelligence among stakeholders. USDHS charged the CMR to develop new ideas to address these challenges, provide a scientific basis, and develop new approaches for USCG and other USDHS maritime missions.

3.4.19 U.S. Coast Guard Academy (USCGA) Center for Arctic Study & Policy (CASP)

The USCGA CASP is the USDHS's only institution of higher education. Academy cadets and faculty conduct academic research in oil spill science, policy in marine engineering. USCGA established CASP to promote academic research on Arctic policy and strategy by facilitating collaboration, partnerships, and dialogue among specialists from academia, government, tribal organizations, NGOs, industry, and the USCG. CASP, located in New London, CT, serves as an operationally focused think tank to promote research, broaden partnerships, and educate future leaders about the complexities of the Arctic. Through collaborative efforts, CASP promotes effective solutions to address present and future Arctic maritime challenges.

3.4.20 University of New Hampshire (UNH) Oil Spill Centers

UNH, in Durham, NH, administers two oil spill centers: The Coastal Response Research Center (CRRC) and the Center for Spills and Environmental Hazards (CSE). Both were established in 2004. CRRC is a partnership between the NOAA OR&R and UNH. CRRC partnership stimulates innovation in spills, and other environmental hazards, in preparedness, response, assessment, and recovery strategies. CRRC brings together the resources of a research-oriented university and the field expertise of OR&R to conduct and oversee basic and applied research, conduct outreach, and encourage strategic partnerships to address environmental hazards occurring because of natural disasters, human error, or infrastructure failure. CRRC supports OR&R's Disaster Preparedness Program (DPP) through planning training exercises, informational workshops, and helping DPP engage its partners.

CSE expands the scope of interaction and cooperation with all non-NOAA entities, including governmental agencies, universities, NGOs, and industry. The CSE involves

individuals and institutions, public and private, at local, regional, national, and international levels in identifying needs, evaluating, and demonstrating promising technologies, and fostering their use as part of new, integrative approaches to response and restoration.

3.4.21 Woods Hole Oceanographic Institution (WHOI)

WHOI is a non-profit oceanographic research organization with a mission to explore and understand the ocean and to educate scientists, students, decision-makers, and the public. WHOI scientists and engineers maintain expertise across a range of oceanographic research areas. They work collaboratively within and across six research departments to advance knowledge of the global ocean and its fundamental importance to other planetary systems. One focus of research is on AUVs. WHOI has seven active AUVs, each with a unique set of capabilities to operate in different conductions. Two of WHOI's newly designed robotic vehicles, Puma and Jaguar, are intended for deep-seafloor operations under Arctic icecaps, a key area of future oil pollution research. WHOI research provides information of value to a wide range of ICCOPR research areas including pre-spill baseline studies, injury assessment and restoration, and multiple response research areas.

3.5 International Efforts

Oil pollution is a global issue and requires international cooperation, including in research. ICCOPR and its members work cooperatively with other nations and international entities to conduct research to better respond to oil spills.

3.5.1 Arctic Council

The Ottawa Declaration of 1996 formally established the Arctic Council as a high-level intergovernmental forum to provide a means for promoting cooperation, coordination, and interaction among the Arctic States, with the involvement of the Arctic indigenous communities and other Arctic inhabitants on common issues, in particular issues of sustainable development and environmental protection. Arctic Council member states are: Canada, Denmark (including Greenland and the Faroe Islands), Finland, Iceland, Norway, the Russian Federation, Sweden, and the U.S.

The Council established a series of guidelines intended to define a set of recommended practices and outline strategic actions for consideration by those responsible for regulation of offshore oil and gas activities (including transportation and related onshore activities) in the Arctic. The goal is for regulators to identify the key aspects related to protection of human health and safety and protection of the environment for the management of offshore activities, remaining sufficiently flexible in the application of these regimes to permit alternative regulatory approaches. On three occasions, the Arctic States have negotiated legally binding agreements under the Arctic Council that aim to

enhance international cooperation on issues related to maritime search and rescue, marine oil pollution, and Arctic scientific cooperation. The Emergency Prevention, Preparedness and Response Working Group (EPPR) of the Arctic Council addresses various aspects of prevention, preparedness, and response to environmental emergencies. The goal of EPPR is to contribute to the protection of the Arctic environment from threat or impact that may result from an accidental release of pollutants or radionuclides. In addition, EPPR considers questions related to the consequences of natural disasters.

3.5.2 Australia

The Commonwealth Scientific and Industrial Research Organization (CSIRO) focuses on the safe, efficient, and sustainable use of Australia's marine natural resources including offshore oil and gas resources. CSIRO works with industry, government agencies, and academia to provide scientific knowledge and advice. It also conducts research and provides advice on the environmental, economic, and social factors associated with the entire oil and gas value chain.

CSIRO's primary objective is to develop the knowledge and technology to prevent marine incidents and understand pre-spill ecosystems, so Australia is prepared to respond effectively. CSIRO has conducted a significant amount of research in a wide variety of areas that support a broad array of prevention and response initiatives. Recent research projects include:

- Bluelink reliable ocean forecasting for Australia and the world;
- Flow assurance systems to ensure uninterrupted flow of oil and gas in subsea pipelines and access to previously stranded gas;
- Hydrocarbon sensor array to monitor the movement of oil spills;
- Pipeassure to repair pipelines quickly and safely with minimal disruption and loss of operation down-time; and
- PressureDB data collection and analysis on subsurface formation pressure, temperature and salinity from oil and gas well.

The Australian Maritime Safety Authority (AMSA), a federal government self-funded maritime safety agency established in 1990, is responsible for providing a national response for marine pollution. AMSA administers the "National Plan to Combat Pollution of the Sea by Oil and Other Noxious and Hazardous Substances", a cooperative arrangement between the federal, state and northern territory (NT) governments and the shipping, oil exploration and chemical industries, emergency services, and fire brigades.

The oil industry maintains resources for spills occurring at their facilities. For incidents that may require resources beyond individual company capabilities, the Australian Institute of Petroleum (AIP) through its Australian Marine Oil Spill Centre (AMOSC)

subsidiary has established a plan formalizing mutual aid arrangements among member companies.

3.5.3 Canada

Environment and Climate Change Canada (ECCC) is the Government of Canada's lead department for a wide range of environmental issues. The department addresses these issues through engaging with partners such as provinces, territories, and Indigenous peoples; monitoring environmental issues, conducting scientific research, developing policies and regulations and enforcing environmental laws. ECCC's Environmental Emergencies Program (EEP) was created in 1973, and carries out activities related to prevention, preparedness, response, recovery, and research. ECCC also is the host of the Arctic and Marine Oil spill Program (AMOP), an international forum on preventing, assessing, containing, and cleaning up spills of hazardous materials in every type of environment. The ECCC has worked with EPA, and now works with BSEE to conduct oil pollution research at the Ohmsett facility.

The National Environmental Emergencies Center (NEEC) provides ECCC technical and scientific environmental advice and assistance during an environmental emergency. NEEC has expertise in: spill and air trajectory and dispersion modelling to track the path and intensity of air, water and ground pollutants; behavior analysis of hazardous substances in the environment to understand the range of impacts; site-specific weather forecasts to coordinate response efforts; environmental sensitivity mapping to understand priority ecosystems and wildlife; and shoreline clean-up assessment and remediation advice to determine environmental recovery steps.

The Department of Fisheries and Oceans Canada (DFO) has a comprehensive science program on oil pollution research ecosystem effect and energy production and operational oceanography. DFO's research on ecosystem effects addresses expanded energy development in Canada, mainly offshore oil and gas, hydroelectricity, and oil sands. DFO's operational oceanography programs study oceanic processes and circulation patterns to predict the ocean's present and future state, and include ocean modeling, ecosystem modeling, and near- shore processes.

Canada's Multi-Partner Research Initiative (MPRI) is part of the national Oceans Protection Plan launched in 2016. The initiative has provided a total of \$45.5 million from 2016-2021 to draw on the expertise of oil spill experts in Canada and abroad. It aims to: identify knowledge gaps and research priorities; improve the understanding of how oil spills behave in water and their impacts on aquatic organisms; develop new technologies and protocols to select the best methods for oil spill clean-up; and to support science-

based decisions that minimize the environmental effects of oil spills and enhance habitat recovery.

The Center for Offshore Oil, Gas, and Energy Research (COOGER) is housed in the Bedford Institute of Oceanography (BIO) in Dartmouth, Nova Scotia. Established in 2002, COOGER is made up of experts in the fate and behavior of oil spills in aquatic environments. COOGER's main research areas are fate and behavior of diluted bitumen and refined oil products in the environment, improving response measures, and providing background information for the creation of localized response plans for high traffic shipping ports. Some of its research project include: *in-situ* monitoring and tracking of petroleum to model its dispersion in water; studying the weathering of products to understand their persistence and breakdown in the environment; and studying the interactions between microbes and petroleum in response to oil spills.

The National Research Council of Canada is the primary national research and technology organization of the Canadian government in science and technology research and development. It has 14 research centers across Canada and its research project span a broad spectrum of activities and industries. Under the National Research Council of Canada's Arctic program, researchers are developing tools and technologies to: improve the safety and efficiency of shipping operations in ice-covered waters; optimize ice management and investigate ice loads on offshore structures; develop solutions for oil spills in the Arctic; and improve the performance of life-saving appliances in extreme and remote environments.

3.5.4 Centre of Documentation, Research and Experimentation on Accidental Water Pollution (CEDRE)

CEDRE is a not-for-profit association created as part of the measures taken in the aftermath of the *Amoco Cadiz* oil spill. CEDRE's headquarters, technical facilities and most of its personnel are based in France. It has five main areas of focus: response support, contingency planning, training, analysis and testing, and research. CEDRE's advice and expertise is available to foreign authorities or private companies. CEDRE conducts its own research projects and contributes to French and international research programs. Their main research and development activities focus on themes of: dispersant and sorbent testing; equipment testing; pollutant analysis; product behavior; product ecotoxicity; and post-spill monitoring.

3.5.5 China

The China Maritime Safety Administration (MSA), part of the Ministry of Transport, has the mandate to investigate and respond to marine pollution incidents in Chinese waters. The China MSA headquarters in Beijing provides central control with 20 subordinate

bureaus and about 97 local branches along the coast and Yangtze, Pearl, and Heilongjiang Rivers. The MSA has over 25,000 officials and a patrol force of 1,300 vessels. China currently has two polar-capable icebreakers, and in 2018, announced an intention to build a third icebreaker. Like several other nations, China has established a research station in the Svalbard archipelago and has another research station in Iceland. China has also made investments in Russia's Arctic oil and gas industry, specifically the Yamal natural gas project. China has shown interest in the opportunities in the Arctic seabed in Greenland and in the Canadian Arctic.

3.5.6 European Union (EU)

Since 1978, the EU has played a vital role in the response to marine pollution and its role has become even greater with the response coordination ensured by its European Response Coordination Center (ERRC) and with marine pollution preparedness and response services provided by the European Maritime Safety Agency (EMSA).

EMSA assumes the leading role in ensuring a uniform level of maritime safety, maritime security, prevention of and response to pollution caused by ships, as well as response to marine pollution caused by oil and gas installations. It provides technical and scientific assistance to the European Commission and member states. EMSA manages a network of standby at-sea oil spill recovery vessels based in all the regional seas. These normally commercial vessels cease their normal activities and quickly move to the scene of the oil spill, upon request. The agency also provides satellite imagery for detection and monitoring of oil spills, pollution response experts to give operational and technical assistance, and information service for chemical spills at sea.

In 2019, the European Commission published a hydrocarbon guidance document addressing 13 onshore and 10 offshore oil and gas activities that had potentially the highest impact on the environment and human health. The document was the result of four years of collaborative work of the member states, industry, and the commission to identify the best techniques and risk management approaches for the oil and gas industry. The guidance document supports the EU's energy security objectives by setting out a level, predictable and transparent guideline for oil and gas activities, helping to address public concerns on domestic oil and gas, and by facilitating dialogue with relevant stakeholders.

3.5.7 France

France is Europe's second largest consumer of energy after Germany. France relies on imports to meet most of its oil and gas needs since it does not produce a lot of oil. However, France's oil imports continue to decline each year. France imports crude oil through three major seaports (Marseille, Le Havre, Saint-Nazaire). France has very little domestic natural gas production, and since the French government banned the use of

hydraulic fracturing, France imports natural gas through a variety of cross-border pipelines from the Netherlands, Norway, and Russia. France also imports liquefied natural gas (LNG) from countries around the world. In 2019, the La Mède oil refinery was converted to become the country's first biorefinery to meet the growing demand for biodiesel.

Response arrangements are governed by the "at sea pollution response" section of ORSEC MARITIME (Organisation de la Réponse de SÉcurité Civile), France's civil defense plan. Responsibility for preparing for and conducting clean-up operations at sea lies with one of three Maritime Préfets (one for the Mediterranean Sea, one for the Atlantic, and one for the North Sea/Channel). The Maritime Préfet will work in cooperation with the Secrétariat Général de la Mer who has the authority to access the various stockpiles of equipment. Coordination of sea and shoreline clean-up would be supervised locally by a permanent conference with representatives of the Maritime Préfet and the Préfet of the Department concerned.

3.5.8 International Maritime Organization (IMO)

The IMO is a specialized agency of the United Nations, which is responsible for measures to improve the safety and security of international shipping and prevent marine pollution from ships. It is also involved in legal matters, including liability and compensation issues and the facilitation of international maritime traffic. IMO's governing body is the assembly, made up of all 170 Member States, which meets once every two years. The IMO's Maritime Safety, Marine Environment Protection, Legal, Technical Co-operation and Facilitation Committees, and several sub-committees carry out the main technical work. Since 1967, the IMO has adopted a series of conventions covering marine pollution prevention by ships, preparedness and response to incidents involving oil and hazardous and noxious substances, prevention of use of harmful anti-fouling systems and the international convention on ballast water management to prevent the spread of harmful aquatic organisms in ballast water.

The IMO has multiple international Centers for oil spill response and prevention called Regional Activity Centers (RACs); the Marine Environmental Emergency Preparedness and Response RAC of NOWPAP (NOWPAP MERRAC), the Regional Marine Pollution Emergency Information and Training Center for the Wider Caribbean (REMPEITC-Caribe), Marine Emergency Mutual Aid Center (MEMAC), Regional Organization for the Protection of the Marine Environment (ROPME), the Regional Marine Pollution Emergency Response Center for the Mediterranean Sea (REMPEC), Partnerships in Environmental Management for the Seas of East Asia (PEMSEA), the PERSGA Marine Emergency Mutual Aide Center (PERSGA/MEMAC), and the Indian Ocean Commission. Each RAC assists with the prevention, preparedness, and response to marine pollution events in specific regions.

In 2017, the IMO's International Code for Ships Operating in Polar Waters (Polar Code) was established. The Polar Code covers the full range of shipping-related matters relevant to navigation surrounding the two poles: ship design, construction, and equipment; operational and training concerns; search and rescue; and the protection of the environment and ecosystems of the polar regions.

3.5.9 Kill-Spill

Kill-Spill was an EU-funded research program with the mission to develop highly efficient, economically, and environmentally viable biotechnological solutions for the clean-up of oil spills caused by maritime transport or offshore oil exploration and related processes. The program concluded in 2016 and resulted in the development of bio-based products that detected, monitored, and detoxified marine oil spills in an eco-friendly way. The final products were intended for longer-term actions, such as the hydrocarbon detecting biosensors that were developed to monitor the efficiency of oil-degrading bacterial communities. They also created bio-based dispersants and microbial-chemical combinations for use as integration bioremediation agents in addition to other tools. Kill Spills versatile range of tools helped to fill in the gaps in current oil spill cleanup approaches with applications for the initial response, follow-up, and long-term monitoring. This project provided sustainable, industry driven strategies for mitigating oil spills through increased understanding of the degradation of petroleum hydrocarbons released in the marine environment.

3.5.10 Mexico

A National Contingency Plan was developed in 1981 by a sub-committee of the Mexican Inter- Departmental Commission for Environmental Health. It aims to establish a national response network and provide overall coordination of resources in the event of a spill. The Mexican navy maintains a regional and local organizational structure to implement the National Plan at these levels. Under the General Law of Ecological Equilibrium and Environmental Protection (LEGEEPA), overall responsibility for oil pollution matters in Mexican ports and territorial waters rests with the Mexican navy. Response to a spill is likely to be initiated through the Navy's Marine Environment Protection Division (PROMAM). Assistance is also likely to be sought from the national oil company, Petróleos Mexicanos (PEMEX).

The Mexico-United States Joint Contingencies and Emergencies Plan for Preparedness and Response to Events Associated with Chemical Hazardous Substance in the Inland Border Area (Inland Border Plan), provides a mechanism for cooperation between Mexico and the United States to provide response to a hazardous substance spill that would affect both countries. Another Joint Contingency Plan was established between the U.S. and Mexico for the maritime border, which covers oil spills in the Mexico border region that

could impact both countries. The U.S.-Mexico Border 2020 Program (Border 2020) is an eight year (2013-2020) binational effort designed to protect the environmental and public health in the U.S.-Mexico border region. The five main goals of Border 2020 are to: reduce air pollution; improve access to clean and safe water; promote materials management, waste management, and clean sites; enhance joint preparedness for environmental response; and enhanced compliance assurance and environmental stewardship.

3.5.11 Norway

As a major energy nation, Norway has significant expertise in petroleum and hydropower science and engineering. In addition, Norway is conducting important research efforts in the field of environment and climate research. The Norwegian Government's goal is to be a pioneer in developing an integrated, ecosystem- based management regime for marine areas. The purpose of this management plan is to provide a framework for the sustainable use of natural resources and ecosystem services derived from the North Sea and Skagerrak and at the same time maintain the structure, functioning, productivity and diversity of the area's ecosystems. Norway uses its major universities to conduct major research programs with respect to oil and gas. Norway also conducts research using intentional releases of oil on the sea.

SINTEF operates in partnership with the Norwegian University of Science and Technology (NTNU) in Trondheim. NTNU personnel work on SINTEF projects, and many SINTEF staff members teach at NTNU. SINTEF is known for its work on oil spills, dispersants, and is one of the world's largest independent research organizations within the oil spill research community and offers expertise in many areas, including: oil weathering studies; oil slick characterization; oil spill response technology; surface chemistry; fluid chemistry; oil spill contingency and response analysis; oil spill contingency in Arctic areas; and sub-sea releases.

Norway's Oil and Gas for the 21st Century (OG21) developed a national technology strategy for Norway that sets direction for public funded petroleum research in Norway, and influences R&D plans and activities in the petroleum industry, in research institutes and in universities. OG21 was established by the Ministry of Petroleum and Energy in 2001 and its strategy is revised every 5 years with the last revision in 2016. A similar program, Maritim21, was established in 2015 by the Ministry of Trade, Industry, and Fisheries to develop a unified, stakeholder-inclusive strategy for research, development, and innovation for the maritime industry. The Maritim21 and the OG21 strategy revisions are expected by the end of 2021.

3.5.12 Russia

The Arctic is a top strategic priority for Russia. Russia has adopted multiple strategy documents, most recently in 2020, outlining plans to bolster its Arctic military capabilities, strengthen territorially sovereignty, and develop the region's resources and infrastructure. In May 2021, Russia assumed the chairmanship of the Arctic council and officials have stated that national security concerns will be a priority for Russia during its two-year chairmanship of the council.

The Federal Agency of Maritime and River Transport, part of the Ministry of Transport, is the federal executive body with responsibility for preparedness and response for oil spill incidents in Russia. The Marine Rescue Service (MRS) is involved in ensuring the safety of offshore projects, including oil spill preparedness and response; ocean and sea towage of watercrafts and structures, including offshore drilling platforms; emergency salvage operations and other marine related activities. On February 1, 2021, the MRS and the USCG signed the 2020 update to the Joint Contingency Plan (JCP), which is a bilateral agreement focused on preparing for and responding to transboundary maritime pollution incidents. The updated JCP prompted a coordinated system for planning, preparing and responding to pollutant releases in the waters between the U.S. and Russia. Both countries plan to hold a joint training exercise to prepare for pollution response within the next few years.

3.5.13 United Kingdom (UK)

The Department of Energy and Climate Change (DECC) works to ensure that the UK has secure, clean, affordable energy supplies and promotes international action to mitigate climate change. DECC is a ministerial department, supported by nine agencies and public bodies. The Oil and Gas Authority, an executive office of the DECC, works with government and industry to make sure that the UK gets the maximum economic benefit from its oil and gas resources, whilst also supporting the move to net zero carbon by 2050. The current priorities of the Oil and Gas Authority are to: revitalize offshore exploration; improve asset stewardship; drive regional development and protect critical infrastructure; improve decommissioning efficiency; support the adoption and adaption of available technologies; support the energy transition to a low carbon economy; and achieve regulatory excellence in all oil and gas activities.

The Maritime and Coastguard Agency (MCA) is the UK's authority responsible for the provision of response procedures designed to deal with any emergency at sea that threatens or causes actual pollution. The National Contingency Plan for Marine Pollution from Shipping and Offshore Installations, published in 2014 with revisions in 2017, is a strategic overview for response to marine pollution from shipping and offshore installations. MCA develops and participates in maritime exercises designed to maintain

the operational readiness of its staff and equipment. The Counter Pollution and Response Branch also organizes training courses for local authorities to prepare their staff when responding to shoreline pollution.

3.6 Non-Federal Oil Pollution Testing Facilities

Several non-federal facilities provide opportunities for oil pollution testing.

3.6.1 COOGER Testing Facilities

COOGER's testing facility is in Dartmouth, Nova Scotia, maintains a wave tank facility for oil pollution research. Each tank measures 32 m long, 0.6 m wide, and 2 m high (1.5 m water depth; 28,800 L volume). Water from the Bedford Basin of Halifax Harbor is pumped into the tanks through a coarse (25 µm pore size) and fine (5 µm pore size) serial filtration system. The tanks can generate various types of wave energies in either static or flow-through mode. Breaking and non-breaking waves (computer-controlled flat-type wave maker) provide mixing energies to achieve dispersant effectiveness like that of field conditions. The tanks are equipped with subsea injection systems from pressurized, heated canisters. Experiments benefit from the ability of the tanks to be drained and cleaned (tank walls, bottom, wave maker and absorbers) after each experiment to remove all oil and surfactants.

3.6.2 CEDRE Technical Facilities

CEDRE has an outdoor tank designed to run practical spill response training courses, pilot-scale experiments, and outdoor equipment trails with real oil releases. The sweater tank has a surface area of about 1,900 m² and is about 2-3 m deep. There is also a 2,500 m² man-made beach and a 3,500 m² water body. These two areas allow full-scale simulation of oil pollution on various shore types during experiments and training courses. The facilities also include a 15 m- deep well that can be used to measure the suction and discharge capacities of pumping systems on different types of oil. Other facilities include a showroom of various response equipment, a road surface area, a port area, and a laboratory.

3.6.3 Churchill Marine Observatory (CMO)

In 2020, construction of the Churchill Marine Observatory was completed. Lead by the University of Manitoba, the CMO is an innovative and multidisciplinary research facility located in Churchill, Manitoba, Canada. CMO is a research facility where researchers study the detection, impact, and mitigation of oil spills in sea ice and investigate issues facing Arctic marine transportation. CMO has three science priorities: oil and other transportation related contaminant spills in sea ice; climate change, extreme weather,

and teleconnections; and freshwater-marine coupling. The core CMO infrastructure comprises of:

- The Ocean-Sea Ice Mesocosm (OSIM) consists of two outdoor pools located in Churchill, which are designed to simultaneously accommodate contaminated and control experiments on various scenarios of oil spills in sea ice and/or to examine processing controlling how freshwater mixes with and affects marine systems.
- The Environmental Observing (EO) system is a series of taut-line moorings located in the Churchill estuary and along the main shipping channel across the Hudson Bay and Strait. The EO system provides a state-of-the-art monitoring system and can be used to scale process studies conducted in OSIM to Hudson Bay and the larger Arctic environment.
- The Research Vessel (RV) William Kennedy is a 65-ft. former fishing vessel that has been retrofitted for Arctic science expeditions.

3.6.4 International Institute for Sustainable Development (IISD) Experimental Lakes Area (ELA)

The IISD-ELA is a laboratory consisting of 58 small lakes and their watershed reserved for scientific research to understand the how climate change, agricultural runoff, water management, and contaminants such as oil impact fresh water. Located in Northwestern Ontario, Canada, the facility studies how oil spills impact freshwater and what response methods are need for freshwater spills by simulating oil releases into enclosures in lakes.

3.6.5 Ocean, Coastal and River Engineering Research Center

The National Research Council of Canada's Ocean, Coastal and River Engineering Research Center assists industry and government to develop solutions to engineering challenges within ocean, coastal and river environments with a particular focus on harsh and extreme conditions. The approach includes physical and numerical modeling, engineering analysis, technology development, as well as full scale experiments and field work conducted with the support of a comprehensive suite of world-class model test basins and tanks capable of reproducing a wide range of ice, wave, current and wind conditions. It provides technology and facilities to support problems related to: the Arctic; marine infrastructure, and; marine vehicles. It maintains several testing facilities that provide real world conditions:

- Refrigerated material test laboratory (cold test labs);
- Towing tank (200 m × 12 m);
- Offshore engineering basin (75 m × 32 m);
- Ice tank 90 m (90 m × 12 m);
- Cavitation tunnel;

- Design and fabrication facilities for models and precision instrumentation;
- Thermal lab and manikin;
- Coastal wave basin (63 m × 14.2 m);
- Multidirectional wave basin (26 m × 36 m);
- Large area basin (47 m × 30 m);
- Ice tank 21 m (21 m × 7 m);
- Large wave flume (97 m × 2 m);
- Steel wave flume (63 m × 1.4 m);
- High-discharge flume; and
- Hydraulics laboratories.

3.6.6 PRCI Technology Development Center (TDC)

PRCI opened the TDC, in Houston, Texas, in 2015. The TDC covers 8 acres, including a state-of- the-art pull test facility, an over 20,000 sq. ft. workshop, and an additional 9,000 sq. ft. of office and meeting space. The TDC is used by the energy pipeline industry as it provides an independent third-party site to fully understand the capabilities of current tools and to guide the development of new technologies needed to push toward the goal of zero failures. The TDC pull test facility contains various size pipe strings containing real and manufactured defects. The TDC also has a liquid test loop and a large warehouse that has access to over 1,300 pipe samples with various defect types and dimensions.

3.6.7 SINTEF Sealab

SINTEF Sealab is a cooperative effort of SINTEF Fisheries and Aquaculture and NTNU and offers a variety of experimental facilities covering the key elements of marine food webs. The emphasis is on developing experimental systems that simulate natural processes and mimic the fate, behavior, and effects of pollutants in the recipient.

The SINTEF Sealab provides laboratory testing on dispersibility, emulsification, photo-oxidation, shoreline cleaning agents, simulated shoreline systems, sediment columns, and ignitability testing for ISB. At the meso-scale level, there is a flume with wave generation, currents, and light exposure; shoreline basin with tidal variation, wave exposure, and seawater exchange; and a high-pressure exposure system (30 bar, 1400 L). At the large – scale level, there is a basin (4 x 10 x 2 m, waves 0.5 m, current 5 knots) and a tank.

3.6.8 Texas A&M Corpus Christi Center for Coastal Studies (CCS)

The Texas A&M Corpus Christi CCS comprises 10,000 sq. ft. of office and laboratory space within the Carlos F. Truan Natural Resources Center. The CCS facilities include: plankton laboratory, marine ecotoxicology laboratory, marine invertebrate environmental physiology laboratory, and benthic ecology laboratory.

3.6.9 Texas A&M Corpus Christi National Spill Control School (NSCS)

NSCS, part of Texas A&M Corpus Christi, was established in 1977 and was named as a consulting, training, and research resource for the National Response Team in OPA 90. NSCS offers specialized hands-on Occupational Safety and Health Administration (OSHA) mandated training for professionals and workers in the oil spill, hazardous material, and emergency management industries, as well as others in exploration, production, and transportation who deal with spill prevention, planning, and response.

4. Structuring Oil Pollution Research

The field of oil pollution research covers an array of subjects depending on the interests and needs of the researcher or funding source. The focus of oil pollution research extends well beyond removing or mitigating spilled oil from the environment, involving other themes such as developing new methods for preventing oil discharges, assessing impacts on the natural and human environment, and restoring an affected ecosystem as best as possible to pre- spill conditions. Each of these areas includes a broad spectrum of subjects and topics, which creates challenges for tracking research activities.

In 2015, ICCOPR established a categorization framework to provide a common language and planning approach that would enable interested parties to identify and track research. This new approach is used by ICCOPR to facilitate communications with Congress, Federal partners, industry, academia, and the general public. It provides a basis for the 16 member organizations to translate their research needs and perspectives into one federal voice through ICCOPR.

4.1 Introduction to the Oil Spill Research Framework

The Categorization Framework provides a hierarchy of terms to classify, discuss, and prioritize oil pollution research. It is analogous to the taxonomic classification of organisms (i.e., Kingdom, Phylum, Class, Order, Family, Genus, and Species). ICCOPR's oil pollution research classification scheme contains four levels of elements:



Research Classes and Standing Research Areas (SRAs) are generally fixed, while Research Needs and Projects assigned to the SRAs vary over time. When SRAs contain many Research Needs, they may be divided into Subcategories, each having its own set of priority Research Needs (**Appendix A**). Each of the categorization terms is defined later in

this chapter. The following example shows how the classification scheme works for one project:

Class: Prevention
SRA: Pipeline Systems
Subcategory: Leak Detection

Need: Develop advanced pipeline break sensing technologies

Project: Smart Pipeline Network – Seal Sensor System

Chapter 9 of this OPRTP provides a prioritized list of current Research Needs suggested for 2022-2027. To address the progress of the priority Research Needs, ICCOPR monitors relevant projects and publications from government, NGOs, industry, and academia. ICCOPR uses this information to provide updates on research progress in its Biennial Reports to Congress. ICCOPR will revise the OPRTP for the next cycle to include a summary of the previous version's accomplishments and a new set of prioritized Research Needs in Chapter 9.

4.2 Classes

The categorization framework includes four Classes that represent the general groupings of oil spill research: Preparedness, Prevention, Response, and Injury Assessment and Restoration (Figure 4-1). It shows that the research in each Class can inform and support the research from other Classes and that the Preparedness Class plays a central role in supporting the others. ICCOPR's member organizations may conduct or support research across one or multiple Classes depending on their specific mission, regulatory responsibilities, and/or expertise.

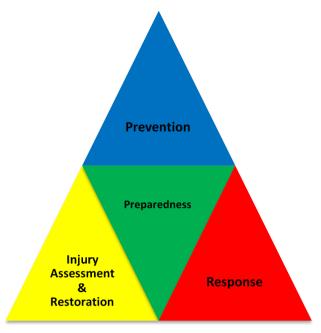


Figure 4-1 The Oil Pollution Research Categorization Framework Classes

Prevention Class

The Prevention Class includes research that supports the development of practices and technologies designed to predict, reduce, or eliminate the likelihood of discharges, or, if a discharge occurs, minimize the volume discharged into the environment.

Preparedness Class

The Preparedness Class includes research that supports the activities, programs, and systems developed prior to an oil spill to improve the planning, decision-making and management processes needed for responding to and recovering from oil spills.

Response Class

The Response Class includes research that supports techniques and technologies that address the immediate and short-term effects of an oil spill and encompasses all activities involved in containing, cleaning up, treating, and disposing of oil. The goal of response research is to: 1) maintain the safety of human life; 2) stabilize a situation to preclude further damage; and 3) minimize adverse environmental and socioeconomic effects.

Injury Assessment and Restoration Class

The Injury Assessment and Restoration Class includes research that involves the collection and analysis of information to: 1) evaluate the nature and extent of environmental, human health, and socioeconomic injuries resulting from an incident; 2) determine the actions needed to restore natural resources and their services to pre-spill conditions; and 3) make the environment and public whole after the intervening losses.

4.3 Standing Research Areas (SRAs)

The backbone of ICCOPR's categorization framework is the SRAs that exist within the four Classes. The SRAs represent the most common research themes encountered for oil spills, many of which have been studied over several decades. Their topical content supports the themes of the Classes to which they are assigned. ICCOPR identified three additional SRAs for this OPRTP, resulting in 28 SRAs within the four Classes. The number of SRAs remains, for the most part, consistent; however, changes may occur based on emerging research themes. Table 4-1 lists the current SRAs by Research Class.

Table 4-1 SRAs assigned within the four research Classes

Prevention	Preparedness	Response	Injury Assessment & Restoration
 Human Error Factors Offshore Facilities and Systems Onshore Facilities and Systems Waterways Management Vessel Design Drilling Rail & Truck Transportation Pipeline Systems Geohazards Subsea Systems Automation and Reliability 	 Pre-spill Baseline Studies Response Management Systems Renewable Energy Systems 	 Structural Damage Assessment and Salvage At Source Control and Containment Chemical and Physical Behavior Modeling Oil Spill Detection and Surveillance In- and On-water Containment and Recovery Shore Containment and Recovery Dispersants In-situ Burning Alternative Chemical Countermeasures Oily and Oil Waste Disposal Bioremediation 	 Environmental Effects and Ecosystem Recovery Environmental Restoration Methods and Technologies Human Safety and Health Sociological and Economic Effects

ICCOPR uses a numbering scheme to facilitate the tracking of research within each SRA, Subcategory, and Research Need. The numbering scheme consists of five digits to identify the Research Class, SRA, and SRA Subcategory (if applicable). Two decimal points are included to identify specific Research Needs. The following example shows how this numbering scheme is applied.

Class: Prevention (10000 Series)
SRA: Pipeline Systems (07)
Subcategory: Leak Detection (02)

Need: Develop advanced pipeline break sensing technologies (10702.01)

Research Classes are identified by the first number. The Prevention Class is the 10000 Series, so all SRAs, Subcategories, and Research Needs in this Class will start with a 1. Likewise, the Preparedness Class is the 20000 Series, so all SRAs, Subcategories, and Research Needs in the Preparedness Class will start with a 2. SRAs are identified by the second and third numbers. In this example, Pipeline Systems is the seventh SRA, so it is numbered as 07. If an SRA has Subcategories, they are numbered by the fourth and fifth digits. Leak Detection is the second Subcategory for Pipeline Systems, so it is numbered as 02. Research Needs are labeled as two decimal places. In this example, the Research Need is the first one listed for Leak Detection, so it is labeled as .01.

4.3.1 Prevention SRAs

There are 10 SRAs within the Prevention Class.

4.3.1.1 Human Error Factors SRA [10000 series]

Description: This SRA focuses on how human performance and factors contribute to accidents in the oil production/transportation system. It includes the development of advanced methods and systems for training operational personnel, basic research on personnel performance in preventing oil spills (i.e., safe navigation on vessels, proper oil transfer practices, analysis/evaluation of equipment monitoring systems, decision-making processes). It also includes the development of methods and technologies to evaluate the ability and knowledge of personnel in performing their duties. This extends to the overall management culture and its ability to foster the appropriate organizational safety, preparedness, and response operating environment.

Importance: Human error factors are a primary cause of oil spills (Ye et al., 2020). They are typically related to communication, task assignments, mental and physical fatigue, training levels, knowledge or understanding, and lack of experience (Ye et al., 2020). A Coast Guard analysis of oil spill causes found that human error factors were responsible for more than one third of non-casualty discharges from ships (USCG, 2012). Non-casualty spills typically include those resulting from actions such as overfilling of tanks or equipment failures not related to a vessel accident. More than half of these human errors were due to inattention, others resulted from inadequate training, and management and organizational culture. Identifying and solving various human error factors can significantly reduce oil spills at a far less cost than more expensive technology-based solutions once the oil is discharged into the environment.

4.3.1.2 Offshore Facilities and Systems SRA [10100 series]

Description: This SRA includes: offshore exploration and development wells, platforms, and well control systems; the methods, techniques, and equipment for system reliability inspections; measures to ensure well bore integrity; systems to detect and prevent oil and gas discharges; and equipment to regain control of a well blowout or any other unplanned discharge. It also includes equipment, storage units, and piping used to transfer oil within the offshore system and connect the system to transfer pipelines. This technology is relevant for the multiple operating environments of exploration and production activities (e.g., Arctic, shallow, deep and ultra-deep waters). The term "well bore stability and integrity" recognizes that offshore wells include an engineered system reaching from the ocean floor to surface facilities, supported by the drilling platform that undergoes continual stresses and corrosion. It also includes production platforms (after drilling) that undergo stress and corrosions over the 30–40-year lifetime of the well, and the plugged and permanently decommissioned wellbore. To ensure wellbore stability and integrity throughout the well's lifecycle, cumulative fatigue must be addressed in design and maintenance.

Key needs for risk reduction associated with connecting the well to the surface facilities include analysis of cumulative fatigue in the wellbore system to inform design and maintenance of equipment and facilities. As industry moves into more challenging environments at the same time as the under corresponding intensity of meteorological and oceanographic ("met-ocean") conditions increases, the capability of offshore systems to deal with extreme conditions will likely need to increase. Improved understanding of these factors (e.g., the effects of cumulative fatigue, extreme environments) reduces the risk of oil spill incidents.

Importance: Offshore oil and gas facilities are responsible for a significant percentage of oil and natural gas production in the U.S. Globally, three of the ten largest oil spills came from offshore facilities, including the *Deepwater Horizon* oil spill, the largest marine oil spill in U.S. history. Important new and potential offshore discoveries will continue to be made in frontier environments in increasingly deeper water and Arctic conditions, creating new technical challenges. Research is needed to determine the effects of deep water conditions, ice forces, and increasingly severe weather conditions (e.g., hurricanes, blizzards) on offshore structures built in these environments. Research is also needed to address issues due to aging of existing offshore facility infrastructure. Older well spills result from internal (e.g., chemical/mechanical corrosion) and external damage (e.g., electrochemical corrosion, mechanical damage, structural failures). Advanced system designs and the effective application of improved inspection technologies have the potential to detect problems before failures occur. Improved leak detection and well control systems have the ability to identify leaks when they are still small and can be quickly isolated and mitigated to minimize spillage.

4.3.1.3 Onshore Facilities and Systems SRA [10200 series]

Description: This SRA includes designs, techniques, operational procedures and equipment for fixed onshore facilities, including wells. It covers inspections and systems to detect, prevent, and mitigate oil and gas discharges from the facilities and their systems, including transfer equipment, storage, and piping.

Importance: Oil spill discharges can occur from onshore infrastructure, coastal bunkering facilities, and cargo transfer operations. Studies conducted by industry estimate almost a third of oil discharges between 1998 and 2007 occurred at inland facilities subject to USEPA's Spill Prevention, Control, and Countermeasures (SPCC) program (API, 2009). As of 2019, there were 540,000 SPCC facilities, including 4,600 Facility Response Plan (FRP) facilities identified as high risk due to their size and location (USEPA, 2019). USEPA inspects approximately 0.08% of SPCC facilities per year (USEPA, 2019). In 2017, USEPA found that 82% of FRP facilities and 77% of SPCC facilities inspected had inadequate prevention and response plans. Advanced system designs and the effective application of improved inspection technology have the potential to detect or predict the likelihood of potential failures before they occur. Improved detection systems can identify leaks quickly, potentially reducing the size and impacts of the discharge. It is also important to understand the ability of onshore structures to withstand changes in soil bearing capacity caused by alterations in the climate and other factors such as melting permafrost.

4.3.1.4 Waterways Management SRA [10300 series]

Description: This SRA includes methods, equipment, and integrated systems designed to improve navigation at sea and in ports, rivers, and inland waterways. It includes on-board navigation systems, such as integrated navigation and bridge systems and collision avoidance systems. It also includes systems external to the vessel, such as vessel traffic and tracking systems, navigational aids and piloting systems, and general research into navigation risks, the effects of navigational safety programs, and the development of decision support tools for waterways management. This SRA includes development of navigational channel maintenance programs and analysis of voyage pre-planning processes.

Importance: The most frequent causes of oil spills from tankers are allisions, collisions, and groundings (ITOPF, 2019). Collisions occur when two moving vessels run into each other. Allisions occur when a moving vessel strikes a stationary object such as a bridge abutment or an anchored ship. Groundings occur when a vessel runs ashore or strikes the bottom. According to ITOPF (2019), 50% of large oil spills occurred while vessels were underway in open water, 58% of these spills were due to allisions, collisions, or groundings. These same causes account for 99% of spills when the vessels navigating in inland or restricted waters (ITOPF, 2019). Improving navigation and waterways management, particularly in congested port areas and the approaches to ports, can

prevent many of these accidents. In addition, improved waterways management can facilitate safe navigation through the Arctic and other ice-infested waterways as shipping increases in these areas.

4.3.1.5 <u>Vessel Design SRA [10400 series]</u>

Description: This SRA includes the development, physical and numerical modeling, and testing of advanced tanker and barge designs to make these vessels less susceptible to damage and less likely to discharge cargoes into the waterways when a grounding, collision or structural failure occurs. This SRA also includes research on non-tank vessel designs (e.g., double-hulled fuel and lube oil tanks) to minimize the possibility of spillage from a wide range of vessels.

Importance: OPA 90 required a phased in double-hull program for all tank vessels entering U.S. ports with all remaining tank barges having double hulls by January 1, 2015. IMO Regulation 12A established double-hull fuel tank construction for certain vessels. It also includes requirements for the location of fuel tanks and standards for accidental oil fuel outflow. In addition, the anticipated increase in shipping in the Arctic seas has created a need to evaluate and develop new vessel designs to ensure safe operations where ice filled waters and icing conditions around ships and structures create additional structural stresses and corrosion hazards.

4.3.1.6 *Drilling SRA* [10500 series]

Description: This SRA focuses on: the design, construction, and placement of wells (shallow, deep water, ultra-deep water, onshore); materials, sensors, and systems needed for offshore drilling and production platforms, and well heads/risers; and techniques and equipment for well and facility monitoring and inspection under extreme pressure and temperature environments. Also included are efforts aimed at understanding the chemical and physical characteristics for the full range of petroleum oils under varying conditions of pressure and temperature; predicting their phase/state, behavior, and their physical interaction with other materials in the environment (e.g., rock, sediments); and their impact on engineered systems. Examples include: early kick detection; systems for communicating and responding to changes in downhole parameters; strategies and methods for training operational personnel on the use of advanced technology; systems to detect and prevent oil and gas discharges; and well-head systems and equipment to control wild wells and cap well blowouts.

Importance: Increased exploration and production in extreme environments (e.g., Arctic) increases the difficulty in responding to well blowouts and oil spills. Systems to improve safe drilling operations and prevent loss of well control are needed as drilling operations advance into deeper waters and the Arctic. Of key importance is the ability to detect changes in rock and fluid properties at the bit-rock interface or even in the rock and fluids

ahead of the bit so that measures can be taken to bring the well under control. Advanced system designs and materials, and the effective application of improved sensors, monitoring systems, and more in-depth inspection technology have the potential to detect and measure well integrity and prevent failures, while improved detection and other systems can identify leaks when they are still small and can be quickly isolated and mitigated to prevent or minimize spillage. A fundamental understanding of the chemical and phase behavior, especially under extreme conditions of pressure and temperature and their effects on engineered systems is critical to effective well construction planning, long-term monitoring, and long-term well integrity.

4.3.1.7 Rail & Truck Transportation SRA [10600 series]

Description: This SRA includes the development and testing of rail and truck transport system designs, operations, and infrastructure to make oil tank cars less susceptible to damage and loss of cargo during normal operations, and train and truck accidents. This SRA includes evaluation of vehicle designs, construction materials, spill prevention devices, and loading/unloading systems and equipment. It also includes evaluations of: the physical and chemical characteristics and behavior of crude oils being shipped, the effects of those characteristics on the tanks during operations and accidents, and systems to control these characteristics. This SRA also includes evaluations of safety systems and processes to: manage the movement and composition of trains and trucks carrying crude oil, prevent accidents and derailments, select preferred shipping routes, and respond safely to an oil spill.

Importance: The amount of crude oil transported by rail depends on many variables such as the source of oil, the type of tank car used, and the season of the year. At the peak in 2014, railroads transported over 35 million barrels of crude oil per month (EIA 2020d) due to increased oil production activities in Canada and the Bakken fields in North Dakota and Montana. Since then, rail transportation of crude oil has decreased to about 8,000 million barrels per month (EIA, 2020d). Several factors contribute to this decline, including the narrowing price difference between domestic and imported crude oil, the development of new crude oil pipelines, and declining domestic production in the Midwest and Gulf Coast onshore regions. While railroad transport is declining, need for safe rail transport of crude oil remains a priority. In May 2015, the USDOT issued a final rule to strengthen safety of tank cars transporting flammable liquids. There was a series of deadlines for specific tank cars to be retrofitted in accordance with the regulations starting on January 1, 2017.

4.3.1.8 Pipeline Systems SRA [10700 series]

Description: This SRA includes the development of technology, models, and knowledge-based solutions to prevent and mitigate spills from offshore and onshore pipeline systems used to transport oil between facilities. It includes solutions to prevent damage from

corrosion, outside forces, and other threats to pipeline integrity, and considers methods to detect and locate leaks and to mitigate volumes released. It also includes solutions to detect and characterize defects to repair or replace them before failure.

Importance: From 2001 to 2020, there were 6,232 pipeline incidents involving crude oil and/or refined petroleum products, 98% of which were onshore releases (PHMSA, 2020). These incidents accounted for the discharge of about 1.1 million barrels of crude oil and/or refined petroleum products and more than 3.5 billion dollars in property damages cumulatively from 2001 to 2020 (PHMSA, 2020). Subsurface pipeline discharges can be especially challenging to respond to. The number of pipeline spills has decreased from 399 spills in 2014 to 261 spills in 2020 (PHMSA, 2020). However, several major pipeline spills have occurred causing significant damage to aquatic environments and residential areas. Other pipeline spills in remote areas have gone undetected for long periods of time. Advanced system designs and the effective application of improved inspection technology have the potential to detect potential failures before they occur, while improved detection systems can identify leaks quickly, potentially reducing the volume and impacts of the discharge.

4.3.1.9 Geohazards SRA [10800 series]

Description: This area consists of studies to identify and understand geohazards and conditions that are potential "precursors" to drilling and production incidents potentially resulting in oil spills or loss of life. Research in this area enhances the understanding of the geological formations and their rock properties, enabling operators to reduce the risk of encountering unexpected hazards (e.g., pressure anomalies, salt formations, faults), thereby increasing safety of drilling activity. Resources for profiling the geologic environment include remote sensing surveys that provide information for determining "precursors" to potential drilling and production incidents that could result in oil spills or loss of life. Examples of geologic precursors include: weak formations that have an unusually low fracture gradient, which indicates a tendency for the formation to destabilize wellbore integrity by losing drilling mud to the formation. Research opportunities include activities such as regional geologic studies (especially geohazards), advanced pre-drill seismic/sensing technology (especially "look ahead"), and combined reservoir and geologic studies to minimize geologic and operational exposure associated with exploration wells.

Importance: Geohazards are a significant risk-driver in deep water oil and gas developments. Even with recent advances, there remains a need to develop technologies that identify geologic precursors quickly so the risk of future incidents can be assessed and mitigated.

4.3.1.10 Subsea Systems Automation and Reliability SRA [10900 series]

Description: This area includes analysis and improvement of the reliability of components within complex production systems operating autonomously on the ocean floor. These efforts serve the purpose of reducing the risk of spills by identifying issues earlier, with greater accuracy, and with a faster response time and lessening the environmental impact should a failure occur. Topics include: advanced equipment packaging; improved sensor and system reliability for ROV maintenance and intervention; ROV interface standardization; and advanced flow assurance understanding, especially under high pressure/high temperature (HPHT) conditions (USDOE, 2015).

Importance: The Subsea Systems Automation and Reliability SRA is focused on subsea completions. Multi-well completions over tens of square miles often come to a single subsea processing point. Industry has coined the term "subsea factory" to incorporate all the design, reliability, automation, and power requirements that are needed to make such a system functional, and reliable over a 20-year life cycle (USDOE, 2015). The risk of significant undetected subsea oil and gas leaks increases with each mile of pipeline and each umbilical connection that is made (USDOE, 2015).

4.3.2 Preparedness SRAs

The three SRAs under the Preparedness Class cover research that: 1) supports the collection of baseline data needed to assess the effects of oil spills under the Injury Assessment and Restoration Class, 2) develops management tools and systems to improve the ability of response organizations and responders to collect and analyze information during an incident, and 3) studies the expanding development of renewable energy facilities and their use of fluids that meet the regulatory definition of oils under the OPA 90 and other laws, but are not crude oils/fuels traditionally considered in spill response plans.

4.3.2.1 Pre-spill Baseline Studies SRA [20000 series]

Description: This SRA includes research to acquire, characterize and analyze baseline data on the natural environment, human health, and socio-economic conditions in areas at risk for oil spills. Risk factors include (but are not limited to) extensive exploration and/or production, busy transportation routes, remote areas, and fragile ecosystems. Baseline information and studies may include: location and population data on species and their habitats, especially ecologically sensitive species; the epidemiology/human health characteristics of people in potential impact areas; and potential community and economic impacts in these areas (e.g., tourism, commercial/recreational fishing, seafood industry).

Importance: Baseline studies provide scientists a point of reference to monitor the environment in spill prone areas and detect changes that may indicate a spill has

occurred. Should a spill occur, the baseline studies provide the information and data needed to compare pre-and post- oil spill changes in natural, human health, and socio-economic systems to support response decision-making and post-spill damage assessments and restoration activities. It is often necessary to conduct a credible post-spill environmental and economic damage assessment without pre-spill baseline information, using reference sites not contaminated by the spill for comparative studies. The availability of pre-spill baseline information makes the post-spill natural and socio-economic damage assessment task much easier, accurate, and more defensible. Essentially, the better environmental and economic systems are understood before a pollution event, the easier it is to assess changes to them, estimate damage and develop appropriate restoration strategies.

4.3.2.2 Response Management Systems SRA [20100 series]

Description: This SRA includes development of systems to manage how data and information are collected, analyzed, documented, and shared between and among, the planning/preparedness and response communities, the National Incident Management System (NIMS), and the public. These systems are used to integrate diverse sets of narrative, graphic, and video information and many sets and types of raw and analyzed data. Examples of oil spill information systems include: ICS forms; computer systems; data management software and databases; GIS; spill and incident management tracking systems; electronic mail and web content; documents, photographs, and video management and archiving systems; communication systems; public information messages and protocols; remote sensing; and graphical displays.

Importance: Management and decision-making tools are critical to successfully planning for and managing a response and meeting external demands for information about an incident. These systems provide the tools to obtain a common operating picture of an incident, support making resource management decisions, and share appropriate information with all relevant parties. Improving the accuracy and timeliness of the data increases the ability of the incident command (IC) to stay abreast of changing situations and keep the IC best informed in order to execute often difficult decisions. Efficient systems also provide public affairs officers and personnel with timely information to disseminate as appropriate to the public and media in support of the 24-hour news cycle.

4.3.2.3 Renewable Energy Systems SRA [20200 series]

Description: This SRA focuses on the challenges posed by the development of renewable energy facilities and their use of OPA regulated products that may behave differently than products traditionally considered in spill response plans. This SRA seeks to determine the extent and nature of the fluids used, or planned for use, in renewable energy systems. It also covers research to better understand how the fluids are used, the associated sources

and risks of releases, their potential health and environmental consequences, and the ability of current response systems to recover these materials.

Importance: Renewable energy accounts for 11% of the U.S. total energy consumption (EIA, 2020e). Over 40% of this is from biomass (wood, biofuels, and biomass waste), 24% is from wind energy, and 22% is from hydroelectric energy. Solar and geothermal make up the remaining sources (EIA, 2020e). Since 2016, renewable energy consumption in the U.S. has continued to grow (EIA, 2020f). Wind energy has continued to increase within the U.S. and most of the nation's wind capacity is produced by onshore wind farms. In 2019, 41 states had at least one onshore wind turbine with a cumulative wind capacity exceeding 100 gigawatts (GW). In 2020, the U.S. had one operational offshore wind project located off Block Island, RI (Block Island Wind Farm), which became operational in 2016 (AWEA, 2020). Offshore locations are increasingly being considered as highquality locations for wind farms. There are several projects in various stages of development across 15 offshore energy lease sites issued by BOEM along the East Coast (AWEA, 2020). Additional lease sites are being planned off the coast of California, Hawaii, New York, and South Carolina. Many of these facilities will beginning operating during the 6 years (AWEA, 2020). Many East Coast states aim to have a total of 25,400 megawatts (MW) of offshore wind by 2035, which is driving demand for the expansion of renewable energy (State of New Jersey, 2020). Many renewable energy sites use fluids for lubrication, cooling, transformers, and other components to keep the system functioning. It is important to understand how these fluids behave when released into the environment to select appropriate response methods and tactics.

4.3.3 Response SRAs

The Response Class of research includes 11 SRAs that support improvements to the activities, technologies, techniques, and equipment used during response operations. These SRAs cover all areas from oil detection, behavior modeling, cleanup, to waste disposal.

4.3.3.1 Structural Damage Assessment and Salvage SRA [30000 series]

Description: This SRA includes the development of methodologies and equipment for assessing the extent of damage to a vessel resulting from collision, allision, grounding, explosion, or improper hull stresses during cargo transfers. This area also includes development of methods and technology to graphically present the implications of various measures that can be implemented to stabilize a vessel's condition, reduce the potential for further pollution, and allow it to be moved safely for repairs or disposal.

Importance: A critical consideration in responding to a casualty is stabilizing the condition of the vessel to prevent loss of life, minimize loss of property, and prevent or minimize discharges of oil. To accomplish this, on-scene personnel must be able to rapidly assess

the overall structural integrity and hydrodynamic stability of the vessel to determine appropriate response measures.

4.3.3.2 At Source Control and Containment SRA [30100 series]

Description: This SRA includes the development of methods, systems, and equipment for containing and recovering oil at or from the source and for mitigating flow from a damaged vessel, onshore/offshore pipeline, exploration or production platform, temporarily abandoned (plugged) well, or well-head once a spill has begun. Such technologies include wellhead capping systems, unmanned systems for subsea containment activities, and patching, plugging and sealing systems. This technology is applicable to all geographic/environmental areas (Arctic, terrestrial, water surface, subsurface shallow, and deep and ultra-deep water).

Importance: The logistical difficulties, enormous costs, and limited success experienced during on-water and shoreline cleanup operations make clear the advantages of containing or recovering oil within, near, the source of the flow. Technological breakthroughs arose from experiences acquired during the 2010 *Deepwater Horizon* oil spill incident. Additional advances in this area could provide substantial return on R&D investment to contain/recover oil at the source and thereby reduce the extent of contamination and resulting ecological and socio-economic effects if a spill occurs.

4.3.3.3 Chemical and Physical Behavior Modeling SRA [30200 series]

Description: This SRA includes laboratory research, theoretical research, and field studies aimed at understanding the behavior and characteristics of the full range of petroleum oils. Topics cover behavior and transport in the environment, partitioning of hydrocarbon constituents, and physical interaction with other materials (e.g., rock, sediments, ice). It includes studies of oil behavior and changes throughout the water column in different systems (e.g., riverine, marine). There is particular interest in non-conventional oils such as those produced from the Bakken and Canadian tar sands (diluted bitumen (dilbit) and synthetic bitumen (synbit)). It also incorporates the development and verification of numerical models to predict surface and subsurface movement and weathering (i.e., spreading, evaporation, dispersion, dissolution) of oil spills. This SRA includes methods to provide accurate input data to verify model outputs and development of user-friendly programs to enhance contingency planning and serve as training aides for spill response teams. Models should be available for various spill scenarios at specific locations for different flow and weather conditions to pre-plan potential boom deployment strategies and estimate response resource needs.

Importance: Predicting the trajectory (movement) and the weathering of spilled oil, its resultant physical properties and behavior in the water, and the extent of contamination are all critical to identifying the appropriate mix of spill response equipment and

countermeasures. A fundamental understanding of the fate (chemical behavior and transport) and effects of oil in the environment is critical to effective contingency planning, response operations management, long-term monitoring, and restoration. In addition, knowledge of longer-term fractionation and transport of hydrocarbons, coupled with potential effects on aquatic resources, provides valuable information to help focus monitoring efforts and develop environmentally relevant restoration plans.

4.3.3.4 Oil Spill Detection and Surveillance SRA [30300 series]

Description: This SRA refers to methods and equipment for characterizing and monitoring oil spills pre- and post-implementation of response options, and the detection of unknown discharges. This SRA includes surface and subsurface oil spill surveillance including devices, sensors, and systems for detecting and tracking spills, determining the area and thickness of a slick, and measuring the physical properties of the oil. Examples of equipment considered in this area are: surface spill tracking buoys; airborne remote sensors and data analysis systems; fluorometers and light-scattering sensors; and satellite remote sensing data and on/in-water detection devices with the ability to conduct nighttime and low light recovery operations. It includes research supporting development of monitoring protocols for subsea and surface responses or improvements to existing ones such as the NRT Atypical Use guidance or the Special Monitoring of Applied Response Technologies (SMART) guidance, as applicable. Evaluation of techniques for autonomous sensing operations and reporting from remote locations where logistical challenges limit human accessibility is included.

Importance: Finding and characterizing areas of subsurface or submerged oil in onshore (inland) and offshore waters is a key input to effective oil spill response efforts. Surveillance technologies provide opportunities to locate spills and their source, determine their extent and volume, provide important data to support response operations, and determine the effectiveness of response. The ability to determine concentrations of oil and track slick movements for countermeasures and cleanup planning supports response operations. Measurement of thickness and physical properties allow responders to determine the feasibility of mechanical recovery, ISB, and dispersant use. The data obtained from surveillance can facilitate the efficient deployment of resources for response operations and improve and validate spill behavior models.

4.3.3.5 In- and On-water Containment and Recovery SRA [30400 series]

Description: This SRA includes the development of methods, equipment, and materials for physically containing and removing oil from the surface, in the water column, or on the bottom of the sea/lake/riverbed. This SRA focuses on improving traditional equipment such as booms, skimmers, and sorbent materials, as well as developing new

approaches to surface containment, and equipment and systems specific to containment and recovery of subsurface oils.

Importance: Mechanical recovery is often the preferred option because it physically removes oil from the environment, so it does not pose the potential for additional harm. Containment booms are subject to entrainment and splash over when they encounter certain current velocities or wave heights, thereby reducing their effectiveness. Developing new boom designs could improve oil containment across a wider range of environmental conditions, including ice-infested and brash-ice infested waters. Mechanical recovery is often the most viable recovery option since it is not subject to agency pre-approval requirements (as are the use of dispersant and ISB). The total average on-water recovery effectiveness for larger spills depends upon the type of oil spilled, ambient conditions, and available equipment. Improvements in the speed of skimmer advance and encounter rates, onboard separation/decanting, enhanced abilities in waves, and rapid systems for temporary oil storage of skimmers could significantly improve mechanical recovery efficiencies. Technology advances are also needed for recovery of oil suspended in the water column or located on the sea or riverbeds.

4.3.3.6 Shoreline Containment and Recovery SRA [30500 series]

Description: This SRA covers new methods, treating agents, and equipment for removing oil from shorelines, as well as mitigating the environmental impact of oil that remains. Specifically, it includes water washing and flooding techniques, the use of chemical treating agents, and novel applications of mechanical removal techniques and equipment. It also includes analysis, evaluation, and decision-making (risk, benefits) for the use of active shoreline oil removal techniques versus passive naturally occurring processes.

Importance: Oil spills that impact shorelines often result in oiling of natural resources (e.g., beaches, marshes, coral reefs, mangroves) and man-made structures (e.g., breakwaters, seawalls, piers, vessels). Removing the oil or mitigating the impacts of the oil requires a range of technologies that minimize environmental damage. Implementing technologies also requires knowledge of the relative benefits of foregoing cleanup activities and allowing natural processes to remove the oil.

4.3.3.7 *Dispersants SRA [30600 series]*

Description: This SRA addresses the deployment and use of chemical products designed to interact with marine oil slicks by reducing the oil/water interfacial tension and creating tiny droplets with the aid of waves or other energy sources. Research areas for dispersants include: developing appropriate dispersant applications for cold weather and deep sea environments; increasing dispersant effectiveness for water surface and subsurface applications (e.g., effective on a wider viscosity and emulsification range, calm sea conditions); reducing ecological effects of individual components and the overall

dispersant in the water column; refining vessel, aircraft, and subsea application methods and equipment; developing enhanced monitoring methods and systems for determining the effectiveness of surface and subsea application of dispersants; distinguishing physically versus chemically dispersed oil; studying the distribution and impact of chemically dispersed oil in the environment; and understanding regional variations in dispersant performance and potential environmental impacts. This SRA includes research that enhances the ability to predict dispersant effectiveness on various oil types and at varying application rates, including weathered/emulsified oils and a range of water salinities. This SRA also encompasses studies to determine the suitability of subsea application of dispel rsants in the Arctic region where the unique conditions (e.g., shallow depths, water salinity, ice-infested water, under-ice discharges) could influence their fate and effects. An important supporting activity is the development of an information database on dispersant product effectiveness, application procedures, and effects. Also included in this SRA is research on the potential acute and chronic effects of dispersants on organisms and populations at various depths.

Importance: Dispersants are an important tool in spill response when it is critical to mitigate oil slicks, especially those that are large and offshore. Refinements in dispersant formulations to improve their effectiveness, reduce environmental effects, and/or increase understanding about their potential benefits and risks, can allow dispersants to remain a viable option. This is especially important for large offshore spills and other areas where mechanical techniques fall short in reaching desired levels of effectiveness to remediate spilled oil. Research is needed to address environmental tradeoffs, worker and public health exposures and provide the conditions under which they may be used appropriately. Research is needed to address questions about the potential acute and chronic effects of dispersants on organisms and populations at various depths since dispersants shift the risk from the surface to the water column.

4.3.3.8 In-situ Burning SRA [30700 series]

Description: This SRA addresses equipment and techniques required to ignite and sustain combustion of oil spills on the water, along shorelines, and on land. Also considered is research on intentional wellhead ignition (IWI) as a source control measure. A source of ignition must be present as well as the necessary mix of fuel (e.g., oil) and oxidant (e.g., oxygen) to burn. Because slick thickness is a key variable determining whether the oil will burn, this research area includes development of equipment such as fire-resistant booms and herders to concentrate the slick thickness, and improved ignition devices. This SRA also covers developing knowledge of the conditions under which equipment and techniques can be applied effectively, including evaluation of use in frigid (i.e., Arctic) environments, where cold conditions and ice limit operational effectiveness of mechanical containment and recovery of spilled oil. This SRA also includes research to develop new methods to enhance efficiency and burn weathered, emulsified, and more

viscous oils. Research into the production of residuals including soot and other ISB byproducts, and the techniques and equipment to recover them is also included in this SRA.

Importance: The *Deepwater Horizon* demonstrated that ISB can remove large amounts of oil from the surface of the water. For example, on a single day (June 18, 2010), 16 onwater ISBs removed approximately 60,000 barrels of oil from the Gulf of Mexico (USCG, 2011). This technology also reduces the extent of onshore disposal of recovered oil. It can be an effective method of mitigating spills on land and in coastal areas by removing the spilled oil from the surface to prevent damage caused by certain mechanical removal techniques or longer-term, passive natural degradation processes. In Arctic regions, operators are proposing IWI as a source control measure. Studies are needed on the viability of this technique and the resulting effects of soot deposition on the thickness of snow and ice.

4.3.3.9 Alternative Chemical Countermeasures SRA [30800 series]

Description: This SRA includes the development and use of various spill response chemicals to treat slicks on the surface of the water making oil more amenable to mechanical recovery, ISB, and other techniques. These chemicals include solidifiers, herding agents, elasticity modifiers, shoreline pre-treatment agents, and emulsion treating agents (demulsifiers). Research includes improving chemical formulations, refining application techniques, and conducting studies of effectiveness and environmental effects.

Importance: Alternative chemical countermeasures are not frequently used but, in certain cases, can be very effective in improving oil recovery and mitigating impacts. At present, the countermeasures included in this SRA are typically used on smaller spills close to shore due to the logistics involved. However, new formulations of these agents have the potential to increase their utility. Emulsion breakers used on recovered oil could decrease the amount of material for disposal.

4.3.3.10 Oily and Oil Waste Disposal SRA [30900 series]

Description: This SRA includes study and development of analytical methods, procedures, equipment, and techniques to manage and dispose of oil, oily water, oiled soils, and oiled debris recovered on-water and on land during pollution responses. Specific technologies include waste segregation, temporary storage, solidification and stabilization prior to landfill disposal or recycling, oil reclamation, incineration, and biological treatment (i.e., land farming, composting). It also includes techniques and equipment for onsite oil-water separation, filtration, and decanting operations that reduce the volumes of material to be handled, transported, and disposed.

Importance: Disposal of oil and oiled debris can be a significant problem during major spills, particularly in remote areas. Oil can emulsify (wave action results in water becoming incorporated into the oil, so that it occupies a larger volume, making waste treatment and disposal an even more significant issue. Waste is also generated by decontamination activities, such as cleaning of oiled vessels, booms and skimmers, and mechanical shoreline cleanup equipment. Sorbents are used extensively during oil spill response, and many are not biodegradable. Disposal of decontamination waste includes the oil, water, and cleaning agents, which further complicates waste disposal options. Research is needed to advance recycling opportunities, develop treatment technologies for recovered oil waste, and reduce overall waste.

4.3.3.11 Bioremediation SRA [31000 series]

Description: This SRA includes research and technology to exploit the capabilities of microorganisms and plants to accelerate the rate of degradation of oil in soil and water. Bioremediation is largely an *in-situ* technology as *ex-situ* use requires removal and further manipulations that may have a greater potential for environmental harm. Research methods are needed for nutrient and/or microbial enrichment to accelerate the biodegradation process on land (bio-augmentation). Research is also needed on bioremediation in the presence of dispersants, herders, and other chemical agents in water. In areas such as coastal wetlands, where stranded oil may have penetrated the anaerobic subsurface, topics include wicking oil to aerobic conditions and nutrient enrichment. This SRA also includes the application of bioremediation for more effective response and restoration including phytoremediation (remediation using plants), as longer-term restoration technique.

Importance: Bioremediation may be is used as a polishing step to follow mechanical recovery or other *ex-situ* treatment strategies. It is less intrusive than mechanical recovery, which is especially important in environmental habitats and sensitive areas that could be seriously damaged by equipment.

4.3.4 Injury Assessment and Restoration SRAs

The four SRAs in the Injury Assessment and Restoration Class address the development of strategies for environmental recovery from oil spills by determining the level of effects and their implications on the environmental and sociological resources. These SRAs primarily support the NRDA process as well as the need to improve restoration techniques and determine ways to minimize the adverse effects of response activities.

4.3.4.1 Environmental Effects and Ecosystem Recovery SRA [40000 series]

Description: This SRA includes laboratory research, field studies, and modeling efforts to understand and predict the short- and long-term effects of oil spills at the ecosystem

level. It includes research into the short- and long-term recovery of various types of environments and the chronic effects of oil spills on habitats, species, recovery and rehabilitation of wildlife, and communities. This SRA includes the effects of the oil and the countermeasures and cleanup techniques used to remove it. It also includes research to determine the rate of ecosystem recovery with and without countermeasures and cleanup.

Importance: This research provides important feedback on the effectiveness of past responses, forms the basis for future decision-making during spill response, and provides input for damage assessment, restoration planning, and development of decision support tools. Knowledge of the environmental and ecosystem effects of different response measures provides decision-makers the opportunity to identify and select methods that maximize recovery and reduce the adverse effects of response. OPA 90 Title VII was amended in 2021 to emphasize the need for research on sublethal and acute impacts as well as long-term effects of oil spills, which are addressed by this SRA.

4.3.4.2 Environmental Restoration Methods and Technologies SRA [40200 series]

Description: This SRA includes development of methods and technologies to facilitate and accelerate the recovery of resources following an oil spill. It includes research into the effectiveness of approaches for environmental restoration. It also includes evaluations and comparisons of the factors affecting success of the restoration methods and technologies and studies of previous restoration efforts and natural recovery.

Importance: OPA 90 mandated restoration activities and required that funds obtained through damage assessment and compensation litigation be spent on restoration. However, few proven methods, technologies, or monitoring protocols exist to support restoration activities. Knowing the conditions affecting the success of the methods and technologies provides decision-makers with tools for selecting the approaches that would enhance the chance for successful restoration. OPA 90 Title VII was amended in 2021 to emphasize the need for research on long-term recovery from oil spills, which is addressed by this SRA.

4.3.4.3 Human Safety and Health SRA [40300 series]

Description: This SRA includes studies on the effects of spilled oil and response activities on human health and safety for workers and the public. It includes the study of oil weathering throughout the water column and the potential concerns relative to worker health and safety. It focuses on the development of monitoring instruments, procedures, and processes to inform personnel engaged in response activities, as well as the general public, who could be affected by the spill and response options. It also includes studies of the safety of seafood that can impact commercial and recreational fishing and subsistence seafood use. in a spill area to determine if they are safe to market and consume. Research

on seafood safety may include petrochemical toxicology and profiling, risk analysis, sampling and testing methodology development, and risk communications.

Importance: Protecting the health and safety of responders and the public is the highest priority during a response. Potential hazards include fire and explosion, vapor toxicity, and dermal exposure. Physical health hazards can be acute or chronic. There are processes and procedures that can be implemented to reduce these potential hazards. Some hazards require a greater understanding of how oil behaves to inform the potential concerns relative to worker health and safety. Benzene, for example, can present a potential for chronic health hazards such as leukemia, hence understanding oil weathering would inform the needed levels of protection. Response operations conducted on water or shoreline present inherent dangers such as: trips, falls, and cuts; equipment accidents; working in extreme weather conditions (e.g., heat stroke, freezing); and environmental hazards. Some response options present additional health concerns such as: the chemicals in dispersants and oil and ISB fires. An additional aspect of human health and safety is seafood safety (both fresh and marine waters), which is a complex topic involving sampling and analytical plans, equipment and methods, and data interpretation to assess the potential effects on consumers. Recreational and subsistence use harvesters are a greater concern than the general population when estimating health risks following a spill due to their increased seafood consumption and reliance on local seafood resources. Development of health and safety techniques and equipment to mitigate these hazards helps the incident command meet its fundamental responsibility to safeguard responders and the public.

4.3.4.4 Sociological and Economic Effects SRA [40400 series]

Description: This SRA includes studies on how oil spills and response affect the sociological fabric of communities and their economies. Disciplines encompassed in this research area include sociology, economics, behavioral sciences, political science, and law. It also involves studies on risk communication and community resilience.

Importance: Research is needed to improve communication of risk, decrease scientific uncertainty, and address socioeconomic concerns associated with oil spills. Oil spills and response may cause high levels of stress and psychological trauma, including post-traumatic stress. These effects may begin at the individual level and frequently spread to families, and communities whose culture and livelihood are dependent upon the waters and shorelines near a spill. Unemployment and loss of income are additional stressors on peoples' lives. Oil spills can also adversely affect social relationships and have disastrous effects on specific individuals and communities in areas where livelihoods depend on use of resources. Research that supplies a broad understanding of the human dimensions of oil spill hazards and identifies better ways to engage and share information using risk communication principles enhances future decisions concerning sociological and

economic effects on community stakeholders and assist them in successfully overcoming these obstacles.

4.4 Research Needs

ICCOPR identifies Research Needs during the OPRTP planning cycle through an analysis of several sources, including:

- Reports on research programs and results;
- Analyses of lessons learned from recent oil spill incidents;
- Data and information shared at various workshops, conferences, and technical and policy meetings;
- Development or enactment of new laws or regulations;
- Input shared and collected from correspondence, quarterly meetings, or scheduled public meetings;
- Data calls and public listening sessions to elicit recent publications and research needs from government experts, industry, academia, NRDA Trustees, and other appropriate parties;
- Research projects conducted/managed by industry, academia, and nongovernmental organizations; and
- Forecasts of issues or problems associated with changes or expansion in any aspect of the energy distribution system.

ICCOPR's compiled master list of 570 Research Needs from the FY2015-2021 OPRTP was used as a baseline list for the FY2022-2027 OPRTP. The Research Needs on the list were evaluated and were removed if they were resolved or newly identified needs were added. For the FY2022-2027 OPRTP, ICCOPR removed 14 resolved priority Research Needs through the process described above. Part Two of this OPRTP describes the process used to review the resulting master list of 737 Research Needs to establish 171 priorities.

4.5 Projects

Projects are the specific research experiments and studies conducted by a primary investigator that address a Research Need. Projects involve a methodological study or technology development with assigned budgets, resources, and personnel. ICCOPR tracks projects conducted by any entity, not just those conducted specifically by ICCOPR member organizations. ICCOPR recognizes the value of research projects by other entities and welcomes the research efforts of partners from industry, NGOs, state research programs, research institutions, academia, Indian tribes, and international organizations.

ICCOPR monitors oil pollution research projects from any identified source and classifies identified needs within the Research Categorization Framework by SRA. ICCOPR uses the

lists of projects and information on the research results as a basis for assessing how well the Research Needs from the previous OPRTP were addressed.

5. Knowledge Transfer and Advancement

ICCOPR's goal for the R&T program is to advance information, technologies and regulations that increase the effectiveness of oil spill prevention, preparedness, response, and injury assessment and restoration efforts. The R&T planning process emphasizes and strengthens member agencies' roles and responsibilities to ensure that research advances the capabilities to reduce oil pollution. The degree to which practitioners implement the results of the R&T program depends upon the success of the research and how the results are communicated to the oil spill response community. As part of the program, ICCOPR promotes continuous improvement by monitoring the state of knowledge and adjusting the program to meet changing needs.

5.1 Factors Affecting Research and Technology Program Success

The success of the federal oil pollution R&T program depends on: 1) funding; 2) continuity of research; 3) field testing; 4) regional issues; 5) including new researchers; and 6) public perception. The importance of these factors to the success of the federal program is discussed below.

5.1.1 Funding

A steady funding stream at appropriate levels is a primary factor to support a successful R&T program. In their review of the 1992 OPRTP, the NAS Marine Board (1993) acknowledged the need for steady funding:

"An important unresolved issue is funding. The continued evolution and effectiveness of the plan is in doubt because the additional funding authorized by Congress has not been appropriated. Moreover, little funding under OPA 90 is expected. This short-term funding approach poses a significant barrier to most multi-year research. For example, scientists cannot undertake basic research dealing with the nature of oil and seawater mixtures and their response to mechanical and chemical treatment, oceanic environments, and time, because several years of laboratory work and additional time for field testing would be required."

The Marine Board also noted the problems caused by the boom-and-bust cycle of research and funding efforts for oil spill cleanup technology:

"Research and development related to oil spills follows a boom-and-bust cycle. After catastrophic spills, when the acute effects of oiled beaches, polluted waterways, and dying wildlife are featured in all the media, there is public outcry and political interest, accompanied by calls for action, for more research, and for better prevention and control measures. Later, as acute effects fade, but longer term and less obvious

problems may continue, public interest-and with it political interest-fade. By the time the calls for action are translated into R&D plans, the interest is gone, and the plans typically are neither supported nor funded..."

Similarly, the National Commission on the BP Deepwater Horizon Oil Spill and Offshore Drilling (2011) discussed the continued need for funding at an appropriate level:

"The technology available for cleaning up oil spills has improved only incrementally since 1990. Federal research and development programs in this area are underfunded: In fact, Congress has never appropriated even half the full amount authorized by the Oil Pollution Act of 1990 for oil spill research and development. In addition, the major oil companies have committed minimal resources to in-house research and development related to spill response technology. Oil spill response organizations are underfunded in general and dedicate few if any resources to research and development ..."

"Recommendation: Congress should provide mandatory funding for oil spill response research and development and provide incentives for private-sector research and development."

The U.S. Department of the Interior (2021) describes the need for research to support inland oil spill preparedness:

"The objective for the Inland Oil Spill Preparedness Program (IOSPP) is to improve overall preparedness and the ability to respond to inland oil spills in ways that better protect the Nation's natural and cultural resources, historic properties, and public lands. When an inland oil spill occurs, personnel from the Department's bureaus are often among the first responders, along with State and local responders and the Environmental Protection Agency (EPA) on-scene coordinators. Pre-incident preparation requires contingency planning, including response teams efforts, planning, and inland oil spill drills.

The IOSPP funds are used for a variety of research projects that support the Administration's priorities. For example, the program is working with several USGS Environmental Centers to evaluate the flow, trajectory, and potential impacts of inland oil spills. This information will be used by federal, state, and local responders to inform and prioritize their response actions and to protect sensitive, unique, and publicly-owned land, furthering the goal of protecting land and habitat so as to not lose these habitats to the impacts of spills and releases."

The trends in the oil production and distribution systems are constantly changing, posing new challenges to managing pollution. The ability of R&T efforts to keep pace with the challenges will be affected by long-term funding levels.

ICCOPR does not receive funding for research. Instead, its members fund research using their agency's annual budget appropriations or OSLTF R&T funds. The ICCOPR agencies with access to the OSLTF R&T funds are: the USCG, USEPA, BSEE, and PHMSA, Department of the Treasury, Prince William Sound OSRI, and the Denali Commission.

However, federal budgetary rules count any funds withdrawn from the OSLTF for research purposes against an agency's overall budget, which means that oil pollution research initiatives still must compete against other agency missions to obtain funding. The National Commission on the BP Deepwater Horizon Oil Spill and Offshore Drilling (2011) made the following comment on the funding levels for oil pollution research:

"Specifically, Congress should provide mandatory funding (i.e., funding not subject to the annual appropriations process) at a level equal to or greater than the amount authorized by the Oil Pollution Act of 1990 to increase federal funding for oil spill response research by agencies such as Interior, the Coast Guard, USEPA, and NOAA—including NOAA's Office of Response and Restoration."

While mandatory funding, not subject to appropriations, may be impractical, Federal funding for coordinated research, presumably through ICCOPR, is generally recognized as beneficial to improving prevention of and response to oil spills.

ICCOPR initially used Regional Research Grants authorized by Section 7001(c)(8) of OPA 90 to address oil spill issues. The objective of the Regional Research Program was to "coordinate a program of competitive grants to universities or other research institutions, or groups of universities or research institutions, for the purposes of conducting a coordinated research program related to the regional aspects of oil pollution, such as prevention, removal, mitigation, and the effects of discharged oil on regional environments." Congress authorized funding for the program for the FYs 1991 through 1995, but never again. ICCOPR will consider additional Regional Research Grants if Congress authorizes funding in the future.

5.1.2 Continuity of Research

The ability of research programs or projects to continue is an important factor in successfully addressing oil pollution research needs. Changing agency missions, funding priorities, staffing, or site access may interrupt research programs. Breaks in research continuity, if long enough, can result in a "hiatus effect" where key knowledge or learning opportunities are lost. Studies that measure trends over time (e.g., baseline and impact assessment biological studies, oil fate and effects studies, ocean current monitoring) are particularly vulnerable. The institutional knowledge resulting from research efforts can also be lost when program lapses or changes prompt employees to leave their federal positions.

5.1.3 Field Testing

ICCOPR recognizes that field testing is a valuable tool to validate laboratory results and to study techniques, treatments, and equipment *in-situ*. In 1993, the NAS Marine Board recommended that the Federal R&T program include controlled field experiments that involve a deliberate, limited discharge of oil to advance research areas (e.g., oil dispersants, ISB, incineration, bioremediation). The NAS Marine Board noted that laboratory experiments cannot replicate real-world process interactions and variables, and accidental spills provide limited learning opportunities because data on pre-spill conditions and/or spill volume usually are lacking. An independent report, "Responding to Oil Spill in the U.S. Arctic Marine Environment", also highlighted the need for field testing (NRC, 2014). The report noted that countries such as Norway have consistently supported this type of research by permitting controlled spills when clear research needs, methods, and goals have been identified, and responsible cleanup and monitoring plans have been established.

Field tests may be justified when laboratory or other simulated settings (e.g., test tanks) cannot address specific Research Needs and no other open water research projects have addressed them. Experiments in large test tanks (i.e., Ohmsett) provide opportunities to simulate environmental conditions and bridge the gap between laboratory and *in-situ* experiments; however, they cannot completely replicate actual field conditions. ICCOPR will continue working with policy makers and permitting authorities to explore field testing opportunities.

5.1.4 Building the Next Generation of Researchers

The federal oil pollution R&T program needs an adequate pool of researchers and policy makers interested in research to replace those that are retiring or leaving for other opportunities. College students need to view the oil pollution management and research fields as a viable career path. Interest in pursuing these areas is strongest in the years following a major spill (i.e., *Exxon Valdez*, *Deepwater Horizon*) and decreases as events fade from national consciousness. Thus, generating and maintaining interest by college students about to enter the workforce in oil spill R&T careers is an important element of ICCOPR's efforts.

Several of the ICCOPR member agencies have programs to encourage students to become interested in oil pollution research or management. NOAA and the UNH CRRC educate students on issues related to oil spills and response and work with other university programs to encourage academic interest in the field. Additionally, NOAA administers the RESTORE Act that funded the Gulf Coast Restoration Initiative (GulfCorps) in 2017. From 2017 to 2020, the funds were distributed evenly to the five Gulf Coast states to support existing local Corps hiring of young adults to conduct restoration and conservation

activities to both restore valuable coastal habitats and train young adults in marketable job skills for the growing restoration economy.

The U.S. Coast Guard Academy includes environmental protection and marine safety topics across its curriculum in many forms ranging from drilling technology and petroleum chemistry to the history of spills of national significance. The Marine and Environmental Science major includes specific courses in geochemistry, analytical chemistry, and petroleum and oil spill science. The Engineering Department offers courses focused on the needs of the prevention community. Cadet research projects, which are part of their curriculum, often address oil spill issues.

NASA's DEVELOP National Program fosters an interdisciplinary research environment for students, where applied science research projects are conducted under the guidance of the agency and its partner science advisors. DEVELOP is unique in that young professionals lead projects that use NASA Earth observations to address community concerns and public policy issues, including oil pollution research.

The triannual International Oil Spill Conference (IOSC) Executive Committee, which includes several ICCOPR members, offers a scholarship program, conference mentoring, and student awards to promote interest in oil pollution research.

The American Association for the Advancement of Science (AAAS) offers Diversity, Equity, and Inclusion (DEI) Programs to leverage a diverse and inclusive foundation for science, technology, engineering, and mathematics (STEM) communities and the public to build a nation that values the inclusion of diversity in STEM. The DEI Program provides tools that expand access to STEM education, strengthen and diversify the science and technology workforce, and amplify underrepresented and marginalizes voices within STEM.

ICCOPR also provides annual advice to the NAS GRP on the direction of the GRP program, which includes education and training. A key program objective of the GRP is to support the development of future professionals and leaders in science, industry, health, policy, and education who can apply cross-boundary approaches to critical issues that span oil system safety, human health, and environmental resources.

The DOI's Youth Initiative includes outreach to students at the Ohmsett facility and at the annual Clean Gulf Conference. At the 2014 and 2016 Clean Gulf Conference, several ICCOPR members participated in a day-long outreach session with a local high school's Advanced Placement environmental science class.

Over its 10-year program, GoMRI funded more than 1,200 graduate students, with over 300 of them being recognized as GoMRI Scholars. The GoMRI Scholars Program recognized graduate students and their research to improve the understanding the damage, response, and recovery following the *Deepwater Horizon* oil spill. This program built a community for the next generation of ocean science professionals. However, the 10-year funding for the GoMRI program expired in 2021 and the program was disbanded.

5.1.5 Public Perceptions

The NAS Marine Board observed that public reactions and perceptions can play a significant part in oil spill response decisions, regardless of their scientific validity. Adverse reactions to the use of a technology can lead to political pressures to limit its use. For example, public concerns in 2010 about the use of dispersants during the *Deepwater Horizon* oil spill response prompted interest groups and state agencies to oppose their use. Such opposition increases the need for research to provide additional validation of dispersant safety and efficacy before approval of dispersant applications as a response option.

5.2 Communicating Research and Technology Efforts

Researchers must effectively communicate their results to the broader oil spill research and response communities to provide the greatest benefit from their efforts. ICCOPR uses a variety of mechanisms, discussed below, to transfer research knowledge to stakeholders and to learn of advances by non-federal researchers.

5.2.1 ICCOPR OPRTP

OPA 90 established the ICCOPR OPRTP as the mechanism to inform Congress and the public on the status of oil pollution technologies, research needs and priorities, and agency roles and responsibilities. The 1992, 1997, and 2015 versions of the OPRTP provided ICCOPR's assessments of the state of knowledge at that time. The 2021 version updates the assessment of oil pollution R&T to reflect recent research advancements and changes in oil spill risks. ICCOPR intends for future versions of the OPRTP to continue serving as information sharing documents that provide the current Federal perspective on oil pollution research. ICCOPR plans to update the OPRTP every six years to maintain timely information and perspective on research needs. ICCOPR may publish supplements, if warranted.

5.2.2 ICCOPR Biennial Reports to Congress

Section 7001(e) of OPA 90 requires that ICCOPR submit a report biennially on its activities and those of its members during the previous two FYs and the anticipated activities for the next two FYs. The ICCOPR Biennial Reports to Congress serve as a reference document on ICCOPR activities, member initiatives, and planned activities. Appendices to the reports provide listings of publications by ICCOPR member agencies and descriptions of their research projects. As of the writing of this report the current Biennial Report to Congress is being completed (2020-2021) and the next Report will be drafted for 2022-2023.

5.2.3 ICCOPR Meetings

ICCOPR's standard practice since 2012 is to conduct quarterly membership meetings and special meetings with interested stakeholders. These meetings provide an opportunity for members and outside parties to share information and ideas. Quarterly meetings are mandated by the Elijah E. Cummings Coast Guard Authorization Act of 2020.

The quarterly meetings are conducted in two parts: 1) an open public session, and 2) an internal business meeting session. The public session includes presentations by invited speakers or ICCOPR members about research results and topics of interest to the members and the public. Agenda topics and presentations are selected based on timeliness of the research advancements, meeting themes, and relevance to the member's research programs. The internal business sessions focus on Committee administration and opportunities for members to present agency updates and coordinate and collaborate on their research initiatives. Business meetings may contain information that is pre-decisional and deliberative for agencies. Meeting minutes are published on the ICCOPR webpage maintained by the USCG.

ICCOPR devotes at least one quarterly meeting a year to presentations and discussion of restoration and recovery topics. ICCOPR member agencies such as NOAA, USEPA, and USFWS, have served as members of NRDA Trustee Councils on many major U.S. oil spills, including the *Exxon Valdez* oil spill and/or the *Deepwater Horizon* oil spill, as well as numerous smaller marine and inland spills such as the Enbridge Kalamazoo River incident. The representatives of those agencies provide updates and/or presentations on their agency's NRDA activities as appropriate.

The annual restoration-themed meeting includes an update on the NAS GRP. These updates are consistent with the BP/Transocean settlement agreement that established the GRP and called for annual coordination with ICCOPR. These meetings also include presentations from other restoration entities such as GoMRI (now disbanded), the NOAA RESTORE program, or State recovery and restoration programs. ICCOPR also conducts an annual special meeting with the PWSRCAC during their annual visit to Capitol Hill, which provides an opportunity to discuss recovery issues from the *Exxon Valdez* oil spill. ICCOPR may conduct special meetings with outside organizations to discuss their issues and share oil pollution related information as well as special public meetings when needed to identify areas of concern for future oil pollution research.

5.2.4 Meetings with Other Entities

ICCOPR representatives participate in meetings with industry, state governments, NGOs, associations, academia, and other nations to exchange information and promote collaboration and cooperation. Stakeholders frequently ask ICCOPR to present federal

research priorities and initiatives. ICCOPR will continue participating in these meetings and encourage the entities to address the ICCOPR OPRTP Research Needs.

5.2.5 Demonstration Projects

Section 7001(c)(6) of OPA 90 directed ICCOPR to conduct Port Oil Pollution Minimization Demonstration Projects in New York, New Orleans, and Los Angeles/Long Beach. The Great Lakes Oil Pollution Research and Development Act of 1990 amended OPA 90 to include a fourth demonstration in ports of the Great Lakes. ICCOPR conducted two demonstration projects in New Orleans (December 1994) and New York (October 1995). After these first two projects were completed, the USCG determined that they were cost prohibitive and ICCOPR agreed that these objectives could be met through other means. Since 1995, ICCOPR has addressed the objectives through interagency participation in, and support for, regularly scheduled domestic and international oil spill conferences (i.e., IOSC, Interspill, Spillcon, Clean Gulf, Clean Pacific).

In 2017, ICCOPR member agencies participated in an all-day series of technical demonstrations of oil spill response capabilities at the 2017 IOSC in Long Beach, California, led by BSEE. The theme of the program was "The Evolution of Oil Spill Response." The demonstrations provided an interactive tour of the evolution of response technologies over the previous 25+ years. The tour consisted of six stations; each station had a presentation by engineers, scientists, and spill responders. Participants were able to view live and simulated demonstrations, video footage, and photos of equipment. ICCOPR members organized a similar technical demonstration for the planned 2020 IOSC, but the demonstration was cancelled when the conference was postponed to 2021 and changed to a virtual format due to the COVID pandemic.

ICCOPR and its member agencies will consider future demonstrations of response technologies within budgetary considerations.

5.2.6 Conferences

Participation in conferences is an important way to communicate research results, showcase technology, and provide opportunities for researchers and response professionals to interact. ICCOPR and its member agencies sponsor, support, and participate in several oil spill-related conferences domestically and internationally. Primary conferences promoted by ICCOPR include:

- International Oil Spill Conference (triennial in U.S.),
- Interspill (triennial in Europe),
- Spillcon (triennial in Asia Pacific),
- Clean Pacific (biennial) and Clean Gulf Conferences (annual),
- Offshore Technology Conference (annual),
- Arctic Marine Oil Spill Program Technical Seminars (annual),

- Society of Environmental Toxicology and Chemistry (annual),
- Gulf of Mexico Conference (being established in 2022).

The domestic and international conferences include technical programs and equipment tradeshows that present the latest issues, products, and technologies available for oil spill and hazardous materials response, spill prevention, marine salvage, cleanup and remediation, professional services, and regulatory compliance.

API and the IOSC Executive Committee, which includes several of the ICCOPR agency representatives, worked to make all papers presented at the IOSC since its inception in 1969 available free of charge on the internet (https://meridian.allenpress.com/iosc). This service provides a wealth of information specific to the oil spill research community.

GoMRI founded and sponsored the Gulf of Mexico Oil Spill and Ecosystem Science (GoMOSES) conference starting in 2013. Starting in 2022, the annual GOMA All Hands Meeting, the annual GoMOSES Conference, and the triannual State of the Gulf Summit will be combined to form the Gulf of Mexico Conference.

5.2.7 Workshops and Seminars

Workshops and seminars are widely used by the oil pollution control community to bring together professionals to discuss specific topics and challenges. ICCOPR member agencies sponsor workshops on a wide variety of topics that address priority research issues.

5.2.8 Publications

Researchers funded by ICCOPR member agencies are encouraged to publish in peer reviewed journals, conference proceedings, books, and special reports. Literature from researchers within the oil spill community, NGOs, and academic scientists and engineers are particularly valuable. Research published in peer-review journals, especially ones with high impact factors, also have value in oil spill litigation cases. Examples of high impact factor peer-review journals and publications that address marine pollution topics include, but are not limited to:

- Applied and Environmental Microbiology,
- Environmental Science & Technology,
- Environmental Toxicology and Chemistry (SETAC),
- Human and Environmental Risk Assessment,
- Journal of Toxicology and Environmental Health,
- Marine Pollution Bulletin,
- Journal of Environmental Monitoring,
- Nature,
- Journal of Marine Science and Engineering,
- Science, and

Water Research.

5.2.9 Newsletters

ICCOPR monitors newsletters published by many organizations that present their activities, highlight specific programs or initiatives, and summarize advancements in R&T. In addition, several of the ICCOPR member agencies publish newsletters addressing elements of their oil pollution research missions.

5.2.10 Internet and Social Media

ICCOPR and its member agencies use the individual websites, blogs, and social media on the internet as tools to provide oil spill research results and news to stakeholders and other users. ICCOPR maintains an internet site (https://www.dco.uscg.mil/ICCOPR/) to: share documents, provide links to other programs and resources, distribute research reports, announce conferences and other events, and provide news about research developments.

5.3 Monitoring the Status of Oil Pollution Technologies

The 2015-2021 version of the OPRTP marked a new baseline in ICCOPR's oil pollution research planning efforts, documenting the status of oil pollution Research Needs at the start of the planning process. Throughout each planning cycle, ICCOPR tracks research projects and publications conducted by members, federal and state partners, NGOs, academia, international contributions, and industry. ICCOPR uses the Oil Pollution Research Characterization Framework and research protocol described in Chapter 6 of this OPRTP to compile information on studies that address current and future priority Research Needs.

ICCOPR assesses the compiled information to determine the degree to which the priority Research Needs from the previous plan were addressed and then develops a new set of research priorities for the subsequent planning period. ICCOPR may also issue supplements to the OPRTP during a planning cycle to address emerging Research Needs that increase in priority. ICCOPR may periodically review after action reports, Government Accountability Office (GAO) reports, and other sources of identified gaps to inform the Oil Pollution Research Characterization Framework for future research needs.

PART TWO – ESTABLISHING RESEARCH PRIORITIES

6. <u>Oil Pollution Research Needs Identification and</u> Prioritization Process

During the development of the FY 2015-2021 OPRTP, ICCOPR established a Research and Technology (R&T) Workgroup with representatives from BSEE, USDOE, USEPA, NOAA, and USCG overseen by the ICCOPR Executive Director. The R&T Workgroup developed a process to identify and prioritize Research Needs, which included defining the Research Classes, SRAs, and developing the final language of each Research Need. This effort led to the development of a proposed list of priority Research Needs to be reviewed and approved by the larger ICCOPR membership.

For this OPRTP update, a similar R&T Workgroup was formed with representation from the same federal agencies. Subject Matter Experts (SMEs) from PHMSA, USDOE, and BSEE were included to address specialized topics. The R&T Workgroup used the identification and prioritization process to guide the OPRTP update. They updated the process to include an evaluation of the priority Research Needs published in the previous OPRTP and engaged the public through listening sessions and a data call. This chapter describes the systematic process used by the R&T Workgroup to identify and prioritize the nation's oil pollution Research Needs for 2022 - 2027. Sections 6.1 and 6.2 describe the elements of the process (Figure 6-1).

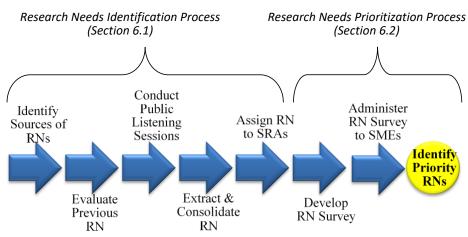


Figure 6-1 Major Steps in the Research Needs (RN) Identification and Prioritization Processes

6.1 Research Needs Identification Process

The Research Needs identification process consisted of five steps: 1) identification of research needs sources; 2) SME Research Needs evaluation; 3) public listening sessions; 4) extraction and consolidation of Research Needs; and 5) assignment of Research Needs to SRAs and SRA Subcategories (Figure 6-1).

6.1.1 Identification of Sources for Research Needs

The R&T Workgroup conducted an extensive literature review and a public data call to identify any updates to the list of sources used to identify Research Needs for the 2015 OPRTP, which included sources prior to 2013. The current data call and literature review were focused on identifying sources published between 2013 and 2020. Sources identified after 2020 will be evaluated in the next planning cycle. For the purposes of this plan, ICCOPR defined sources as: incident case studies; published papers; research reports; workshop or meeting proceedings; white papers; lessons learned; and agency or organizational opinions.

The 2020 data call was initiated with NRDA Trustees, government, industry, tribal and academic experts to collect Research Needs. An extensive literature search was conducted in which sources were reviewed and cataloged into an Excel database if they included research recommendations. Examples of new sources reviewed included: oil spill incident after-action reports; the previous versions of the OPRTP; CRRC workshop reports; ICCOPR public meeting transcripts; interagency reports; research solicitations and publications.

A searchable database recorded source title, abstract/summary and applicable web link. Within the database, each source was sorted under the applicable SRAs and Subcategories.

Although it was not possible to review every source of oil pollution Research Needs since 2013, ICCOPR views the sources used in this plan as representing a comprehensive list. The original list of potential Research Needs and associated sources is included in **Appendix B**. It is important to note that the Research Needs presented in this database have not been processed or reviewed by ICCOPR and are considered source/raw data. The final list of Research Needs can be found in Chapter 9 of this OPRTP.

6.1.2 Subject Matter Expert (SME) Research Needs Evaluation

There were 150 priority Research Needs identified in the 2015 OPRTP across 25 SRAs. The R&T Workgroup identified federal SMEs to evaluate each Research Need listed in the previous OPRTP to determine if the need was still relevant or if research published during the plan's cycle filled the identified gap. Each SME was supplied a list of literature specific

to their assigned SRA or Subcategory (Section 6.1.1) and scored the 2015 – 2021 Research Needs using a uniform rubric (Table 6-1).

Table 6-1 Uniform Research Need Evaluation Rubric

	Score 1	Score 2	Score 3
Status	Score 1 - Little to no progress	Score 2 - Some progress, but more is needed	Score 3 - Sufficient research has beendone and is no longer a Research Need
Next Steps	Score 1 - Still an active Research Need and will be included in the newest survey	Score 2 - Only specific research gaps within the Research Need will be included inthe newest survey – not the entire Research Need	Score 3 - This Research Need will be deemed complete and will not be included in future evaluations
Feedback	Score 1 - None	Score 2 - Required – what specific research gaps still exist within the Research Need	Score 3 - None

If a Research Need was scored 1, it was active and included in the prioritization process. If a Research Need was scored 2, it was updated to identify the continuing gaps and included in the prioritization process. If the Research Need was scored 3, it was not included in the prioritization process. Forty-six Research Needs scored 1, 90 Research Needs scored 2, and 14 Research Needs scored 3 (Table 6-2).

Table 6- 2 Research Needs Completed from 2015 - 2021 OPRTP

SRA	Subcategory	Research Need
Vessel Design	N/A	Develop improved analytical tools (procedures, computer
SRA		models, and software) to evaluate performance of structures
		in collisions, allisions, and groundings, so that estimates of
		damage extent and loss of oil-tight boundaries are available.
Rail & Truck	N/A	Analyze hazards and develop corresponding mitigation
Transportation		methods/technologies for head space gases in tank cars.
SRA		
Pipeline	Materials*	Evaluate the performance, reliability, and failure mechanisms
Systems SRA		of the use of composites technology for pipelines.
Pipeline	Integrity*	Improve and develop in-line inspection to locate and size
Systems SRA		defects in girth welds and long seam defects including cracks
		in electric resistance welded pipe.
Pipeline	Integrity*	Assess the remaining integrity of pipelines that have multiple
Systems SRA		different anomalies in proximity.

Pre-spill Baseline Studies SRA	Oceanographic and Geological Baselines	Develop methodologies for using baseline flow characteristic data (such as tidal energy mapping and other energy sources) to support shallow water inlet protection strategies during oil spills.
Chemical and Physical Modeling and Behavior SRA	Oceanographic Models	Link ocean circulation models to observations (e.g., ocean observing systems) to better incorporate real-time data.
Dispersants SRA	Impacts	Collect existing dispersed oil toxicity data and studies to aid in risk-based decision-making regarding use of dispersants at spills.
Dispersants SRA	Fate	Develop studies to quantify the weathering rates and final fate of chemically dispersed vs. physically dispersed oil droplets under different scenarios.
Dispersants SRA	Subsurface	Develop conditions of operability for dispersant use in the subsea, including the characteristics of the most effective dispersant, application methods, and dispersant to oil ratios.
Dispersants SRA	Subsurface	Conduct research involving the application of dispersants at high pressure and low temperatures including quantifying the mixing energy at the wellhead
Bioremediation SRA	N/A	Develop an improved understanding of bioremediation processes with a wider range of conditions/environments (e.g., cold water), multiple types of oil, nutrient enrichment, toxicity, and eutrophication.
*Sociological and Economic Impacts SRA	Human Impacts	Study the resilience of social-ecological systems to environmental disasters, including the degree of impact on human well-being from ecosystem services losses.
*Sociological and Economic Impacts SRA	Human Impacts	Study the effects of media and community groups in shaping individual and public perceptions of a spill's impact.

^{*} The Subcategories for the Pipeline Systems SRA have been updated. Materials and Integrity are the previous names of two Subcategories under Pipeline Systems in the 2015 OPRTP. The three new Subcategories are Threat/Damage Prevention, Leak Detection, and Anomaly Detection/Characterization. Additionally, the SRAs Environmental Impacts and Ecosystem Recovery, and Sociological and Economic Impacts have been updated to Environmental Effects and Ecosystem Recovery, and Sociological and Economic Effects.

6.1.3 Data Call

The R&T Workgroup initiated a public data call in October 2020 with government experts, industry, academia, NRDA Trustees, and other appropriate parties to elicit research publications since 2013. Participants in the data call received an excel workbook made up of four separate worksheets to document publications (one for each Research Class). Users inputted the published report/paper title, agency affiliation, collaborative agency (if applicable), weblink to publication, citation, and a three-sentence synopsis description.

For each publication submitted, users selected the appropriate SRA, Subcategory (if applicable), and indicated if the publication addressed one or more of the 2015 OPRTP Research Need priorities. Over 60 agencies, organizations, and researchers participated in the data call resulting in 1,344 submitted publications and reports.

6.1.4 Public Listening Sessions

The R&T Workgroup hosted two public listening sessions in December 2020 to provide an opportunity for participants to directly submit Research Needs rather than only sources of Research Needs that were being collected under the data call. To initiate the sessions, input forms were sent to NRDA Trustees and government, industry, tribal and academic experts. Each submitted proposed Research Need on the input form had to be supported by literature and a detailed explanation as to why it should be considered as a priority Research Need.

Submitters could present their proposed Research Need(s) to the R&T Workgroup at an optional public listening session. Out of 63 submitters, 24 presented a brief overview of their Research Needs(s). To limit bias, the presenters could not observe the other presentations and each presenter had to adhere to strict constraints during their presentation. The R&T Workgroup did not ask questions of the presenters during the sessions. As the presentations were optional, there was no advantage to those who gave a presentation over those who did not. All proposed Research Needs that were supported by relevant literature sources were included in the prioritization process.

6.1.5 Extraction and Consolidation of Research Needs

Every source from the data call and literature review was analyzed to determine if it contained Research Needs. Over 2,000 Research Needs were identified from these two efforts. An additional 136 Research Needs were identified from the SME evaluations of the 2015 OPRTP as needing additional research. There were 214 proposed Research Needs submitted via the public listening sessions. The over 2,350 Research Needs were consolidated by eliminating duplicates. The final list consisted of 737 separate proposed Research Needs for inclusion in this plan, almost 200 more than the 2015 OPRTP.

6.1.6 Assignment of Research Needs to an SRA

The last step in the identification process involved assigning each of the proposed 737 Research Needs to one of the SRAs or Subcategories described in Chapter 4. The decision to use this approach was based on the experience of UNH Survey Center experts (managers of the survey) who indicated that "survey fatigue" often occurs if a participant is asked to answer a large number of questions, thus affecting the validity of the results.

6.2 Research Need Prioritization Process

The Research Needs prioritization process followed the process used in developing the 2015 OPRTP. The process included development of a survey (Figure 6-1) that could be distributed to SMEs (e.g., scientists, policy makers) familiar with current oil spill research. The survey results helped ICCOPR identify and prioritize the proposed Research Needs within each SRA. The majority of SMEs were federal. However, in some SRAs, there were not enough federal SMEs so state agency, academic, or industry experts were included. There was no SRA or Subcategory in which the number of non-federal SMEs exceeded the number of federal SMEs.

Appendix C provide the survey technical report. The R&T Workgroup compiled a set of proposed priority Research Needs for the SRAs and Subcategories and presented them to the whole ICCOPR for approval. The ICCOPR members approved the SRAs and Subcategories at the June 2021 Quarterly meeting.

6.2.1 Development of Research Needs Survey

The R&T Workgroup developed a series of key questions that reflected the various aspects of the research process and selected the following questions for the survey:

Question 1: How important is it that we solve this Research Need to the advancement of {applicable Research Class}? (Via sliding scale)



Question 2: Using the definitions below, please estimate where this Research Need fits in this spectrum of basic to applied research? (Via sliding scale)

<u>Applied Research</u> seeks to answer specific questions to solve practical, real-world problems. The knowledge acquired may have commercial objectives (e.g., products, procedures, services).

<u>Basic Research</u> seeks to answer why, what, or how questions to increase the understanding of fundamental principles. The goal is to expand knowledge and the research may not result in a solution to a practical problem.



Question 3: How likely is it that this Research Need can be completely addressed within the next six years? (Via sliding scale)



Question 4: Are there any research needs related to this subject area that you feel need to be addressed, but were not on this list? (Answers via text box)



The UNH Survey Center built and designed the survey instrument, in conjunction with the CRRC, who worked closely with the R&T Workgroup (**Appendix C**). A total of 58 separate surveys were developed, one for each SRA or Subcategory.

6.2.2 Administration of Survey to SMEs

The R&T Workgroup recruited 410 SMEs to provide at least four SMEs with knowledge and expertise in each of the SRAs and Subcategories. The SMEs include 213 federal and 97 non-federal employees to avoid Federal Advisory Committee Act (FACA) issues. Responses were received from 212 of these experts resulting in a 55% response rate. The UNH Survey Center administered the confidential survey, tabulated the scores, and provided the results to the R&T Workgroup.

6.2.3 Processing of Survey Results

A mean and standard deviation were calculated from the SMEs' responses for each of the questions (i.e., raw data). In addition, a weighted mean and standard deviation were calculated for each Research Need. The scheme placed higher weights on the questions the R&T Workgroup believed were more relevant to the overall importance of the Research Need.

- 1. How important is it that we solve this Research Need to the advancement of {applicable Research Class}? Weighting **60%**
- 2. Using the definitions below, please estimate where this Research Need fits in this spectrum of basic to applied research? Weighting **30**%
- How likely is it that this Research Need can be complete addressed within the next six years? Weighting 10%

6.2.4 Identification of Top Priority Research Needs for Each SRA

The R&T Workgroup's iterative process to select the recommended priorities consisted of the following steps:

- Review statistical ranking and analysis of survey results (i.e., the raw and weighted means and the standard deviations). The R&T Workgroup used these initial rankings to start their discussions.
- Review missing Research Needs. Several SMEs identified potentially missing Research Needs in their responses to Question 4. The R&T Workgroup reviewed the suggestions and determined whether a different SRA or Subcategory already included the Research Need. The R&T Workgroup added newly identified Research Needs to the appropriate SRA or Subcategory and assigned an appropriate rank based on the members' expert opinions.
- Consolidate Research Needs. In many cases, an SRA or Subcategory listed similar Research Needs. The R&T Workgroup reviewed these similarities and consolidated them, where appropriate. The draft ranking was adjusted to reflect the importance of the consolidated Research Need.
- Determine top three recommended priority Research Needs. The R&T Workgroup agreed upon the top three suggested priority Research Needs for each SRA and Subcategory.
- Develop the final description of each recommended priority Research Need. The R&T Workgroup reviewed the language of each SRA, and the associated priority Research Needs to ensure they were clearly articulated and consistent with the definition.
- Obtain ICCOPR member feedback. The R&T Workgroup sent its draft list of priorities to all ICCOPR members for review and comment. The R&T Workgroup adjudicated the comments through discussions with commenting and dissenting members and a meeting of the R&T Workgroup.
- Complete the recommended priorities. The R&T Workgroup made its final edits to the recommendations based on the comment adjudication process in September 2021. ICCOPR adopted the top three priority Needs for each SRA and SRA subcategory as presented in Chapter 9.

7. <u>Assessment of Oil Spill Technologies and Noteworthy Oil Spills</u>

This chapter provides an assessment of oil spill technology advances since the 2015 OPRTP. It also reviews noteworthy oil spills describing the incident, significant causal factors, response operations, and identified Research Needs.

7.1 Oil Groups

Title 33 of the Code of Federal Regulations groups oil types into five categories (33 CFR § 155.1020). Non-persistent oils, or Group I, are petroleum-based oils that consist of hydrocarbon fractions: "at least 50% of which by volume, distill at a temperature of 340 C (645 F); and at least 95% of which by volume, distill at a temperature of 370 C (700 F)" (Navigation and Navigable Waters, 2016). The oil groups have different levels of acute and long-term toxicity to species and ecosystems and require different response and mitigation strategies after a spill. Group I oils are highly volatile, evaporating in 1-2 days, and include gasoline and condensate. All petroleum-based oils that do not meet the criteria for non-persistent oils are classified as persistent oils (i.e., Group II – V oils).

- Group II oils have a specific gravity of less than 0.85 and are moderately volatile, leaving a residue of up to one-third of the spill amount after a few days (e.g., diesel, No.2 fuel oil, light crudes) (NOAA, 2020a).
- Group III oils have a specific gravity equal to or greater than 0.85 and less than 0.95 and are moderately volatile (e.g., most crude oils and intermediate fuel oil (IFO) 180) (Navigation and Navigable Waters, 2016).
- Group IV oils have a specific gravity equal to or greater than 0.95 and less than or equal to 1.0 (e.g., heavy crude oils, No. 6 fuel oil, Bunker C) and exhibit no evaporation or dissolution and weather slowly (NOAA, 2020a).
- Group V oils include slurry oils, residual oils, and non-floating oils that have a specific gravity greater than 1.0 and sink quickly in water (i.e., little evaporation) (Navigation and Navigable Waters, 2016).

7.2 Assessment of Current and Emerging Technologies

7.2.1 Bioremediation

Bioremediation can treat oil-contaminated soils by using oil-degrading microorganisms. A study by Brown et al (2016) examined how bioremediation methods can be employed to encourage natural biodegradation processes (biostimulation), supplement natural processes with oil-degrading bacteria (bioaugmentation) and monitor natural processes (natural attenuation). Bioremediation's effectiveness is dependent on the site characteristics. It can be applied in place (*in-situ*) or to excavated soil off-site (*ex-situ*). *In-situ* technologies are more cost-effective, but delivery of supplements uniformly is often difficult. *Ex-situ* technologies provide more control, but soil excavation can be costly and may increase exposure to contaminants.

Recent bioremediation technology advances include:

- Genome Repository of Oil Systems: An Interactive and Searchable Database that
 Expands the Catalogued Diversity of Crude Oil-Associated Microbes (Non Federal): This study developed a searchable genomic database of documented
 microbial populations in natural oil ecosystems and oil spills including underlying
 physicochemical data and geographic distribution patterns.
- "Candidatus Macondimonas diazotrophica", a Novel Gammaproteobacterial
 Genus Dominating Crude-Oil-Contaminated Coastal Sediments (Non-Federal):
 This project studied the metagenome-guided isolation of a novel organism that
 represents a phylogenetically narrow group of previously uncharacterized, crude
 oil degraders, which could be used as a model organism when studying
 ecophysiology responses to oil spills.
- Diverse, Rare Microbial Taxa Responded to the Deepwater Horizon Deep-Sea
 Hydrocarbon Plume (Non-Federal): This project documented previously
 unrecognized diversity of related hydrocarbon degrader taxa to describe their
 spatio-temporal distribution in the Gulf of Mexico, near the Deepwater Horizon
 discharge site to determine how environmental factors shape the ecologically
 relevant dynamics of microbes.

7.2.2 Skimmers

A skimmer is used to mechanically recover oil from the water's surface. Skimmers can be self-propelled, used from shore, or operated from vessels. There are three main types of skimmers: weirs, oleophilic (oil-attracting), and suction. Each skimmer has advantages and disadvantages depending on the type of oil being recovered, sea conditions, and presence of ice or debris in the water (USEPA, 2020a). To recover oil: weir skimmers use a dam or enclosure positioned at the oil/water interface; oleophilic skimmers use belts, disks, or continuous chains of oleophilic materials to blot the oil from the water surface; and suction skimmers suck oil through floating devices and pump it into storage tanks (USEPA, 2020a).

Recent skimmer technology advances include:

- Evaluation of Skimmer Performance in Diminishing Oil Slick Thicknesses (BSEE): This project tested different skimming systems with varying oil slick thicknesses to better understand the relationship between oil recovery rates and efficiencies as a function of oil slick thickness.
- ASTM F2709-08 Testing of Skimmer Systems at Ohmsett Facility (BSEE): This project conducted performance tests of different skimming systems to better understand the relationship between manufactures' published capacity rates those obtained using testing to a prescribed standard.

Oil Skimmer Test during 2017 Arctic Technology Evaluations aboard the CGC
HEALY (USCG): The evaluations tested different skimmers' performances in open
and ice infested waters. The evaluations focused on: 1) testing the efficiency of a
user controlled self-propelled skimmer in ice vs. a skimmer dipped into icy water
by a crane, and 2) determining if maneuvering a vessel was improved with new
skimmers technology, when compared to conventional skimmers.

7.2.3 Sorbents

Sorbents are insoluble materials used to recover liquids through absorption and/or adsorption. In oil spill response, sorbents need to be oleophilic (oil-attracting) and hydrophobic (water-repellent). Sorbents are used to remove small amounts of oil in places where other equipment, such as skimmers, cannot access. Sorbents are divided into three categories: natural organic (e.g., peat moss, hay, sawdust); natural inorganic (e.g., clay, perlite, vermiculite, sand); and synthetic (e.g., polyurethane, polyethylene, polypropylene). Their effectiveness depends on the characteristics of the sorbent, oil type, rate of absorption/adsorption, oil retention, and ease of application (EPA, 2016).

Recent sorbent technology advances include:

- Assessment of Innovative Sorbents (BSEE): This project compiled data on commercially available sorbents, conducted a comprehensive review of research and development, and identified new and emerging technologies. The assessment included organic, inorganic, and synthetic sorbent materials.
- Practical Oil Spill Recovery by a Combination of Polyolefin Absorbent and Mechanical Skimmer (BSEE): This project explored the use of a recently developed polyolefin oil superabsorbent (i-Petrogel) that can effectively stop crude oil weathering processes in open water.

7.2.4 Solidifying Agents

Solidifying agents are chemicals that react with oil to form rubber-like solids (EPA, 2020b). These agents can be applied by hand and left to mix on their own, or mixed using high pressured water streams (EPA, 2020b). The solidified oil is removed from the water using nets, suction equipment, or skimmers. An advantage of solidifying agents is that they can be used in moderately rough sea conditions, where the wave energy increases the mixing and results in greater solidification (EPA, 2020b). A disadvantage is that a large quantity (up to three times the volume of oil) needs to be applied to the spill area (EPA, 2020b). For larger spills, it may not be practical to store, move, and apply such large quantities of material (EPA, 2020b).

Recent solidifying agent technology advances include:

- Development of a Testing Protocol for Oil Solidifier Effectiveness Evaluation (USEPA): This project tested the oil removal efficiency of solidifiers using three testing protocols to determine the protocol with the least amount of free oil remaining in the water after treatment.
- Characterization of Solidifiers Used for Oil Spill Remediation (USEPA): This
 project studied the physical and chemical composition of oil spill solidifiers and
 correlated their properties with product effectiveness to determine the desirable
 characteristics in a good solidifier.

7.2.5 Dispersants

Dispersants are chemicals that contain surfactants and/or solvent compounds that create into small droplets so the oil can be more readily biodegraded (EPA, 2020c). Dispersants move the oil from the water's surface into the water column, making it less likely that shorelines and coastal ecosystems will be impacted (EPA, 2020c). Dispersants are most effective when applied directly following an oil spill, before the oil has started to evaporate and when there is sufficient mixing energy (e.g., wind, waves) (EPA, 2020c). The effectiveness of dispersants also depends on the type of oil and environmental conditions (e.g., salinity, temperature).

Recent dispersant technology advances include:

- Validating and Expanding the Dispersant Spray Drift Decision Support Tool
 (BSEE): This project validated assumptions associated with the Dispersant Spray
 Drift (DSD) tool, which is intended to help decision-makers identify operational
 windows and setback distances based on weather conditions, aircraft type,
 dispersant spray system and release rate. The project also expanded the DSD to
 include different oil spill response aircraft and add concentration contours to the
 output display to improve the user interface.
- Oil Composition vs. Dispersant Effectiveness (BSEE): This project investigated how oil composition (e.g., concentration of saturates, aromatics, resins, and asphaltenes) and viscosity affect dispersant effectiveness.
- Assessment of Dispersant Effectiveness using Ultrasound to Measure Oil Droplet
 Particle Size Distributions (BSEE): This project developed acoustic techniques to
 measure dispersed oil droplet size in-situ and monitor the efficacy of subsea
 dispersant application.
- Determine the Relative Efficiency of Various Surface Dispersant Delivery
 Techniques/Systems (BSEE): This project developed a technology selection guide
 to help decision-makers determine the relative effectiveness of dispersant
 delivery techniques/systems based on various spill characteristics and delivery
 system capabilities.

Characterizing Dispersant Effectiveness of Crude Oil at High Salinities:
 Implications for Subsea Spill Preparedness (USEPA & BSEE): This project evaluated the influence of salinity on dispersant effectiveness for different oils and dispersants. It also characterized dispersant effectiveness during simulations of high-velocity subsea releases of oil injected with dispersants.

7.2.6 *In*-Situ Burning (ISB)

ISB is the controlled burning of spilled oil on water and land. When conducted properly, ISB can reduce the amount of spilled oil and eliminate the need to collect, store, transport, and dispose of recovered material (Brown, 2016). There are many environmental factors that may prevent the use of ISB including its oil thickness, waves, winds, currents, and emulsification (NOAA, 1997). Other operational factors, such as risks to human health and natural resources (e.g., from smoke), can also prevent insufficient use (NOAA, 1997).

Recent ISB technology advances include:

- Low Emission Combustor System for Emulsified Crude Oil (BSEE & US Navy): This
 project advanced the technology readiness level of a low emission, low pressure
 atomization, and combustor system for emulsified crude oil by developing and
 refining a flow blurring atomizer spray burner.
- Efficient Remediation of Oil Spills Over Water Using Fire Whirls (BSEE): This project tested the burning of liquid fuels on water in a traditional pool fire and a controlled fire whirl to better understand the role of fire whirls to develop faster, cleaner, and more efficient ISB.
- Interface Insulation Systems for Enhancing *In-Situ* Burning (BSEE): This project investigated concepts that change the oil/water interface beneath a burning oil slick, reduce the amount of burn residue, and prevent residue from sinking.
- Analysis of Emissions and Residue from Methods to Improve Combustion Efficiency of *In-Situ* Oil Burns (USEPA & BSEE): This project conducted real-time air emissions and residue testing to characterize combustion efficiency.
- Freshwater In-Situ Oil Burning (USCG & US Navy & USEPA): This project conducted a series of tests using crude, residual fuel, and "bunker" oil to understand the physical and chemical processes involved in freshwater ISB.

7.2.7 Remote Sensing

Remote sensing is the process of detecting and monitoring the physical characteristics of an area by measuring its reflected and emitted radiation from a distance (USGS, n.d.). It is an essential part of oil spill response operations to determine the spill extent, location, and emulate the suitability of response countermeasures. General applications of oil spill remote sensing data include: oil spill mapping, slick detection, and surveillance, gathering legal evidence, and slick trajectory determination (Fingas, 2018).

Recent remote sensing technology advances include:

- **Development of an Oil Thickness Sensor (BSEE):** This project developed two sensors designed to measure the thickness of different oil slicks on water and wirelessly communicate information in near real-time.
- Deepwater Horizon Lessons Learned Methodology and Operational Tools to Assess Future Oil Spills (BSEE & NOAA & NASA & USEPA): This project compared the ability of different remote sensing platforms to detect and quantify surface oil and verify that anomalies in images corresponded with observable oil slick features.
- Optical Monitoring of Subsea Blowout Droplets and Subsea Dispersant Efficacy
 (BSEE): This project analyzed data from an optical *in-situ* imaging system (SilCam)
 for use in subsea blowouts. The project used data obtained during a series of large-scale tests releasing mixed oil and gas.
- Estimating Oil Slick Thickness with LiDAR (Light Detection and Ranging) Remote
 Sensing Technology (BSEE & USEPA & US Navy): This project conducted
 controlled surface and subsurface oil release experiments to assess and evaluate
 the capabilities and limitations of LiDAR to detect and characterize oil thickness
 and oil/water emulsions. The project also developed and validated protocols and
 algorithms using LiDAR, optical, and acoustic data sets to differentiate oil types
 and estimate oil thickness.

7.2.8 Autonomous Underwater Vehicles (AUVs)

AUVs are unmanned, untethered, programable vehicles that can be used to: map the ocean floor; identify environmental data, navigation hazards, and geologic formations; explore shipwrecks; and inspect offshore infrastructure. The data collected by the AUV is downloaded and processed when the vehicle is retrieved. AUVs do not rely on human operators; some can communicate with the operators via satellite signals or underwater acoustic beacons (WHOI, n.d.).

Recent AUV technology advances include:

- Three-Dimensional Mapping of Dissolved Hydrocarbons and Oil Droplets using a
 REMUS-600 (Remote Environmental Monitoring Unit) AUV (BSEE & NOAA &
 USEPA): This project integrated a suite of sensors on a REMUS AUV to quantify,
 characterize, and determine oil droplet size. It also demonstrated the ability of the
 REMUS to detect oil and develop a schema for real-time data transfer into
 response data management and visualization tools.
- Advancing UAS and AUV Capabilities to Characterize Water Column and Surface
 Oil in Ice Environments (USCG & NOAA & USEPA): This project conducted lab and
 field tests to better understand aerial and underwater sensor capabilities to
 characterize oil on the surface or in the water column in ice conditions.

 Development of Propeller Driven Long Range AUV (LRAUV) for Under-Ice Mapping of Oil Spills and Environmental Hazards (ADAC & WHOI & MBARI & USEPA & USCG & NOAA & BSEE): This project is developing an Arctic-capable LRAUV that is helicopter portable and has environmental mapping capabilities to provide rapid response and situational awareness for responders.

7.2.9 Remotely Operated Vehicles (ROVs)

ROVs are unmanned vehicles that are connected to a platform (e.g., vessel) with cables that are operated by humans. ROVs can be equipped with cameras, lights, water samplers, manipulator arms, and water quality sensors (NOAA, n.d.). The tether allows the ROV to send and receive signals in real-time, collect samples wherever desired, conduct experiments, and observe environmental conditions (WHOI, n.d.).

Recent ROV technology advances include:

- Utilizing 3D Optical and Acoustic Scanning Systems to Investigate Impacts from
 the Oil Spill on Historic Shipwrecks (BSEE & BOEM): This project assessed deep
 water shipwrecks to determine oil spill effects and the status of ship preservation
 using 3D laser data from an AUV and 3D sonar data from an ROV. This project
 informed resource managers about site stability, formation processes (e.g.,
 sedimentation), and the long-term effects of oil on submerged resources.
- Observations of Bubbles in Natural Seep Flares at MC 118 and GC 600 Using In Situ Quantitative Imaging (Non-Federal): This project collected quantitative images using a stereoscopic, high-speed camera system at two natural gas seep sites in the Gulf of Mexico. The observations of the seeps were used as surrogates for the behavior of hydrocarbon bubbles in subsea blowouts.
- Influence of Ice Thickness and Surface Properties on Light Transmission through Arctic Sea Ice (Non-Federal): This project used Nereid Under-Ice (NUI), a hybrid ROV (HROV), to investigate the spatially varying ice thickness and surface properties on the spatial variability of light transmittance.
- Determining the Discharge Rate from a Submerged Oil Leak Jet Using ROV Video (USDOE): This project studied a technique that used ROV video to measure discharge rate more quickly and accurately from a submerged oil leak jet.

7.2.10 Unmanned Aerial Systems (UAS)

UAS (e.g., drones) are sensor equipped vehicles that operate autonomously or remotely. UAS can be used for many purposes including assessments of oil slicks, shoreline damage, abandoned or sunken vessels, and environmental applications. UAS offer a cost-effective method for surveillance.

Recent UAS technology advances include:

- Classification of Oil Spill Thicknesses Using Multispectral UAS and Satellite Remote Sensing for Oil Spill Response (NOAA & BSEE): This project developed methods for rapid classification of oil types (e.g., emulsified vs. non-emulsified) and thickness to deliver real-time information to responders.
- Measuring Oil Residence Time with GPS-Drifters, Satellites, and Unmanned Aerial Systems (NOAA): This project used remote sensing platforms (e.g., UAS, GPS tracked drifters) to investigate the residence time of oil slicks from an ongoing crude oil release.
- System and Algorithm Development to Estimate Oil Thickness and Emulsification Through an UAS Platform (BSEE): This project developed a near real-time sensor system that could be mounted to a UAS and collect data on floating oil and emulsions to derive slick thickness.

7.2.11 Booms

Containment booms are used to control the spread of oil and reduce the possibility of polluting natural resources (EPA, 2020d). Booms concentrate oil in thicker surface layers and may be used to channel it along desired paths, making it easier to remove from the water's surface (EPA, 2020d). Most booms have four elements: an above-water "freeboard" to contain oil and prevent it from overflowing; a flotation device; a belowwater "skirt" to contain the oil and reduce the amount lost under the boom; and a "longitudinal support" (usually a chain or cable running along the bottom of the skirt to strengthen the boom against wind and wave action) (EPA, 2020d). There are three basic types of booms: fence, round (curtain), and non-rigid (e.g., inflatable) booms (EPA, 2020d). Fence booms have a high freeboard and a flat flotation device, making them least effective in rough water (EPA, 2020d). Round booms have a circular flotation device and a continuous skirt, making them more difficult to clean, but they perform better in rough water (EPA, 2020d). Non-rigid booms come in many shapes, are the easiest to store and clean, and perform well in rough seas (EPA, 2020d). However, they are also the most expensive and complicated to use. In the absence of other response equipment, booms can be made from common materials (e.g., wood, plastic pipes, tires).

Recent boom technology advances include:

- Investigation of Design Enhancements to Current Boom Technologies (BSEE): This project studied alternative designs to allow booms to collect and contain oil when towed at higher speeds greater than 0.7 knots.
- Research and Develop a Linear Augmented Fire Boom Configuration to Increase
 Burn Efficiency and Reduce Emissions of the Outer Continental Shelf (BSEE &
 USACE & USEPA): This study tested fire boom technology to increase burn and
 combustion efficiencies for ISB by changing the geometry of the slick and
 supplementing the burn with compressed air.

Mitigation of Oil Moving Along the Waterway Bottom (USCG & USEPA): This
project developed and tested three boom prototypes with the potential to
respond to non-floating oil spills.

7.2.12 Herding Agents

Herding agents (herders) are surfactant mixtures or singular surfactants, used to push thin oil slicks to a desired location or to merge slicks together to yield a thicker oil spread to be collected or burned (Fingas, 2013). Herders are typically used in conjunction with ISB, which requires ~ 3mm slick to ignite (Gupta, 2015). Over time, the surfactants in herders dissolve or adhere to objects in the water, reducing their effectiveness (Fingas, 2013).

Recent herder technology advances include:

- Operational Limits of Chemical Herders (BSEE): This study measured the relationship of oil characteristics and temperature on herder efficacy in a laboratory.
- Multifunctional Herding-Sorbent Agents for Use in Icy Water (BSEE & USDOE):
 This project evaluated three novel oil herding approaches. The material developed was tested for oil sorption in frazil sea ice and underwent performance evaluations in large scale ISBs.
- Aerial Application of Herding Agents to Advance In-Situ Burning for Oil Spill
 Response in the Arctic: A Pilot Study (Non-Federal): This project evaluated a
 proof-of-concept application of aerial herders and igniters for ISB operations in
 the Arctic and identified challenges.

7.2.13 Models/Common Operating Pictures (COPs)

Operational oil spill models use computer simulations of ocean circulation, wind, and waves to forecast oil behavior, fate, and transport to guide response actions (Barker, 2020). Model outputs are displayed in COPs to aid in contingency planning, resource deployment, and trajectory analysis. Models can also be used to inform the potential fate and biological effects of oil on different resources; assist responders in selecting response methods; and advise decision makers on short- and long-term environmental parameters (Barker, 2020).

Recent model/COP technology advances include:

- Progress in Operational Modeling in Support of Oil Spill Response (NOAA & US Navy & BOEM): This study synthesized scientific advances, remaining challenges, and future opportunities in operational oil spill modeling and forecasting.
- NOAA WebGNOME Additions for Trajectories and Oil Libraries (NOAA & BSEE):
 This project expanded NOAA's oil spill response modeling tool, WebGNOME, by expanding the display options for the model outputs to include trajectory visualizations that show changes in oil concentration and allow the user to enter properties into an oil library where it can be extracted for spill models.

• Trajectory Analysis Planner (TAP) (NOAA): TAP is a software tool that produces graphical outputs on shoreline impacts, response time, site oiling, threat zones, and natural resources.

7.2.14 Pipeline System Technology

Pipeline system technologies focus on preventing spills from offshore and onshore pipelines used to transport oil between facilities. This includes: preventing damage from corrosion, outside forces, and other threats to pipeline integrity; detecting and locating leaks to mitigate releases; and characterizing defects to allow repair and prevent failure.

Recent pipeline technology advances include:

- In-Ditch Validation Methodology for Determination of Defect Sizing (PHMSA): This project improved existing technology to more accurately and reliably detect and size defects in pipeline girth welds during new construction.
- Improve and Develop In-Line Inspection Tools to Locate, Size, and Quantify Complex/Interacting Metal Loss Features (PHMSA): This project used excavation measurements of anomalies encountered by in-line inspection tests to improve the interpretation of data allowing operators to distinguish between anomalies that require remediation and those that can be monitored.
- Comprehensive Study to Understand Longitudinal Electric Resistance Welded (ERW) Seam Failures (PHMSA): This project studied the characteristics of ERW seams that make them susceptible to failure and identified factors to enhance pipeline safety by enabling evidence-based repair and replacement decisions.
- Definition of Geotechnical and Operational Load Effects on Pipeline Anomalies (PHMSA): This project developed a tool that looks at the effects of operational and geotechnical loads on pipeline systems to define the local nominal strain state. To supports design and maintenance decisions.

7.2.15 Rail Transportation Technology

Rail transportation technology includes the development and validation of system designs, operations, and infrastructure to make oil tank cars less susceptible to damage and loss of cargo (e.g., new rail designs, construction materials, spill prevention devices, loading/unloading equipment/systems).

Recent rail transportation technology advances include:

- Pool Fire and Fireball Experiments in Support of the US DOE/USDOT/TC Crude
 Oil Characterization Research Study (USDOE & USDOT): This project studied the
 physical, chemical, and combustion characteristics of crude oils transported by rail
 and their influence on thermal hazard distances.
- Evaluation of Risk Reduction from Tank Car Design and Operations Improvements: An Extended Study (USFRA): This project developed a method that accounts for elements that are relevant to tank car derailment performance

- and combined them into a probabilistic framework to estimate the merit of mitigation strategies.
- Validation of Methodology to Evaluate Risk Reduction in Tank Car Derailments
 (USFRA): This project developed verification and validation methods to enhance
 the confidence in the method developed in the project entitled "Evaluation of Risk
 Reduction from Tank Car Design and Operations Improvements: An Extended
 Study."

7.2.16 Geohazard Identification

Geohazard identification technology enhances the understanding of geological formations and their rock properties, enabling operators to reduce the risk of encountering unexpected hazards (e.g., pressure anomalies, salt formations, faults). This increases safety of offshore drilling. Geohazards and metocean conditions can also affect the integrity and longevity of offshore infrastructure.

Recent geohazard identification technology advances include:

- A Systematic, Science-Driven Approach for Predicting Subsurface Properties
 (USDOE): This project developed a hybrid spatiotemporal statistical-geologic
 framework for guiding future science-based machine learning and natural
 processing to optimize subsurface analyses and predictions.
- Extracting Quasi-Steady Lagrangian Transport Patterns from the Ocean Circulation: An Application to the Gulf of Mexico (USDOE): This project analyzed a 12-year record of surface currents in the Gulf of Mexico from a simulation using methods from the theory of nonlinear dynamical systems to better understand Lagrangian transport patterns.
- Persistent Meanders and Eddies Lead to Quasi-Steady Lagrangian Transport
 Patterns in a Weak Western Boundary Current (USDOE): This project examined
 the persistent Lagrangian transport patterns in a boundary current with persistent
 meanders and eddies to improve future oil spill responses.

7.2.17 Well Control Technologies

Well control technologies are applicable to drilling and production operations, including materials, sensors, and systems, needed for offshore drilling, platforms, and equipment for well and facility monitoring and inspection under extreme pressure and temperature. Examples include: early kick detection; systems for communicating and responding to changes in downhole parameters; strategies and methods for training operational personnel on the use of advanced technology; systems to detect and prevent oil and gas discharges; and wellhead systems and equipment to control wild wells and cap well blowouts.

Recent well control technology advances include:

• Kick Detection at the Bit: Early Detection via Low-Cost Monitoring (USDOE): This project validated a method for using data from standard and cost effective

- technologies that are typically implemented during well drilling to support early kick detection.
- Visualizing Well System Breakdown: Experimental and Numerical Analyses (USDOE): This project developed an approach to increase understanding of cement failure within well systems. The method combined a scaled experimental technique with a model to simulate conditions that could lead to well system failure.
- Effects of CO₂ and H₂S on Corrosion of Martensitic Steels in Brines at Low Temperature (USDOE): This project conducted corrosion studies on carbon steels in brine solutions to stimulate different Arctic subsurface drilling environments.
- Early Kick Detection from Downhole Measurements: A Novel Method for Reducing the Frequency and Magnitude of Loss-of-Well-Control Events (USDOE): This project evaluated an alternative, lower cost, early kick detection method and compared it to conventional ones. The proposed method used measurements from devices deployed on the drillstring to provide real-time information on the wellbore.
- High Pressure/High Temperature Sensor for Real-Time Downhole Density
 Measurements of Wellbore Drilling Mud (USDOE): This project developed a lowdifferential pressure range sensor cell with higher sensitivity to density change in
 wellbore drilling mud. This would improve early warning and control of highpressure flow in the wellbore.

7.2.18 Subsea Automation and Reliability

Technology that enhances subsea automation and reliability reduces the risk of spills by identifying problems sooner, with greater accuracy, leading to a faster response time and reduced environment effects of a failure. Technology includes advanced equipment packaging and improved sensor and system reliability for maintenance and intervention.

Recent subsea automation and reliability technology advances include:

- A New Subsea Large Load Deployment System (USDOE): This project was part of
 a larger study designing a subsea 3,000+ barrel chemical storage and injection
 system that required manufacturing a subsea facilities deployment and recovery
 technique for large and heavy loads. The Anchor Handling Tug Supply method
 provided safe and cost-effective subsea placement of a wide range of subsea
 systems and components.
- Subsea Produced Water Sensor Development (USDOE): This project developed a subsea monitoring sensor to measure the quality of produced water separated at the sea floor. The sensor provided an improved failsafe system and controls for subsea production equipment.
- Blowout Preventer Control System Reliability (USDOE & BSEE): This project examined control system failures and provided recommendations to improve reliability, especially blowout preventers.

7.3 Influence of Environmental Conditions on Response Equipment

Every oil spill is unique in its location, time of year, depth, environmental conditions, affected resources, and available response options. The most used open-water response methods are mechanical recovery (booms and skimmers), dispersants applied subsea or at the surface, and ISB (Wilkinson, 2017). The specific limitations and advantages of mechanical recovery, ISB, and dispersants under different environmental conditions are outlined in **Appendix D**, which is adapted from Table 5-1 Typical Arctic Conditions and Potential Impacts on Spill Response Options (Nuka Research and Planning Group, 2010).

In high wind and sea states, surface applied dispersants can be the most effective response option as they rely on mixing energy (NAS, 2020). Dispersants can treat large volumes of oil over great distances, but their use requires special approval and is dependent on current environmental conditions at the spill site (daylight hours, sea state, miles of visibility, minimum cloud ceiling, wind speeds) (NAS, 2020). Subsea dispersant injection (SSDI) was first used during the Deepwater Horizon oil spill and has many potential benefits, including a high encounter rate and minimal resources (i.e., personnel, vessels) when compared to other response methods. However, SSDI also requires special approval and its efficacy and environmental effects under different conditions is still being evaluated (NAS, 2020).

In contrast, mechanical recovery is the most well understood and most readily available of these types of response methods. However, mechanical recovery often has a low encounter rate, and its efficacy is largely dependent on environmental conditions such as high winds, waves, and ice coverage (NAS, 2020). Recent research has improved mechanical recovery equipment, particularly booms, skimmers, and sorbents, for separating oil from ice, operating under higher wind speeds, and recovering oil at faster rates (NAS, 2020).

ISB can be an effective tool to permanently remove oil from the environment, therefore reducing the amount to be recovered and stored. A successful burn is dependent on oil slick thickness, in addition to environmental factors. If the slick is too thin, it will be harder to ignite and sustain a burn. Fire booms specifically designed for ISB, called fire boom, can collect oil forming thicker slicks. In locations where boom is not as effective (e.g., Arctic), chemical herders can be used to prevent oil from spreading into thin slicks (NAS, 2020).

7.4 Noteworthy Oil Spill Incident

The following noteworthy oil spill incidents occurred during the period since the previous OPRTP. Spills are categorized chronologically by the incident type: vessel (e.g., barges, fishing vessels, freighters), offshore drilling operations, offshore and onshore pipelines, and facilities. Research Needs applicable to each incident are identified. The following

noteworthy incidents are not intended to be an exhaustive list of significant spills, but a focused list aligned with Research Needs.

7.4.1 Vessel Spills

Texas City Y

In March 2014, the cargo ship *M/V SUMMER WIND* collided with *MISS SUSAN*, a vessel towing two tank barges loaded with fuel oil, in Lower Galveston Bay near the junction know as Texas City Y (NTSB, 2015a). The collision punctured a barge's tank releasing ~168,000 gallons of IFO 380 (bunker fuel) affecting Galveston Bay and the Gulf of Mexico (USCG, 2015a). Two crew members suffered inhalation injuries when responding to the spill. The NTSB identified the probable cause of the incident as "the *MISS SUSAN* captain's attempt to cross the Houston Ship Channel ahead of the *SUMMER WIND*, thereby impeding the passage of the bulk carrier, which could transit only within the confines of the channel" (NTSB, 2015a).

Most of the discharge impacted the shorelines between Galveston and Matagorda Islands (NOAA, 2021). Response actions included deploying over 165,000 feet of boom, 10 skimming vessels, 88 response and support vessels, and creating temporary storage facilities (NRC 2021). Additional response actions included trajectory forecasts of the floating oil movement, shoreline assessment, data management, overflight tracking of the oil, weather forecasts, and assessment of the natural resources at risk (NOAA, 2021). A NRDA was conducted for the shoreline habitats, birds, bottlenose dolphins, and recreational use.

This incident underscores the need for research on human error, waterways management, and human safety and health because of the potential to prevent this incident. The following Research Needs were derived from the recommendations listed in NTSB's investigation report (NTSB, 2015a).

- Human Safety and Health (40200): Improve training methods on hazardous materials to ensure the safety and health of vessel crews responding to hazardous material releases.
- Waterways Management (10300): Identify high density vessel traffic areas with diverse types of vessels and develop vessel separation policies to avoid collisions.
- Waterways Management (10300): Improve technology used to monitor vessel traffic and communicate with vessel crews.

Nalani Towing Vessel

In January 2015, the Panama towing vessel *Nalani* took on water and sank off the west coast of Barbers Point Harbor, Oahu, Hawaii with 75,000 gallons of diesel fuel on board (NTSB, 2015b). The National Transportation Safety Board (NTSB) concluded that "the

probable cause of the flooding and eventual sinking of the *Nalani* was the captain's decision to get under way without sufficient freeboard at the stern and without ensuring proper watertight integrity" (NTSB, 2015b). Response operations included shoreline, near-shore and overflight assessments. Non-recoverable diesel sheens were observed at the sinking location but dissipated after three days (Pacific States/British Columbia Oil Spill Task Force, 2016). The Hawaii Department of Health conducted air monitoring and determined that there was no threat to humans. NOAA moved monk seals from the Wai'anae coastline to NOAA's monk seal facility on Ford Island (Bennington-Castro, 2018).

This incident is an example of the importance of decision-making and the consequences of human error on an otherwise preventable release. There were no specific research recommendations following the spills; however, this incident highlighted the need for research in key SRAs:

- **Human Error Factors (10000):** Evaluate and improve methods that increase safe work culture on vessels.
- **Human Error Factors (10000):** Improve and develop training methods to enhance decision-making.
- **Human Error Factors (10000):** Design methods that evaluate an operator's (e.g., vessel captain) ability to deal with unexpected or high stress situations.

ALAKSKA JURIS Fishing Vessel

In July 2016, the *F/V ALASKA JURIS* fishing vessel took on water in the Bering Sea about 41 miles northeast of Segula Island in the Aleutian Islands (ADEC, 2016). It sank due to flooding in the main engine with ~ 87,000 gallons of diesel and other miscellaneous lubricant oils on board (NTSB, 2016). The NTSB determined that the "probable cause of the sinking of the fishing vessel ALASKA JURIS was a lack of watertight integrity, which failed to contain flooding in the engine room" (NTSB, 2016). Aircraft and vessel searches were conducted where *ALASKA JURIS* was last seen, but nothing was not found (NTSB, 2016). There were no reports of affected fish or wildlife in the area and NOAA trajectories showed a low potential for shoreline impacts (NTSB, 2016). A sheen of unrecoverable diesel fuel dissipated and reformed in the area. No other response actions were conducted.

This sinking and subsequent oil release was caused by failed watertight integrity on the vessel, despite it being a fundamental safety priority for operating on the water. The following Research Needs were developed using the lessons learned from the 2017 NTSB Safer Seas Digest: Lessons Learned from Marine Accident Investigations, which discussed the *ALASKA JURIS*:

• **Vessel Design (10400):** Further understand and develop methods to improve vessel watertight integrity and prevent flooding.

- **Vessel Design (10400):** Develop procedures for testing bilge alarms regularly and maintaining records of these tests.
- **Human Error Factors (10000):** Improve training exercises on dewatering and lifesaving survival gear (e.g., ladders, life rafts, and lines).

Buster Bouchard, B. No. 255 Fire and Explosion

In October 2017, an explosion and subsequent fire occurred on the barge of the articulated tug and barge *Buster Bouchard/B. No. 255*, located off Port Aransas, TX (NTSB, 2017). The incident resulted in two casualties and released ~ 84,000 gallons of crude oil (NTSB, 2017). The NTSB concluded that the cause of the explosion was likely due to a "lack of effective maintenance and safety management of the barge...which resulted in crude oil cargo leaking through a corroded bulkhead...forming vapor, and igniting" (NTSB, 2017). A helicopter, response vessel, and fireboat were deployed to the scene immediately. Due to the fire and reports of a sheen on the water's surface, air monitoring was conducted, in addition to deploying an estimated 8,000 feet of boom around the oil slick to protect environmentally sensitive areas (USCG, 2017). Other response activities included aerial flights, skimmers, beach cleanup, and wildlife response assessments.

A significant contributing factor in this casualty was the failure of the operator to properly implement and maintain safety management, which resulted in decreased structural integrity of the vessel. The NTSB recommendations showed the importance of continued research in the following SRAs:

- Vessel Design (10400): Establish joint procedures to share information, including findings from audits, surveys, examinations, inspections, and other activities related to vessel safety.
- **Human Error Factors (10000):** Develop management strategies to promote and ensure a safety culture to ensure the wellbeing of vessels and crews.

Ex-USS PRINZ EUGEN Oil Recovery

In December 1946, World War II German heavy cruiser *ex-USS PRINZ EUGEN* sank in the Kawajalein Atoll, Republic of the Marshall Islands with oil in many of its storage tanks (NOAA, 2018a). The cruiser was used in the Able and Baker Atomic Tests and sustained unrepairable damage leading to its eventual sinking (NAVSEA, 2018). As the ship aged, there had been increasing signs of oil leakage. In August 2018, after two years of planning, a team led by the NAVSEA's SUPSALV and sponsored by the U.S. Army Space and Missile Defense Command/Army Forces Strategic Command (USASMDC/ARSTRAT) started

salvage operations to remove oil from 173 tanks onboard *ex-USS PRINZ EUGEN* (NAVSEA, 2018).

Response equipment, including boom tow boats, inflatable boom, oil skimmers, and sorbent booms were set up as a precaution for potential releases (NAVSEA, 2018). Of the 173 tanks, 159 of them were tested and 92 contained recoverable oil. Fourteen tanks were inaccessible; however, they pose little risk of a significant release due to their protected location inside the ship (NAVSEA, 2018). An estimated 228,900 gallons of oil was recovered.

This operation highlights the current technology available for salvage operations and additional advances needed to conduct future vessel and infrastructure assessment and removal operations. The following Research Needs were identified at an ICCOPR quarterly meeting in December 2018 (ICCOPR, 2019).

- Structural Damage Assessment and Salvage (30000): Improve non-invasive technologies to determine vessel storage contents and minimize potential for a release.
- Structural Damage Assessment and Salvage (30000): Advance closed system thru-hull sampling/testing technologies to minimize the potential for a release.
- Structural Damage Assessment and Salvage (30000): Develop and improve methods to recover/eliminate clingage of heavy oils to render tanks free of residual petroleum product.
- Structural Damage Assessment and Salvage (30000): Improve diver locator and audio/visual systems.
- **Vessel Design (10400):** Develop more accurate aids for hull navigation, especially for low visibility situations.

MV Wakashio Bulk Carrier

In July 2020, the bulk carrier M/V Wakashio grounded on a coral reef on the coast of Mauritius, an island in the Indian Ocean, carrying ~2.9 million gallons of low sulfur fuel oil, ~154,846 gallons of diesel, and ~67,324 gallons of lubricant oil (Seveso, 2021). Days after the grounding, the vessel split apart and released ~748,052 gallons of fuel into the surrounding environment polluting coral reefs, mangroves, beaches, and lagoons (Seveso, 2021). Local volunteers manufactured improvised boom with readily available materials in the early response phases that did contain some oil, but also produced large quantities of contaminated waste. Traditional booms and skimmers were deployed by responders. Most of the released oil affected the shoreline focusing response efforts on shoreline cleanup and natural resource assessments (e.g., coral reefs, sea turtles, subsistence fisheries) (NOAA, 2020b). The U.S. provided satellite imagery, natural resource guides, trajectories, and other expertise remotely. The overall response was complicated by the restrictions from the COVID-19 pandemic, limiting travel and available personnel. Current

restoration proposals include mangrove and coral farming to restore the ecosystems (Seveso, 2021). The natural resource assessments and restoration activities are anticipated to continue for years.

This was the first recorded spill of low-sulfur fuel oil and emphasized the need for more specialized training, response, and recovery methods focused on type of release. It was the first major oil spill in Mauritius and the first during a pandemic. Although there were no specific recommendations for future research, the response highlighted the need for research in the following SRAs:

- In-and On-Water Containment and Recovery (30400): Develop and update response equipment to be more effective for low-sulfur fuel oil.
- **Human Error Factors (10000):** Update oil spill response and planning exercises to train personnel on how to respond to low-sulfur fuel oil spills.
- Chemical and Physical Modeling and Behavior (30200): Evaluate the physical and chemical properties of low-sulfur fuel oil to determine how it weathers once released.

7.4.2 Offshore Drilling Operations

Australia Montara

In August 2009, an uncontrolled discharge of oil occurred at the Montara wellhead platform in Australia during drilling activities releasing 6.2 million gallons of light crude oil (Spies, 2017). The spill affected one sea snake and 29 birds (21 killed) (AMSA, 2010). Immediate response actions included deploying aircraft, response personnel, and response equipment and increasing dispersant at stockpile locations (AMSA, 2010). During the response, over 130 surveillance flights were conducted to: collect environmental data, inform dispersant spraying aircraft and vessels, and collect information to guide offshore containment and recovery operations (AMSA, 2010). A total of 247 response personnel were involved in the cleanup from multiple countries and organizations (AMSA, 2010). Two vessels were used to deploy a 300-meter boom with a skimmer operating in the boom that recovered 222,961 gallons of product (AMSA, 2010). Six types of dispersants were used during the response (Slickgone NS, Slickgone LTSW, Ardrox 6120, Tergo R40, Corexit 9500, Corexit 9527) with 42,796 gallons being sprayed on the spill area (AMSA, 2010). Response operations concluded in December 2009 (AMSA, 2010).

The Montara Commission of Inquiry Report, released in 2010, contained 100 findings and 105 recommendations for government officials, regulators, and the offshore oil and gas industry (Australian Government, 2017). In 2011, the Australian Government released its Final Government Response to the Montara Commission of Inquiry in which it accepted 92 recommendations, noted 10 and did not accept three (Australian Government, 2017).

In a progress report released in 2012, 81 of the 92 recommendations were complete (Australian Government, 2017). In 2017, the Australian Government released a Report on the Implementation of the Recommendations from the Montara Commission of Inquiry that detailed the implementation of the remaining recommendations. There were 11 recommendations completed between 2012 and 2017, which included the need for changes in national policy, response leadership and coordination, and monitoring of environmental recovery. While these recommendations have been implemented in Australia, they are topics that apply to the oil industry and countries worldwide.

Deepwater Horizon (DWH) Oil Spill

In April 2010, ~134 million gallons of oil was released from a subsea well blowout that followed an explosion and collapse of the *Deepwater Horizon* platform (also called the Macondo 252 well) during exploratory drilling (Deepwater Horizon Natural Resource Damage Assessment Trustees, 2016). The explosion on the rig killed 11 men and injured 17 others (Deepwater Horizon Natural Resource Damage Assessment Trustees, 2016). The well was temporarily capped on July 15, 2010, effectively stopping the release. The permanent well closure occurred on September 18, 2010. The oil spill caused damage to deep water and nearshore marine and wildlife habitats across the Gulf States and to the Gulf's fishing and tourism industries.

This spill was declared a SONS. Response to the *Deepwater Horizon* spill was diverse and conducted on a larger scale than any previous efforts. Different response mechanisms were deployed depending on the day, the weather conditions, and the amount and location of oiled shoreline. Response actions included: ISB, subsea and surface dispersant use, booming, and skimming. Application of 1.84 million gallons of dispersants, both aerially and sub-sea at the wellhead, was unprecedented, as was the use of controlled ISB (a global record of 411 individual burns were conducted) (ICCOPR, 2015). This spill was the first where dispersants were applied subsea at the wellhead. Members of the public submitted ideas for 120,000 response technologies that were evaluated through the Alternative Response Technologies Evaluation System (ARTES) Program (ICCOPR, 2015). A council of federal and state trustees was established to conduct a NRDA and develop restoration plans.

The most recent development from this incident was the release of the Final Programmatic Damage Assessment and Restoration Plan (PDARP) and Final Programmatic Environmental Impact Statement (PEIS) in April 2016. The Final PDARP/PEIS outlines alternatives to restore natural resources, and ecological and recreational use services (Deepwater Horizon Natural Resource Damage Assessment Trustees, 2016). The DWH NRDA process highlighted the need for additional training and research in the following SRAs:

- Environmental Effects and Ecosystem Recovery (40000): Develop NRDA training exercises for SONS to prepare trustees and responders for potential spills and NRDA requirements.
- Environmental Effects and Ecosystem Recovery (40000): Further study the effects
 of deep sea oil spills on ecosystems in different regions (e.g., Arctic, Gulf of
 Mexico).
- Pre-Spill Baseline Studies (20000): Conduct pre-spill baseline contamination and ecosystem monitoring studies to differentiate between oil stressors and natural variation.
- Environmental Effects and Ecosystem Recovery (40000): Evaluate recovery rates of different species in laboratory and mesocosm experiments.
- Environmental Effects and Ecosystem Recovery (40000): Assess historical recovery rates of natural resources injured in previous spills under different mitigation techniques.

7.4.3 Offshore Pipeline Spills

Shell LLOG Glider Flowline Jumper Failure

In October 2017, a fractured subsea wellhead pipeline, known as a jumper, released ~ 672,000 gallons of oil (BSEE, 2019). The jumper connected the Mississippi Canyon (MC) 209 wellhead to a subsea manifold Pipeline End Termination (PLET) in the Gulf of Mexico. The operator (LLOG Exploration Offshore, LLC (LLOG)) deployed an ROV to visually inspect the subsea system, which confirmed that the jumper had been cracked. An aerial overflight observed three separate sheens on the water. There was no recoverable oil detected and no shoreline impacts observed. BSEE's investigation concluded that "the failure resulted from internal corrosion within the jumper and mechanical stress added from movement of the PLET and pipeline" (BSEE, 2019).

BSEE provided a list of recommendations on increasing operators' scrutiny in the design, placement, and maintenance of subsea infrastructure (BSEE, 2019):

Recommendations for flowline construction involve the following SRAs:

- Subsea Systems Automation and Reliability (10900): "Evaluate designs of applicable components for their tolerance under increased loads due to thermal expansion or other movement."
- Subsea Systems Automation and Reliability (10900): "Evaluate the use and placement of sleepers or other components that mitigate the buckling of pipelines."
- Subsea Systems Automation and Reliability (10900): "Evaluate the construction
 of flowline components to ensure that materials have adequate corrosion
 mitigation properties."

• Subsea Systems Automation and Reliability (10900): "Evaluate the use of different surveying methods such as LiDAR to confirm that pipeline systems remain within their design tolerances throughout their service life."

Recommendations for leak detection apply to the following SRAs:

- Subsea Systems Automation and Reliability (10900): Improve "subsea leak
 detection methods by employing conditional rate of change, mass in mass out, or
 other advanced monitoring technologies. These technologies should alarm, and
 where possible, initiate executive actions."
- **Human Error Factors (10000):** Develop training programs for control room operators that increase "the awareness of the possibility of flowline integrity loss to a higher consideration when undergoing startup operations."
- **Human Error Factors (10000):** Evaluate and enhance training on pressure trend analysis for leak detection.

Pertamina Pipeline Spill, Republic of Indonesia

In March 2018, the anchor of bulk carrier *MV Ever Judger* struck and ruptured a submerged oil pipeline in the Indonesian port city of Balikpapan releasing oil into Balikpapan Bay (NOAA, 2018b). The ruptured pipeline, owned by Pertamina, resulted in five casualties and released ~1.68 million gallons of marine fuel oil (Latif, 2018). Following the rupture, the slick caught fire (not ISB) releasing plumes of black smoke around the spill area and *MV Ever Judger*. Immediate response actions were focused on extinguishing the fire with multipurpose vessels and clearing the area of other boats. Aerial surveillance verified the extent of the spill, noting the effects to the shoreline (Manulong, 2018). During a shoreline assessment, responders observed an endangered marine mammal stranding and effects to local birds, fish, and other marine life (Manulong, 2018).

Emergency response equipment included: 3,953 ft and 36,781 ft of offshore and onshore boom, respectively; 56 offshore skimmers and 86 onshore skimmers; 16,461 gallons of dispersant; and over 1,000 personnel (Manulong, 2018). The spill caused localized air pollution, from the oil vapors and the burning (National Transportation Safety Committee, 2019). The spill affected mangroves, shorelines, and commercial fisheries including damaged fishing equipment (boats, ponds, buoys, nets) (National Transportation Safety Committee, 2019).

Based on the casual factors of the pipe rupture and subsequent oil spill, the National Transportation Safety Committee developed a series of recommendations. Below are recommendations that identify research gaps and/or technology limitations highlighted by this incident (National Transportation Safety Committee, 2019).

• **Pipeline Systems (10700):** Establish synchronized, detailed guidelines for subsea pipelines.

- **Human Error Factors (10000):** Develop guidelines for training drills including equipment, resources, and organization methods.
- Waterways Management (10300): Develop methods to enhance subsea installation security and monitoring systems in dense traffic waters.
- Response Management Systems (20100): Update oil spill contingency plans to account for unplanned fires at sea due to an oil spill.

7.4.4 Onshore Pipeline Spills

California Refugio Oil Spill

In May 2015, an underground pipeline ruptured near Refugio State Beach, CA and released over 120,000 gallons of heavy crude oil into the Pacific Ocean and surrounding environment (County of Santa Barbara, 2015). The failure occurred due to external corrosion under the pipeline's insulation that thinned the wall (Refugio Beach Oil Spill Trustees, 2021).

Following the spill, the California Department of Fish and Wildlife (CDFW) closed fisheries and the Governor declared a state of emergency for Santa Barbara Country (CDFW, 2016). Incident Command included representatives from USCG, OSPR, Santa Barbara Country, and the Responsible Party (CDFW, 2016). Other organizations, such as USEPA and NOAA, offered additional technical support. The first phase of the cleanup (active cleanup and gross removal) was completed in August 2015 and the second phase (refined oil cleanup endpoints for shorelines targeting maximum net environmental benefit) in January 2016 (CDFW, 2016). The third phase (monitoring and sampling for residual and buried oil) were finished in May 2016. The response ended in March 2017 (Refugio Beach Oil Spill Trustees, 2021).

Response operations included oil recovery, pipeline excavation, contaminated soil removal, community and responder air monitoring, and oil sampling. Shoreline response operations included: oil sampling; manual and mechanical recovery; wildlife recovery, rehabilitation, and release; and response technologies except for chemical dispersants (use criteria not met). On-water response operations included boom, skimmers, oil recovery vessels, and vessels of opportunity (outfitted with oil recovery equipment) (County of Santa Barbara, 2015). Injuries to natural resources included: 1,500 acres of shoreline habitat, 2,200 acres of benthic subtidal and fish habitat, 558 birds killed (28 different species), 156 pinnipeds and 76 cetaceans injured or killed, and 140,000 recreational user days lost (Refugio Beach Oil Spill Trustees, 2021).

NAS GRP, GoMRI, and the Gulf of Mexico Sea Grant Oil Spill Science Outreach Program hosted a day-long workshop on April 5, 2019, where attendees discussed the challenges,

lessons learned, and research needs from the Refugio oil spill. The following are a selection of these needs (Chulhof, 2019):

- Sociological and Economic Effects (40300): Determine metrics for economic effects (e.g., fisheries, business, shipping, recreation, and commercial) from oil spills.
- Human Safety and Health (40200): Establish standards and metrics for acceptable air quality and pollutant levels before spills to have preapproved public health messaging.
- Oil Spill Detection and Surveillance (30300): Advance oil fingerprinting technologies including developing a kit that can be deployed in the field to discriminate between oil from a natural seep and oil leaked from the spill.
- **Pre-Spill Baseline Studies (20000):** Monitor and establish pre-spill baseline environmental conditions (e.g., water quality, air, pollution, ecology) and develop quantifiable metrics to measure effects in comparison to the baseline conditions.
- Sociological and Economic Effects (40300): Conduct research to better understand the public perception of safety concerns following a spill and how to best communicate what are real vs. perceived threats.
- Chemical and Physical Modeling and Behavior (30200): Determine the rates of weathering associated with different sources of oil (i.e., natural seep vs. spill) to inform the environmental persistence of different oil sources.
- **Pipeline Systems (10700):** Study drainage areas that are most vulnerable to oil spills and create mechanisms to immediately stem the flow of oil in these regions.
- In and On-Water Containment and Recovery (30400): Develop technology to facilitate retention of oil spilled within the surf zone.

Keystone Pipeline 2017

In November 2017, TC Oil Pipeline Operations (TransCanada) crude oil pipeline (Keystone) ruptured near Amherst, SD releasing ~ 210,000 gallons of crude oil into grasslands (PHMSA, 2017). The grasslands were environmentally sensitive, reserved for wildlife and public use. Response actions included shutting down the pipeline using remotely operated valves and deploying response personnel. Flow-blocking devices were placed in the piping system (stopple fittings) upstream and downstream of the rupture to minimize the section to be drained (PHMSA, 2017). The contaminated soil was excavated, and TransCanada reported that all released product was recovered (PHMSA, 2017). According to the NTSB, the "probable cause of the failure ... was a fatigue crack, likely originating from mechanical damage to the pipe exterior by a metal-tracked vehicle during pipeline

installation, that grew and extended in-service to a critical size, resulting in the rupture of the pipeline" (NTSB, 2018b).

A Pipeline R&D Forum was held in September 2018 to identify challenges in pipeline safety. The forum is held periodically to allow stakeholders to make recommendations on identified gaps for future research (USDOT, 2018). While there were no specific research gaps identified from the Keystone spill, the following Research Needs from this conference are applicable:

- Pipeline Systems (10700): Develop leak detection technologies that can deploy
 multiple sensors (e.g., remote sensing) and validate them under different
 operating conditions.
- **Pipeline Systems (10700):** Validate existing in-line inspection capabilities to detect damage (e.g., plain shallow dent, dent with gouge).
- **Pipeline Systems (10700):** Evaluate pipeline construction, materials, and field standards to improve long-term management of damage.
- **Pipeline Systems (10700):** Evaluate and improve data collection, normalization, and integration methods to enhance decision-making tools.
- **Pipeline Systems (10700):** Improve existing in-line inspection technology and other sensor platforms to be used in spaces that are currently challenging to conduct in-line inspections (i.e., unpiggable pipelines).
- **Pipeline Systems (10700):** Develop a method, other than destructive testing, to determine toughness along an entire pipeline.

7.4.5 Facility Spills

Port William Shuyak Island Bunker C Spill

In April 2018, an estimated 3,000 gallons of No. 6 fuel oil (Bunker C) were released in Port William, AK at the southern end of Shuyak Island (located approximately 50 miles NNW of Kodiak, AK) (ADEC, 2018). The dock supporting a building collapsed during a serve windstorm, which caused a tank containing fuel to fall to the shoreline and water below (ADEC, 2018).

Response actions included deploying 3,280 feet of large inflatable boom and 550 feet of fast water boom around the facility and nearby beaches (NOAA, 2018c). Sorbent was placed inside the booms and responders collected 1,878 bags of oily waste (NOAA, 2018c). Throughout the response, 54 personnel were on-site or in the incident command post and 11 vessels were used to transport crews and supplies (NOAA, 2018c). A multiagency Shoreline Cleanup and Assessment technique (SCAT) team evaluated the affected beach areas on multiple occasions and the remaining area was assessed daily (ADEC, 2018). Oiled rocks were pressure washed and beaches were tilled and deluged to free the

oil and collect it using sorbent booms and materials. There were no reports of affected wildlife.

This incident is one example of how storms, which are increasing in frequency and intensity, can affect aging infrastructure. While no specific Research Needs were identified, the USCG After Action Report recommendations noted the following areas for improvement (USCG, 2019):

- Onshore Facilities and Systems (10200): Develop administrative controls to prevent the storage of oil in, on, or nearby aging infrastructure, especially in remote locations such as the Arctic.
- **Human Error Factors (10000):** Improve methods of managing responder fatigue in remote locations with harsh environmental conditions (e.g., Arctic).
- **Human Error Factors (10000):** Increase training and crew performance through exercises focusing on response, mitigation, and oil recovery in the Arctic.
- Response Management Systems (20100): Improve communication methods within and between response crews in remote locations with limited internet connectivity.
- Environmental Effects and Ecosystem Recovery (40000): Develop metrics to determine cleanup and removal endpoints.

Norilsk, Russia Fuel Tank Spill

In May 2020, an above ground fuel tank in Norilsk, Russia collapsed releasing ~15.7 million gallons of diesel fuel into the surrounding area and nearby river (ERM, 2020). The tank was built on a concrete platform supported by piles and due to poor maintenance and construction, and thawing of permafrost, the piles sank and triggered the collapse of the tank and subsequent release (ERM, 2020). As of October 2020, 700 personnel, 245 bladder tanks, 25.48 miles of piping, 20 motor pumps, 311,680 ft of boom, and 129 tons of sorbents were used to respond to the spill (Nornickel, 2020a). Contaminated soil and oil recovered from the water were placed into temporary storage tanks to prevent additional contamination (Nornickel, 2020b). Air, drinking water, water quality, and wildlife monitoring was conducted (Nornickel, 2020b). Recovery efforts are ongoing and include replacing contaminated soil, seeding grass, releasing juvenile fish into water bodies, conservation efforts, and shoreline cleaning (Nornickel, 2020b).

In their assessment of the tank failure, Environmental Resources Management (ERM) provided recommendations that highlight the need for research in the following SRAs (ERM, 2020):

- Onshore Facilities and Systems (10200): Design a permafrost monitoring system for onshore tanks and facilities.
- Onshore Facilities and Systems (10200): Evaluate inspection guidelines and develop methods to account for climate change risks, such as permafrost.

• Onshore Facilities and Systems (10200): Evaluate the effects of climate change (e.g., permafrost) on aging onshore oil infrastructure.

8.0 <u>Current State of Oil Pollution Knowledge</u>

ICCOPR continually assesses the current state of oil pollution knowledge by monitoring and participating in studies, workshops, and other events to gain insight oil spill prevention, preparedness, response, and injury assessment and restoration. This chapter highlights the major sources of information since the 2015 OPRTP was published.

8.1 UNH Oil Spill Centers Workshops

UNH, in Durham, NH, administers two oil spill centers: CRRC and CSE. Both were established in 2004. CRRC is a partnership between the NOAA OR&R and UNH. CSE expands the scope of interaction and cooperation with all non-NOAA entities, including governmental agencies, universities, NGOs, and industry.

The centers hosted many workshops that brought together national and international oil spill experts to discuss future R&D Needs. The following workshops discussed lessons learned and identified Research Needs that are important to the improvement of oil spill response and the understanding of potential effects:

- Oil Observing Tools Workshop (October 2015)
- NOAA Regional Preparedness Trainings (NRPTs) Texas (May 2016), Alabama (June 2016), and Florida (June 2016)
- SCAT for Tomorrow (January 2017)
- DWH Long-Term Data Management Coordination Workshop (June 2017),
 Coordination of DWH Long-Term Data Management: The Path Forward (December 2018)
- Leveraging Science and Academic Engagement During Incidents (June 2019)
- Pacific Islands Natural Resource Damage Assessment (July 2019)
- Evaluation of Surface Oil Thickness (November 2019)
- Arctic Spill Modeling (December 2019), Part II (November 2020)
- Response Oil Assay (January 2020)

Oil Observing Tools Workshop (October 2015)

The Oil Observing Tools Workshop was convened by NOAA and CRRC to identify training gaps for oil spill observers and interpretation of remote sensing data to improve oil surveillance, observation, and mapping during spills. The workshop improved understanding, and greater use of newly developed technology to map and assess oil slicks during spill events. Thirteen recommendations resulted from this workshop including:

- "Develop a list of criteria/metrics where remote sensing tools are useful in oil spill response and assessment."
- "Develop a short list of delivery requirements that could be included for remote sensing data collections to ensure complete and timely delivery of products."
- "Develop workable combination packages of existing technologies and develop multiple platforms and sensor packages based on the most common response or assessment needs."
- "Do not expect a "single solution" toolbox in the near term. Rely on a multiplatform, multi-sensor approach based on settings and conditions."
- "Pursue joint agency and industry demonstrations of oil observing tools and focus on flexible funding mechanisms."

NOAA Regional Preparedness Trainings (NRPTs) Texas (May 2016), Alabama (June 2016), and Florida (June 2016)

CRRC and the NOAA Gulf of Mexico Disaster Response Center (DRC) partnered to host three NRPTs to enhance coordination across NOAA line offices and among key state, federal, and other partners. The objective of each NRPT workshop was to better understand coastal disasters related to oil releases, particularly the human and natural resources at risk, the roles and responsibilities of different response agencies, the science that drives decision-making, and the importance of public outreach.

The first workshop was held in Galveston, TX and focused on preparedness, planning and improvement of response to a potential oil spill scenario in a marine sanctuary. The workshop examined response options such as dispersant use and *in situ* burning, while developing a framework for an environmental tradeoff analysis for a spill scenario at the Flower Garden Banks National Marine Sanctuary. The second workshop, held in Mobile, AL, focused on preparedness, planning, and improving response to an oil spill occurring during a natural disaster (e.g., flooding from a tropical storm). This workshop discussed the roles and responsibilities during an incident where the Stafford Act and OPA 90 were involved. The third workshop was in St. Petersburg, FL and focused on understanding the public's desire to be informed during an oil spill scenario affecting the Tampa Bay region and the need to plan and execute effective public communication.

Each workshop developed a series of recommendations. For example, the Mobile, AL workshop developed the following recommendations:

 "Continual and frequent Area Committee meetings and trainings with greater participation among stakeholders to: update and improve the Area Contingency Plans and Geographic Response Plans, better understand the roles and responsibilities of responders, and build relationships."

- "More training and equipment for local police departments for hazardous materials response."
- Develop an "internal and external process and procedure for developing and releasing press releases, and sharing information and data from the Unified Command, as well as a process to communicate with communities so they know what to expect when an incident happens."

SCAT for Tomorrow (January 2017)

NOAA OR&R updates existing tools and creates new ones related to oil spills as part of its role to support the USCG in emergency response and conduct damage assessment and restoration. This workshop discussed SCAT data standards and data exchange. One of the primary goals was to develop a common data standard for SCAT that would be acceptable to federal and state agencies and the private sector to enhance information sharing. The workshop resulted in a series of recommendations including:

- Incorporate the Data Standard within SCAT data management tools and field data collection tools.
- Include SCAT data management as part of American Society for Testing and Materials (ASTM) International.
- Incorporate best practices in the NOAA Shoreline Assessment Manual.

DWH Long-Term Data Management Coordination Workshop (June 2017), Coordination of DWH Long-Term Data Management: The Path Forward (December 2018)

In June 2017, CRRC and NOAA OR&R and NOAA NMFS Restoration Center (RC) partnered for the DWH Long Term Data Management (LTDM) workshop. The organizing committee for this workshop consisted of representatives from NOAA, Gulf of Mexico Alliance, Florida RESTORE Act Centers of Excellence Program, GRIIDC, BOEM, Gulf Coast Ecosystem Restoration Council, Gulf of Mexico IOOS, NCEI, Ocean Conservancy, U.S. Department of the Treasury, University of Miami, National Fish and Wildlife Foundation, NAS, USGS, and state agencies. This workshop reviewed existing data management systems and opportunities to advance the integration as well as the data available for restoration planning, project implementation and monitoring. It also provided a platform for increased communication among the various Gulf of Mexico restoration-focused entities. Three working groups resulted from this workshop: Data Management Standards, Interoperability, and Discovery/Searchability. The groups addressed various complex topics related to DWH LTDM.

In December 2018, a second workshop entitled DWH Long Term Data Management: The Path Forward was held and resulted in five recommendations: adoption/adaption/development of data exchange format/materials, identification of vocabularies development of best management practices for data integration, a pilot

project to use as proof of concept of data systems interoperability, and communication/advocacy of successes of interoperable systems. Following the workshop, the DWH LTDM Core Team drafted work plans and objectives as next steps for the five actions items.

Leveraging Science and Academic Engagement During Incidents (June 2019)

NOAA OR&R and CRRC partnered for this workshop that focused on the integration of academic resources and expertise into a conventional oil spill response. The goal of the workshop was to provide a focused discussion regarding lessons learned from academic engagement during oil spill response. Participants included representatives from industry, government, and academia. A list of recommended next steps included:

- Develop a matrix identifying information academics need to know about response,
- Create a guidance document that could assist academic institutions in creating organizational action plans for oil spill response participation,
- Develop a comprehensive directory of academics to promote engagement during spills,
- Develop relationships between academics and area committees/state and federal SSCs.

Additional short-term actions included: reviewing and updating existing lists of scientists across area committee plans, increasing awareness of academic engagement during spills, encouraging regions with existing engagement models to continue to make connections between responders and academics, including academic liaisons for each RRT, and developing standardized methods pre-event that facilitate academic engagement during a spill.

Pacific Islands NRDA (July 2019)

This workshop was conducted to train agency staff and scientists in the Pacific Islands on how to initiate and conduct a successful NRDA for an oil spill, or threat of an oil spill based on the difficulties resulting from DWH. The workshop covered basic NRDA principles, organizational planning, ephemeral data collection, coordination with response, data collection for exposure and assessment, and data management and focused on NRDA in remote island settings and marine mammal issues.

Evaluation of Surface Oil Thickness (November 2019)

This project is sponsored by NOAA OR&R using funding from the Canadian Oceans Protection Plan's MPRI in partnership with BSEE. The project consists of three distinct phases. Phase I was a workshop to discuss the strengths and weaknesses of available technologies for oil thickness measurements. Phase II consists of experiments in small scale tanks with controllable conditions to test the different technologies. Phase III is

using BSEE's facility to test the technologies under "field" related anomalies (i.e., wind generated patchiness). The workshop brought together an international team of experts to synthesize a list of technologies. The project's core team used this information to plan subsequent small scale and large tank experiments.

Arctic Spill Modeling (December 2019) and Part II (November 2020)

The USDHS Arctic Domain Awareness Center provided a two-year grant to CSE entitled Oil Spill Modeling for Improved Response to Arctic Maritime Spills: The Path Forward. The goal of the grant was to gather expert advice to improve response modeling that addresses USCG and FOSC needs during a potential oil spill in the Arctic. The project involved identifying FOSC needs/questions to be addressed by Arctic oil spill response models, a three-day Arctic Maritime Spill Response Modeling Workshop (Workshop Part I), formation of working groups on specific response model components/criteria, and a two-day workshop to review working group drafts and integrate feedback (Workshop Part II).

The first workshop, held in 2019, focused on: establishing the current state of the art Arctic maritime oil spill models and their usefulness to response modeling; identifying gaps in Arctic maritime oil spill modeling; and determining the topics to be discussed by working groups following the completion of the workshop. There were four working groups created to focus on the following major themes: 1) oil and ice interactions at the meter/sub grid scale, 2) oil and ice interactions at the kilometer + scale, 3) new and existing technologies for observing ice and informing models, and 4) visualization and uncertainty. The second workshop, held virtually in 2020, including a presentation from each Working Group on their findings and recommendations and a discussion to solidify recommendations and ensure cross topic collaborations and initiatives. The project provided recommendations for new components and algorithms for oil and ice interactions, methods for improving communication of model output uncertainty, recommendations for remote sensing tools useful in Arctic spill response, and coordination of further oil and ice modeling efforts.

Response Oil Assay (January 2020)

This workshop was in support of NOAA's effort to create a new database of oil physico-chemical properties to aid in oil spill response decision-making with funding provided by the Canadian MPRI. The workshop identified questions that needed to be answered in oil spill response, assessment, and planning, and then compiled a list of physico-chemical properties oil to address those questions. The workshop also focused on analytical methods used by laboratories to measure the properties of oil and considered the merits of different methods for artificially weathering oil in a controlled stetting. Following the workshops, four working groups were created focusing the following needs: 1) what

should be in the database, 2) interlaboratory evaluation of methods for measuring properties of petroleum products, 3) responder's data sheet, 4) response oil assay data model.

A number of deliverables were produced by the four working groups including:

- A document that defined the use cases for the data and ranked the relative importance of specific measured oil properties (e.g., oil density, viscosity, pour point).
- A series of reports presenting the results of property-by-property analytical method comparison, written in a format useful to oil spill responders and those supporting their work (e.g., hazard assessment teams, response modelers).
- Responder data sheet templates that could be automatically generated from the data in the Response Oil Assay.

8.2 U.S. Department of Energy (USDOE) Programs

USDOE's ongoing research within the Office of Fossil Energy is focused on the prudent development of domestic oil and gas resources. USDOE's Office of Oil and Natural Gas' Division of Upstream Research promotes safety and environmental sustainability of oil and gas exploration and production by providing early-stage research. The Upstream Offshore Oil and Gas Research Program research portfolio includes projects on spill prevention and innovative solutions to address challenges associated with geohazard prediction, well control, surface systems and umbilicals, and subsea systems reliability and automation, while increasing ultimate recovery of offshore oil and gas resources. USDOE's upstream onshore research portfolio focuses on developing basin-specific technologies to maximize resource recovery and prudent environmental stewardship, accelerating the potential of emerging and untapped oil and gas resources, and treatment of produced water for reuse.

8.3 National Petroleum Council: Arctic Potential – Realizing the Promise of U.S. Arctic Oil and Gas Resources

At the request of the Secretary of Energy, the National Petroleum Council (NPC) conducted a comprehensive study considering the research and technology opportunities that would enable development of U.S. Arctic oil and gas resources. The study included an in-depth assessment of available offshore oil and gas technology, ongoing studies, and research opportunities on: ice characterization, oil and gas exploration and development, logistics and infrastructure, oil spill prevention and response, the ecological and human environments. Published in 2015, the study concluded that the physical, ecological, and human environment were well understood, and that the technology was available to explore for and develop oil and gas in the U.S Arctic as well as significant undiscovered offshore oil potential there. The study noted that pursuing oil and gas in the Arctic was

hindered by economics, a regulatory framework taken from southern regions where work could be done year-round, and a lack of public confidence that it could be conducted safely and responsibly. Technology validation and demonstrations were recommended to improve understanding and public confidence.

A supplemental assessment was published in 2019 that concluded that the findings of the 2015 report were still valid. In the supplemental assessment, there were two additional findings. Improvements to the current Arctic OCS regulations and their implementation could enhance safety, environmental stewardship, and public confidence. Lease availability and terms, and regulatory requirements reduce the competitiveness of the Alaska OCS, compared with other opportunities worldwide. The supplemental assessment developed a series of recommendations, directly related to oil spills:

- "Arctic OCS drilling regulation and their implementation should be performancebased, emphasizing prevention of loss of well control and oil spills, and use of the effective technologies to improve safety, environmental performance, and economic viability."
- "Preapproval to use dispersants and *in-situ* burning should be granted to facilitate rapid oil spill response."
- "Regulatory authorities should grant permits for controlled experimental spill response drills in U.S. waters."
- "Government authorities should participate in Joint Industry Projects and continue to participate in oil spill response exercises, to promote knowledge transfer and improve public confidence."

8.4 Industry Reports

The oil industry convened the Joint Industry Oil Spill Preparedness and Response (OSPR) JITF in June 2010 to evaluate procedures and lessons learned during the *Deepwater Horizon* oil spill response. The initial focus of the JITF was to identify potential opportunities for improvement to oil spill response systems in the areas of planning and coordination, optimization of response tools, R&D, technology advancement, and training/education of all parties preparing for or responding to an oil spill.

The JITF examined industry's ability to respond to a SONS and the actual response to the Gulf of Mexico spill. The JITF divided its recommendations into eight categories, or work streams: spill response planning, dispersants, shoreline protection, oil sensing and tracking, ISB, inland response, mechanical recovery, and alternative response technologies.

This effort produced over 65 publications, the last of which was published in 2021. The publications included field operations guidance, technical reports, fact sheets, and

newsletters. The final JITF products are publicly available at http://oilspillprevention.org/oil-spill-research-and-development-cente.

The Arctic Oil Spill Response Technology JIP launched in 2012 to undertake targeted research and technology projects to improve Arctic spill response capabilities. The JIP was a consortium of nine oil and gas companies and focused on dispersants, environmental effects, trajectory modeling, remote sensing, mechanical recovery, and *in-situ* burning. The JIP conducted technical assessments and state of knowledge reviews and laboratory, small and medium scale tank tests, and field research experiments. The project improved Arctic spill response capabilities and provided a better understanding of the environmental issues involved in selection and implementation of the most effective response strategies. The JIP Synthesis Report and all JIP research reports are found at http://www.arcticresponsetechnology.org/reports/.

8.5 NAS: Spills of Diluted Bitumen from Pipelines: A Comparative Study of Environmental Fate, Effects, and Response (2016)

The *Spills of Diluted Bitumen from Pipelines* report, published in 2016, identified the relevant properties and characteristics of the transport, fate, and effects of diluted bitumen and other transported crude oils when released into the environment. The report assessed whether the differences between properties of diluted bitumen and those of other commonly transported crude oil warrant modifications to regulations governing spill response plans and cleanup. The report developed recommendations designed to improve spill preparedness of diluted bitumen and to enable effective cleanup and mitigation measures:

- "To strengthen the preparedness for pipeline releases of oil from pipelines, the Part 194 regulations implemented by PHMSA should be modified so that spill response plans are effective in anticipating and ensuring an adequate response to spills of diluted bitumen."
- 2. "USEPA, USCG, and the oil and pipeline industry should support the development of effective techniques for detection, containment, and recovery of submerged and sunken oils in aquatic environments."
- 3. "USEPA, USCG, and state and local agencies should adopt the use of industrystandard names for crude oils, including diluted bitumen, in their oversight of oil spill response planning."
- 4. "USCG should revise its oil-grouping classifications to more accurately reflect the properties of diluted bitumen and to recognize it as a potentially nonfloating oil after evaporation of the diluent. PHMSA and USEPA should incorporate these revisions into their planning and regulations."
- 5. "NOAA should lead an effort to acquire all data that are relevant to advanced predictive modeling for spills of diluted bitumen being transported by pipeline."

- 6. "USEPA, USCG, PHMSA, and state and local agencies should increase coordination and share lessons learned to improve the area contingency planning process and to strengthen preparedness for spills of diluted bitumen. These agencies should jointly conduct announced and unannounced exercises for spills of diluted bitumen."
- 7. "USEPA should develop a standard for quantifying and reporting adhesion because it is a key property of fresh and weathered diluted bitumen. The procedure should be compatible with the quantity of the custodial sample collected by pipeline operators."

8.6 NAS: The Use of Dispersants in Marine Oil Spill Response (2020)

In 2020, NAS published a report on the effects and efficacy of dispersants as an oil spill response tool. The report builds on two previous the National Research Council reports on dispersant use (1989 and 2005) and provides a current understanding of the state of science and future marine oil spill response operations including dispersants. The study evaluated trade-offs associated with dispersant use, in part through the use or review of net environmental benefit analysis (NEBA) conducted for past oil spills. The fate and effects of untreated and chemically dispersed oil were compared. The surface and subsurface use of dispersants during actual spills was investigated. The report concluded that dispersants can be an effective tool in oil spill response under certain circumstances (e.g., large-scale, offshore marine spills). The report considered oil spill response, the factors that contribute to response decision making, the trade-offs associated with dispersant use, and the process available for assessing the trade-offs.

The report made the following recommendations:

- 1. "Relevant federal authorities, including NOAA and the USCG, should track emerging technologies and provide support and opportunities for those technologies to be tested for applicability to marine oil spill response. Promising technologies should be supported and brought to a state of application readiness, perhaps with support from industrial partners. Responsible agencies should further coordinate such analyses during a major spill, perhaps with input from the scientific community, so as to achieve additive benefit from complementary approaches."
- "Relevant response authorities, including NOAA and USCG, with support from industrial partners and other agencies, should formally incorporate and support aerial hydrocarbon quantification capabilities such as those demonstrated by Ryerson et al. (2011) as a flexible spill response tool to quantify discharge rate and transport processes."

- 3. "Molecular tools should be encouraged but only so long as the underlying assumptions of each assay is understood. Because these techniques can have biases, multiple assays and multiple lines of evidence are necessary to ensure that the conclusions from these techniques are correct. Developing detailed Field Sampling Plans with these molecular techniques and updating them on a regular basis with teams of experts is critical to avoid making incorrect conclusions about oil/dispersant efficacy for dispersion and bioremediation."
- 4. "Efforts to take detailed scientific measurements during future spills (spills of opportunity) and/or to conduct dedicated field experiments should be strongly encouraged. In the case of a spill of opportunity, preplanning and pre-deployment as well as focusing on the priorities for such observations are essential to avoid delays in the start of taking these measurements. Given its long-term funding and mandate, the National Academies Gulf Research Program, or a foundation with similar long-term funding, would be in an ideal position to work with the Interagency Coordinating Committee on Oil Pollution Research to coordinate a field experiment or scientific efforts for deployment in a spill of opportunity."
- 5. "Analyze the large quantity of available experimental toxicity data to investigate the question whether exposure media containing chemically dispersed oil is more toxic than is exposure media containing physically dispersed oil. The analysis would need to include a quantitative estimate of the microdroplet concentration at each dilution, estimates of the dissolved concentrations, and the use of toxic units as the dose metric."
- 6. "Establish and maintain baseline health metrics, readily available and deployable biomarkers of exposure and effect, and study protocols that are activated at the start of an oil spill for recruitment and collection of biospecimens from response workers and affected shoreline communities."

8.7 GoMRI Synthesis and Legacy

The goal of GoMRI between 2010-2021 was to improve society's ability to understand, respond to and mitigate the effects of petroleum pollution and related stressors of the marine and coastal ecosystems, with an emphasis on conditions found in the Gulf of Mexico. GoMRI held a series of public meetings in 2010 to help develop the following five research themes to address science gaps and research needs:

- 1. "Physical distribution, dispersion, and dilution of petroleum (oil and gas), its constituents, and associated contaminants (e.g., dispersants) under the action of physical oceanographic processes, air sea interactions, and tropical storms."
- 2. "Chemical evolution and biological degradation of the petroleum/dispersant systems and subsequent interaction with coastal, open-ocean, and deep water ecosystems."

- 3. "Environmental effects of the petroleum/dispersant system on the sea floor, water column, coastal waters, beach sediments, wetlands, marshes, and organisms; and the science of ecosystem recovery."
- 4. "Technology developments for improved response, mitigation, detection, characterization, and remediation associated with oil spills and gas releases."
- 5. "Impact of oil spills on public health including behavioral, socioeconomic, environmental risk assessment, community capacity and other population health considerations and issues."

GoMRI conducted a S&L effort to document and apply scientific achievements and advances to lead to new understanding and improved practice. A S&L Committee was established and subsequently identified eight core areas of focus and a set of guiding principles: 1) Plume & Circulation Observations & Modeling; 2) Fate of Oil & Weathering: Biological & Physical-Chemical Degradation; 3) Ecological/Ecosystem Impacts; 4) Human Health and Socioeconomic Impacts; 5) Ecosystem Services, Human Health and Socioeconomic Impacts; 6) Microbiology, Metagenomics & Bioinformatics; 7) Integrated/Linked Modeling System; and 8) Knowledge Exchange with User Communities: Lessons Learned and Operational Advice. The first four core areas closely align with GoMRI's research themes. Core areas 5, 7, and 8 focus on how to apply research knowledge gained to the operational and user communities. Core area 6 was identified to synthesis and capture the advancements in microbiology, metagenomics, and bioinformatics since GoMRI began. Nearly 50 unique products resulted from the GoMRI synthesis effort culminating in the GoMRI Special Issue in the Journal Oceanography published in March 2021.

The Oceanography special issue, GoMRI: Gulf of Mexico Oil Spill & Ecosystem Science 2010-2020, is intended to be a high-level overview synthesizing new knowledge for a broad and general audience. This special issue builds upon the 2016 Oceanography special issue, GoMRI: Deepwater Horizon Oil Spill and Ecosystem Science, which highlighted scientific advances including how the DWH spill affected marine ecosystems and the fate of oil in the marine environment, data management, and education and outreach initiatives from 20 papers. The 2021 special issue discusses: the chemistry and physical properties of petroleum, dispersants and products of burned oil; geophysical transport processes; micro-physical and biogeochemical fate; interaction of physical transport and biogeochemical processes; dispersants; oil and dispersant effects on biological systems; effects of petroleum byproducts and dispersants on organisms and ecosystems; environmental recovery and restoration; human health and socioeconomic effects; technology advancements and developments; prevention and preparedness and advances in operation response; current knowledge gaps and lessons learned.

8.8 ADAC: Arctic Incidents of National Significance (IoNS) Workshops

Starting in 2016, ADAC facilitated Arctic IoNS workshops designed to understand the key drivers in the Arctic environment that affect the ability of USCG and other stakeholders to conduct safe, secure, and effective operations. The information gained from the workshops is used to prioritize gaps and research questions to direct future science and technology investments by the Department of Homeland Security's Science and Technology Directorate toward addressing high-priority gaps. Participants at the workshops included U.S. federal, state, and local government agencies, Alaska Natives and Alaska Native regional corporations, international partners, and representatives from the private sector.

The 2016 Arctic IoNS workshop was a Canada-U.S. forum that leveraged operators' and researchers' expertise to understand science and technology gaps associated with responding to a major rescue operation in the Arctic maritime domain. There were 20 research questions identified at this workshop as science and technology gaps. The research questions focused on: achieving total accountability of personnel; improving medical preparedness and response with rescue and recovery in Arctic region; identifying and mitigating related/relevant hazards to Arctic major response operations; and advancing Arctic region rescue response coordination, awareness, and communications.

In 2017, ADAC partnered with UNH CSE to conduct the "Coping with the Unthinkable... an Arctic Maritime Oil Spill" Artic IoNS workshop. This workshop brought together a multidisciplined team of experts to review relevant baselines of applied research along with existing logistics and response capabilities associated with an Arctic maritime oil spill. The workshop addressed a distant offshore Arctic oil spill scenario by reviewing current research and soliciting recommendations from workshop participants. As a result of this workshop, 35 research questions were identified. The research questions focused on: logistical support of the response and responders; response techniques for dispersant use; detection, tracking, and modeling of oil; and degradation and fate of oil.

The 2019 Arctic IoNS workshop series was conducted in two parts: 1) Alaska native and rural Arctic "insights" community workshop, and 2) "Stressing the system...managing a complex Arctic crisis" workshop. The workshop used a scenario of a major storm in the Bering Sea resulting in a maritime accident, followed by widespread damage to Western Alaska coastal regions to "stress the system" and identify shortfalls in "managing a complex Arctic crisis response." The combined workshops yielded 32 research questions regarding limitations and gaps in voice and data communications, maritime domain awareness, incident response logistics and resourcing, and latent detection technologies needed to respond to an Arctic crisis effectively and efficiently.

8.9 NAS GRP Workshops

The goals of the NAS GRP are: to reduce the likelihood of a catastrophic accidents and lessen the severity of consequences associated with offshore energy operations, protect, and enhance the socioecological systems of the Gulf region and enhance health and wellbeing in the Gulf region. The GRP conducts programs/studies on: offshore energy safety; environmental protection and stewardship; healthy and community resilience; data, data products and knowledge; and education and capacity building.

The GRP hosted the following workshops that encouraged stakeholders to brainstorm research needs and recommendations:

- Opportunities for the Gulf Research Program: Middle-Skilled Workforce Needs (2014)
- Opportunities for the Gulf Research Program: Community Resilience and Health (2015)
- Opportunities for the Gulf Research Program: Monitoring Ecosystem Restoration and Deep Water Environments (2015)
- Preparing for a Rapid Response to Major Marine Oil Spills: Protecting and Assessing the Health and Well-Being of Communities (2017)
- The Human Factors of Process Safety and Worker Empowerment in the Offshore Oil Industry (2018)

Opportunities for the Gulf Research Program: Middle-Skilled Workforce Needs (2014)

In 2014, GRP held a workshop to facilitate discussions of the current state of education and training pathways for preparing the region's middle-skilled workforce in the short-and long-term. Middle-skilled jobs typically require significant training and skill, but not an advanced degree (e.g., geological and petroleum technicians, oil and gas rotary drill operators, and oil and gas derrick operators). The workshop identified perceived needs and potential opportunities that the GRP could addressed. Participants discussed opportunities to build middle-skilled workforce capacity in the Gulf region, including the need for competency-based education and training approaches and stronger partnerships among the region's employers and higher education institutions.

Opportunities for the Gulf Research Program: Community Resilience and Health (2015)

This GRP workshop examined opportunities to improve the health, well-being, and resilience of communities in the Gulf region through a discussion with about 50 participants with diverse expertise and experience. These discussions identified perceived needs, challenges, and opportunities that align with the GRP's mission and goals. The following are examples of the recommendations suggested by participants during the workshop:

- Foster creation of a "central hub" in the Gulf to support transdisciplinary research, education, and training to link research to practice.
- Advance human health and environmental monitoring technologies.
- Focus on mental health effects of disasters.
- Explore opportunities to improve how communities are involved and engaged in scientific research.

Opportunities for the Gulf Research Program: Monitoring Ecosystem Restoration and Deep Water Environments (2015)

This GRP workshop gathered about 40 participants from the private sector, state and federal government, academia, and nongovernmental organizations to examine time-sensitive opportunities in the Gulf for restoration and accelerating development of energy resources in the deep Gulf. The two highlighted workshops were monitoring ecosystem restoration and deep water environments. The workshop participants discussed: the role that communication and outreach play in successful monitoring; the importance of applying an ecosystem service approach to monitoring and forming partnerships among stakeholders; and supporting efforts to organize and manage monitoring data. The following are examples of the recommendations suggested by participants during the workshop:

- Conduct public awareness, education, and outreach campaigns to explain restoration science, as well as the importance of the deep ocean.
- Support development of new technologies, including biomarkers, sensors, satellite telemetry, adaptive sampling, and improved analytical methods.
- Partner with the oil and gas industry to map benthic and benthic-associated habitats in the deep ocean to encourage the release and utilization of bathymetric data.

Preparing for a Rapid Response to Major Marine Oil Spills: Protecting and Assessing the Health and Well-Being of Communities (2017)

In August 2017, NAS facilitated a workshop that: explored research needs and other opportunities for improving public health preparedness, response, and protection related to oil spills; considered how to work within and complement the existing oil spill response framework to improve the protection of community health and well-being; informed discussion about how the GRP and other division of NAS can support these efforts; and fostered connections among public health, oil spill practitioners, disaster research communities, and leaders from communities affected by oil spills.

The workshop characterized four groups of challenges related to incorporating protection of community health and well-being into oil spill response: complex and long-term effects; communication and engagement at a local level; gaps in knowledge for

prevention and mitigation strategies; competition of priorities and sustainability. Workshop participants acknowledged culture change would be necessary on many levels to broaden the scope of oil spill response. Opportunities for this include: aligning existing policies, funding, and systems; improving communications and building trust; including communities in planning and response efforts; and improving understanding of oil spill science, effects, and mitigation strategies.

The Human Factors of Process Safety and Worker Empowerment in the Offshore Oil Industry (2018)

In June 2018, more than 100 experts in offshore oil and gas drilling, safety procedures, and government regulation gathered to discuss ways to prevent accidents in the offshore oil industry. The workshop focused on understanding and applying the human factors involved in process safety and worker empowerment to reduce and mitigate offshore hazards. Scientific research from fields such as human-systems integration, human factors, recognition primed decision making, hazard recognition, risk management, risk analysis, perception, and process safety design were reviewed. Best practices and lessons learned were explored from other high-risk, high-reliability industries including airlines, health care, railroads, and nuclear power.

The workshop discussed barriers and methods for effective worker empowerment for offshore safety and the roles of different stakeholders, lessons learned from offshore operations in other regions, current systems for worker responses to unsafe conditions, and worker interventions and reporting.

8.10 Prince William Sound (PWS) OSRI

OSRI sponsors research, education, and demonstration projects that improve understanding and response to oil spills in Arctic and Subarctic marine environments. Below are notable research studies funded by OSRI during this reporting period:

- Buried Oil Detection by Canines in Northern Prince William Sound. During this
 study, a series of beach surveys were conducted using canines trained to detect
 subsurface oil at different sites in Prince William Sound, AK; some of which had
 subsurface oil present. A trained canine was able to detect subsurface oil that had
 been in place for over 25 years, demonstrating that a trained canine can quickly
 and accurately detect subsurface oil on a beach.
- Feasibility Study: Developing Integrated Herder Delivery and Ignition Systems.
 This study evaluated alternative aerial and surface methods of combined herder delivery and ignition systems to propose concepts that justify further testing. This research explored different options for integrated systems that could use a helicopter, or other systems (e.g., unmanned surface vehicle (USV)), for herder delivery and ignition. In addition to providing recommendations for further

- development and testing, the study concluded that the current gelled gasoline method for ignition is the most effective option.
- Ensuring Food Safety Following an Oil Spill in Alaska: Regulatory Authorities and Responsibilities. This report informed the Alaska Regional Response Team (ARRT) as they developed their policy and guidance on handling food safety issues in a spill response. The report offered ARRT policy recommendations including "advancing a shared understanding within Area Committees of the food resources at risk and the partners and practices in place to address them." The report noted the importance of "exercising procedures in place for a major freshwater spill in Alaska and identifying best practices for communicating advisories (particularly with and to subsistence communities)."

9.0 Oil Spill Research and Technology Priority Research Needs

ICCOPR selected 171 priority Research Needs to address the 28 SRAs and SRA Subcategories using the deliberative process described in Chapter 6. The priority Research Needs discussed in this chapter represent the federal opinion on where research programs should focus to address the broader scope of Research Needs identified throughout the OPRTP development. Federal agencies should consider these priorities as they make research investments and ICCOPR also encourages non-federal research programs to use these priorities. Progress toward addressing these priorities is tracked by ICCOPR. A new set of priorities will be established during the next OPRTP cycle.

ICCOPR organized the priority Research Needs by the four Classes that represent the general groupings of oil spill research: Prevention, Preparedness, Response, and Injury Assessment and Restoration (**Figure 9-1**).



Figure 9- 1 The Oil Spill Research Categorization Framework

As discussed in Section 4.2, the OPRTP framework embodies the concept that research in each Class can inform and support the research from other Classes; and the Preparedness

Class plays a central role in supporting the others. ICCOPR's member organizations may conduct or support research across one or multiple Classes depending on their specific mission, regulatory responsibilities, and/or expertise.

Table 9-1 lists the Classes and the SRAs. The following sections present the top priority Research Needs by Class and SRA or Subcategory. The order of the three priorities listed within an SRA or Subcategory is not indicative of their relative importance. All three priority Research Needs are of equal importance in the SRA or Subcategory.

The Prevention Class includes research that supports the development of practices and technologies designed to predict, reduce, or eliminate the likelihood of discharges, or, if a discharge occurs, minimize the volume discharged into the environment.

The Preparedness Class includes research that supports the activities, programs, and systems developed prior to an oil spill to improve the planning, decision-making and management processes needed for responding to and recovering from oil spills.

The Response Class includes research that supports techniques and technologies that address the immediate and short-term effects of an oil spill and encompasses all activities involved in containing, cleaning up, treating, and disposing of oil. The goal of response research is to: 1) maintain the safety of human life; 2) stabilize a situation to preclude further damage; and, 3) minimize adverse environmental and socioeconomic effects.

The Injury Assessment and Restoration Class includes research that involves the collection and analysis of information to: 1) evaluate the nature and extent of environmental, human health, and socioeconomic injuries resulting from an incident; 2) determine the actions needed to restore natural resources and their services to pre-spill conditions; and 3) make the environment and public whole after the intervening losses.

Table 9- 1 SRAs by Research Class

Prevention

- Human Error Factors
- Offshore Facilities and Systems
- Onshore Facilities and Systems
- Waterways Management
- Vessel Design
- Drilling
- Rail & Truck Transportation
- Pipeline Systems
- Geohazards
- Subsea Systems Automation and Reliability

Preparedness

- Pre-spill Baseline Studies
- Response Management Systems
- Renewable Energy Systems

Response

- Structural Damage Assessment and Salvage
- At Source Control and Containment
- Chemical and Physical Behavior Modeling
- Oil Spill Detection and Surveillance
- In- and On-water Containment and Recovery
- Shore Containment and Recovery
- Dispersants
- In-situ Burning
- Alternative Chemical Countermeasures
- · Oily and Oil Waste Disposal
- Bioremediation

Injury Assessment & Restoration

- Environmental Effects and Ecosystem Recovery
- Environmental Restoration Methods and Technologies
- Human Safety and Health
- Sociological and Economic Effects

9.1 Prevention Priority Research Needs



9.1.1 10000 Series: Human Error Factors Research Priorities (Section 4.3.1.1)

This SRA focuses on how human performance and factors contribute to accidents in the oil production/transportation system. It includes the development of advanced methods and systems for training operational personnel, basic research on personnel performance in preventing oil spills (i.e., safe navigation on vessels, proper oil transfer practices, analysis/evaluation of equipment monitoring systems, decision-making processes). It also

includes the development of methods and technologies to evaluate the ability and knowledge of personnel in performing their duties. This extends to the overall management culture and its ability to foster the appropriate organizational safety, preparedness, and response operating environment.

The priorities in this SRA focus on enhancing human performance to reduce potential spills through improved technology and training methods. ICCOPR selected Research Needs that evaluate lessons learned from previous training exercises and encourage the development of innovative training methods, particularly those that incorporate simulations, gaming, and unmanned systems.

10000 Series: Human Error Factors SRA Research Needs

- A. Investigate how to integrate unmanned aircraft systems into the safety monitoring of commercial operations to minimize potential emergency situations and increase operator safety.
- B. Evaluate lessons learned from training exercises encompassing a broad spectrum of sea ice, ocean, and meteorological conditions, including extreme cold and harsh weather conditions, to identify common human error factors unique to these conditions.
- C. Identify human performance causal factors and develop innovative training and evaluation methods to reduce workplace errors and improve decisionmaking to prevent oil spills from occurring, including the use of artificial intelligence, readiness evaluations, gaming, hands-on exercises, and simulators.

9.1.2 10100 Series: Offshore Facilities and Systems Research Priorities (Section 4.3.1.2)

This SRA includes: offshore exploration and development wells, platforms, and well control systems; the methods, techniques, and equipment for system reliability inspections; measures to ensure well bore integrity; systems to detect and prevent oil and gas discharges; and equipment to regain control of a well blowout or any other unplanned discharge. It also includes equipment, storage units, and piping used to transfer oil within the offshore system and connect the system to transfer pipelines. This technology is relevant for the multiple operating environments of exploration and production activities (e.g., Arctic, shallow, deep, and ultra-deep waters). The term "well bore stability and integrity" recognizes that offshore wells include an engineered system reaching from the ocean floor to surface facilities, supported by the drilling platform that undergoes continual stresses and corrosion. It also includes production platforms (after drilling) that undergo stress and corrosions over the 30–40-year lifetime of the well, and the plugged

and permanently decommissioned wellbore. To ensure wellbore stability and integrity throughout the well's lifecycle, cumulative fatigue must be addressed in design and maintenance.

This SRA has two Subcategories: Met-Ocean Effects; and Surface Systems and Umbilicals. The selected priorities acknowledge the risk of potential releases due to aging offshore infrastructure in regions subjected to severe environmental conditions (e.g., hurricanes, blizzards, high pressure and high/low temperature environments). ICCOPR recognizes the need for technologies to improve the safety and productivity of subsea tiebacks, umbilicals, and related infrastructure systems.

10100 Series: Offshore Facilities and Systems SRA Research Needs

MET-OCEAN EFFECTS (10101)

- A. Conduct met-ocean studies for infrastructure life extension to determine the effects and impacts of severe weather conditions (e.g., hurricanes, blizzards).
- B. Study sea spray icing and ice force impacts to mitigate their effects on offshore facilities.
- C. Conduct longevity testing of drilling, completion, and other equipment under extreme conditions to address high pressure and high or low temperature conditions in the Arctic and Gulf of Mexico.

SURFACE SYSTEMS AND UMBILICALS (10102)

- A. Develop a detailed technology roadmap for systems to improve umbilicals and seabed power generation, transmission, storage, and chemical transport.
- B. Develop mitigation and maintenance methodologies that do not require significant reinvestment or shut-in to extend the life of aging infrastructure.
- C. Develop methods to improve safety and productivity in long subsea tiebacks.

9.1.3 10200 Series: Onshore Facilities and Systems Research Priorities (Section 4.3.1.3)

This SRA includes designs, techniques, operational procedures and equipment for fixed onshore facilities, including wells. It covers inspections and systems to detect, prevent, and mitigate oil and gas discharges from the facilities and their systems, including transfer equipment, storage, and piping.

There are two Subcategories under this SRA: Tank and Piping Inspection, Operations, Design, and Data; and Emerging Issues. Research is needed to minimize potential discharge and facilitate waste treatment of tank residues. The priorities recognize the need to address the effects of extreme (e.g., Arctic) and subsurface environments on

onshore facilities operation and spill cleanup. ICCOPR recommends the development of technologies that can assess aging infrastructure.

10200 Series: Onshore Facilities and Systems SRA Research Needs

TANK AND PIPING INSPECTION, OPERATIONS, DESIGN, AND DATA (10201)

- A. Analyze the causes and magnitude of upstream and/or downstream discharges from tanks, appurtenances, and associated piping to better understand system failures.
- B. Develop automated methods that rapidly clean hydrocarbon wastes from the interior of industrial tanks in a cost-effective manner.
- C. Evaluate and improve the efficacy of sorbent and similar technologies used for storm water filtration and secondary containment shut-off drains.

EMERGING ISSUES (10202)

- A. Develop protocols and industry standards to rapidly predict, detect and minimize failures of aging oil storage infrastructure (tanks, appurtenances, and piping systems).
- B. Analyze the effect of subsurface pipeline ruptures on the environmental vulnerability of aquifers and the resulting implications for spill assessment and cleanup equipment.
- C. Assess the effects of Arctic and cold weather environments, including climate change, on the operation and maintenance of tanks, appurtenances, and associated piping.

9.1.4 10300 Series: Waterways Management Research Priorities (Section 4.3.1.4)

This SRA includes methods, equipment, and integrated systems designed to improve navigation at sea and in ports, rivers, and inland waterways. It includes on-board navigation systems, such as integrated navigation and bridge systems and collision avoidance systems. It also includes systems external to the vessel, such as vessel traffic and tracking systems, navigational aids and piloting systems, and general research into navigation risks, the effects of navigational safety programs, and the development of decision support tools for waterways management. This SRA includes development of navigational channel maintenance programs and analysis of voyage pre-planning processes.

The selected priorities focus on identifying and mitigating current navigation technology gaps (i.e., automatic identification system (AIS)), improving waterways management in the Arctic, and advancing the compatibility of maritime communication systems.

10300 Series: Waterways Management SRA Research Needs

- A. Identify geographic and temporal gaps in the reception and transmission of U.S. automatic identification system (AIS) data and develop plans to mitigate them.
- B. Improve Arctic waterways management/vessel accident prevention, including improvements in (a) communications, (b) emergency response paradigms for vessel casualties (e.g., vessel foundering), (c) ice piloting requirements and qualifications, (d) weather, (e) ice forecasting, (f) aids to navigation, and (g) charting.
- C. Develop solutions to improve compatibility of international and domestic maritime communication and navigation systems.

9.1.5 10400 Series: Vessel Design Research Priorities (Section 4.3.1.5)

This SRA includes the development, physical and numerical modeling, and testing of advanced tanker and barge designs to make these vessels less susceptible to damage and less likely to discharge cargoes into the waterways when a grounding, collision or structural failure occurs. This SRA also includes research on non-tank vessel designs (e.g., double-hulled fuel and lube oil tanks) to minimize the possibility of spillage from a wide range of vessels.

The priorities in this SRA emphasize the need for improved survivability for vessels and the development of tools for ships operating in the extreme environments, including thin ice in the Arctic.

10400 Series: Vessel Design SRA Research Needs

- A. Develop improved designs and analytical tools (procedures, computer models, and software) for design and operation of ships and marine structures conducting drilling operations in extreme environments.
- B. Continue to develop an understanding of thin-ice mechanics and its implications for ships operating in such conditions.
- C. Develop designs and methods to improve survivability of ships and structures in damaged condition.

9.1.6 10500 Series: Drilling Research Priorities (Section 4.3.1.6)

This SRA focuses on: the design, construction, and placement of wells (shallow, deep water, ultra-deep water, onshore); materials, sensors, and systems needed for offshore drilling and production platforms, and well heads/risers; and techniques and equipment for well and facility monitoring and inspection under extreme pressure and temperature environments. Also included are efforts aimed at understanding the chemical and physical characteristics for the full range of petroleum oils under varying conditions of pressure and temperature; predicting their phase/state, behavior, and their physical interaction with other materials in the environment (e.g., rock, sediments); and their impact on engineered systems. Examples include: early kick detection; systems for communicating and responding to changes in downhole parameters; strategies and methods for training operational personnel on the use of advanced technology; systems to detect and prevent oil and gas discharges; and well- head systems and equipment to control wild wells and cap well blowouts.

There are two Subcategories to this SRA: Deep Water Drilling and Technology; and Reservoir Characterization. The selected priorities identify the need for tools, nanotechnology, and gap analysis to manage deep water drilling and prevent accidents. The Research Needs for Reservoir Characterization focus on hydrocarbon movement near the seafloor and in overpressure zones that can reduce the risk of accidents.

10500 Series: Drilling SRA Research Needs

DEEP WATER DRILLING AND TECHNOLOGY (10501)

- A. Develop advanced downhole tools to assess wellbore integrity, barriers that contain/constrain reservoir fluids to prevent uncontrolled flow into another formation or to the surface, and investigate the long-term stability of boreholes, including integration and failure potential at system interfaces (formation cement instrumentation).
- B. Use nano-technology, hydrogen intrusive inhibitors, and other advancements to develop permanent and self-healing coatings, and surface and subsea materials (including unique combinations thereof) with high fracture toughness at high and low temperatures for critical drilling and well construction equipment and parts.
- C. Conduct a gap analysis on current managed pressure drilling (MPD) techniques to identify future critical needs.

RESERVOIR CHARACTERIZATION (10502)

- A. Develop monitoring and surveillance techniques to assess the potential for hydrocarbon movement to the seafloor by measuring deformation of the overburden (e.g., subsidence measurements, 4D seismic techniques, fiber optics installed along wellbores etc.).
- B. Evaluate risk and mitigation strategies related to reservoir-specific issues including potential impacts of shallow water flow systems on facility safety and geology, such as bounding strata weaknesses.
- C. Develop methods to predict thin sandstone intervals that represent overpressure zones ahead of the drill bit.

9.1.7 10600 Series: Rail and Truck Transportation Research Priorities (Section 4.3.1.7)

This SRA includes the development and testing of rail and truck transport system designs, operations, and infrastructure to make oil tank cars less susceptible to damage and loss of cargo during normal operations, and train and truck accidents. This SRA includes evaluation of vehicle designs, construction materials, spill prevention devices, and loading/unloading systems and equipment. It also includes evaluations of: the physical and chemical characteristics and behavior of crude oils being shipped, the effects of those characteristics on the tanks during operations and accidents, and systems to control these characteristics. This SRA also includes evaluations of safety systems and processes to: manage the movement and composition of trains and trucks carrying crude oil, prevent accidents and derailments, select preferred shipping routes, and respond safely to an oil spill.

ICCOPR recognizes the unique characteristics and potential environmental hazards of crude oils transported by rail and trucks. The selection of priorities under this SRA focus on developing risk-management frameworks and identifying alternative designs to reduce oil spill accidents, including those that impact environmentally sensitive areas.

10600 Series: Rail and Truck Transportation SRA Research Needs

A. Develop an integrated risk-management framework to optimize the allocation of resources and minimize the risk of petroleum product transport in the most cost-effective manner.

- B. Evaluate oil spill accident and incident trends to identify ways to minimize rail and truck accidents and improve methods to reduce environmental impacts including sensitive areas such as marine and freshwater bodies.
- C. Assess and identify alternative designs and modifications to minimize risk of oil spills during accidents for truck transportation.

9.1.8 10700 Series: Pipeline Systems Research Priorities (4.3.1.8)

This SRA includes the development of technology, models, and knowledge-based solutions to prevent and mitigate spills from offshore and onshore pipeline systems used to transport oil between facilities. It includes solutions to prevent damage from corrosion, outside forces, and other threats to pipeline integrity, and considers methods to detect and locate leaks and to mitigate volumes released. It also includes solutions to detect and characterize defects to repair or replace them before failure.

There are three Subcategories for this SRA: Threat/Damage Prevention; Leak Detection; and Anomaly Detection/Characterization. The priorities acknowledge the need to develop model criteria to predict pipeline failures and repair needs and to inform industry-wide guidance documents. Other Research Needs focus on developing and advancing pipeline monitoring technology to detect leaks in a variety of environments. ICCOPR recognizes the need for improved signal processing technology that will more reliably detect potential anomalies and improve performance.

10700 Series: Pipeline Systems SRA Research Needs

THREAT/DAMAGE PREVENTION (10701)

- A. Improve technology to detect the presence, location, and separation between multiple utilities (underground, through various soil conditions) in a common corridor to reduce damage from an excavation.
- B. Develop quantitative risk models to rank repair needs and predict pipeline failures.
- C. Evaluate risk tolerability criteria for pipeline risk models to develop industry-wide guidance for operators.

LEAK DETECTION (10702)

- A. Advance existing leak detection technology and health monitoring sensors that are miniaturized, automatic, robust and withstand harsh environments.
- B. Develop advanced technology for sensing leaks that will minimize false alarms for new construction and existing pipelines.

C. Develop approaches to permanently and safely install fiber optics along pipelines to allow for high-speed accurate monitoring.

ANOMALY DETECTION/CHARACTERIZATION (10703)

- A. Develop technology to identify defects by type and accurately determine the depths of anomalies.
- B. Develop reliable and effective signal processing and data analysis methods for signal noise removal of in-line inspection (ILI) data and defect evaluation.
- C. Advance signal processing methods within the pipeline industry to remove noise, improve sizing accuracy, and provide better performance.

9.1.9 10800 Series: Geohazards Research Priorities (4.3.1.9)

This area consists of studies to identify and understand geohazards and conditions that are potential "precursors" to drilling and production incidents potentially resulting in oil spills or loss of life. Research in this area enhances the understanding of the geological formations and their rock properties, enabling operators to reduce the risk of encountering unexpected hazards (e.g., pressure anomalies, salt formations, faults), thereby increasing safety of drilling activity. Resources for profiling the geologic environment include remote sensing surveys that provide information for determining "precursors" to potential drilling and production incidents that could result in oil spills or loss of life. Examples of geologic precursors include: weak formations that have an unusually low fracture gradient, which indicates a tendency for the formation to destabilize wellbore integrity by losing drilling mud to the formation. Research opportunities include activities such as regional geologic studies (especially geohazards), advanced pre-drill seismic/sensing technology (especially "look ahead"), and combined reservoir and geologic studies to minimize geologic and operational exposure associated with exploration wells.

This SRA has two Subcategories: Monitoring; and Identification and Characterization. The priorities focus on developing MMPA compliant technology to collect seismic data, improve geohazard warnings, and understand seafloor stress. ICCOPR also recommends updating current petrophysical technologies, improving characterization of rock interactions during drilling, and advancing data analytics to predict seafloor failures.

10800 Series: Geohazards SRA Research Needs

MONITORING (10801)

A. Develop passive acoustic monitoring technologies that collect high-quality seismic data while remaining compliant with the Marine Mammals Protection Act (MMPA).

- B. Develop logging technologies that improve understanding of the *in-situ* state of stress.
- C. Develop innovative technologies to improve geohazard warnings.

IDENTIFICATION AND CHARACTERIZATION (10802)

- A. Develop advanced data analytics (big data/machine learning) that will predict seafloor failure of various types at different water depths.
- B. Investigate the characterization of rock interactions with oilfield mud, chemicals, pressure, and temperature.
- C. Identify areas in petrophysical technologies that are unreliable and need improvement and develop methods to improve those shortfalls.

9.1.10 10900 Series: Subsea Systems Automation and Reliability Research Priorities (4.3.1.10)

This area includes analysis and improvement of the reliability of components within complex production systems operating autonomously on the ocean floor. These efforts serve the purpose of reducing the risk of spills by identifying issues earlier, with greater accuracy, and with a faster response time and lessening the environmental impact should a failure occur. Topics include: advanced equipment packaging; improved sensor and system reliability for ROV maintenance and intervention; ROV interface standardization; and advanced flow assurance understanding, especially under HPHT conditions (USDOE, 2015).

ICCOPR recommends developing technologies to improve decommissioning of older wells. Other priorities focus on developing subsea power generation and increasing automation, especially to allow for real-time analysis by off-site experts.

10900 Series: Subsea Systems Automation and Reliability SRA Research Needs

- A. Develop safe and cost-effective technologies to better locate and plug older wells.
- B. Develop subsea power generation technologies (e.g., fuel cells at hydrostatic pressure).
- C. Develop technologies that increase automation such as sophisticated surveillance technology leading to real time data exchange with off-site subject matter experts.

9.2 Preparedness Priority Research Needs



9.2.1 20000 Series: Pre-spill Baseline Studies Research Priorities (4.3.2.1)

This SRA includes research to acquire, characterize and analyze baseline data on the natural environment, human health, and socio-economic conditions in areas at risk for oil spills. Risk factors include (but are not limited to) extensive exploration and/or production, busy transportation routes, remote areas, and fragile ecosystems. Baseline information and studies may include: location and population data on species and their habitats, especially ecologically sensitive species; the epidemiology/human health characteristics of people in potential impact areas; and potential community and economic impacts in these areas (e.g., tourism, commercial/recreational fishing, seafood industry, underserved community impacts, human health).

ICCOPR divided this SRA into three Subcategories: Habitat and Species Baselines; Oceanographic and Geological Baselines; and Environmental Baseline Planning. The Habitat and Species Baselines identified the need for more research in intertidal, Arctic, fresh water, and deep-and-ultra deep waters. Oceanographic and Geological Baselines included priorities specific to the coastal Gulf of Mexico and Arctic shelf exchanges, surf and inner shelf zones. Spatial connectivity of biota and habitats, easily interpretable biotic indices, and biodegradation rates for key areas (e.g., transportation hubs) are needed for Environmental Baseline Planning.

20000 Series: Pre-spill Baseline Studies SRA Research Needs

HABITATS AND SPECIES BASELINES (20001)

A. Study and synthesize existing information for wetlands (i.e., sand beaches, rocky and cobble habitats) regarding productivity, species diversity, community structure, and the effects of oil on these parameters, including recovery time, with consideration for regional variation.

- B. Develop a better understanding of Arctic ecological baselines, including 1) presence, abundance, and distribution of aquatic species and unique characteristics that may influence their vulnerability to oil; 2) factors influencing the fall migration of the bowhead whale; 3) climate change effects on food web complexity and trophic transfer efficiency; and 4) model validation.
- C. Characterize deep water and ultra-deep water habitats in the Gulf of Mexico, including ecological structure, populations, biodiversity, and productivity, with an emphasis on key indicator species, protected species; and develop geographically-specific offshore environmental sensitivity indices (ESIs).

OCEANOGRAPHIC AND GEOLOGICAL BASELINES (20002)

- A. Develop a better understanding of coastal processes unique to the Gulf of Mexico (i.e., changing shorelines due to erosion, deposition from the Mississippi River) to help inform protection and recovery strategies for oil spills.
- B. Characterize the Arctic shelf basin exchanges under-ice river plumes, oil movement and storage capacity, sea-ice boundaries, presence of polynyas, leads, and land fast ice to better inform spill modeling and response.
- C. Identify the physical processes controlling the exchange between the surf zone and the inner shelf, as well as the internal circulation and dynamics.

ENVIRONMENTAL BASELINE PLANNING (20003)

- A. Evaluate the oil degradation potential of water column and sediment microbial populations to define rates of microbial processes and model baseline dynamics in regions where oil is transported or extracted (e.g., Great Lakes, rivers, ports, offshore).
- B. Study the spatial connectivity (horizontal, vertical, meta-populations) of biota and habitats in the Gulf of Mexico and evaluate how they relate to the resiliency of populations and ecosystems following an oil spill.
- C. Develop marine biotic indices that provide easy to interpret baseline benthic habitat suitability and ecological health data for waters at risk of oil spills (e.g., Gulf of Mexico, Arctic waters).

9.2.2 20100 Series: Response Management Systems Research Priorities (Section 4.3.2.2)

This SRA includes development of systems to manage how data and information are collected, analyzed, documented, and shared between and among, the planning/preparedness and response communities, NIMS, and the public. These systems

are used to integrate diverse sets of narrative, graphic, and video information and many sets and types of raw and analyzed data. Examples of oil spill information systems include: ICS forms; computer systems; data management software and databases; GIS; spill and incident management tracking systems; electronic mail and web content; documents, photographs, and video management and archiving systems; communication systems; public information messages and protocols; remote sensing; and graphical displays.

ICCOPR priorities under this SRA recognize the need to improve virtual information management systems, develop methods to integrate remote sensing data into common operational pictures, and develop spill response planning tools for remote locations.

20100 Series: Response Management Systems SRA Research Needs

- A. Identify needed and available remote sensing (satellite and autonomous systems) data sets, develop methods, and formats that facilitate streamlined integration into common operational pictures.
- B. Evaluate existing virtual oil spill response systems and make recommendations for improvements and best management practices.
- C. Develop spill planning and response management tools based on gap analysis of the availability of countermeasures in Arctic and other remote locations.

9.2.3 20200 Series: Renewable Energy Systems Research Priorities (Section 4.3.2.3)

This SRA focuses on the challenges posed by the development of renewable energy facilities and their use of OPA regulated products that may behave differently than products traditionally considered in spill response plans. This SRA seeks to determine the extent and nature of the fluids used, or planned for use, in renewable energy systems. It also covers research to better understand how the fluids are used, the associated sources and risks of releases, their potential health and environmental consequences, and the ability of current response systems to recover these materials.

20200 Series: Renewable Energy Systems SRA Research Needs

- A. Update existing response tools to incorporate the types of oil products that are, or will be, used on renewable energy facilities in significant quantities (e.g., dielectric fluids).
- B. Develop effective spill response mitigation strategies specific to the risks associated with discharges from wind farms and offshore renewable energy facilities.

C. Identify the potential types, sources, and volumes of oil and fluid discharges from renewable energy systems and associated infrastructure, and how the layouts of these systems may necessitate altering spill response strategies and techniques.

Research Needs under this SRA recognize the growth of the renewable energy sector and the need to identify potential discharge sources from these systems. ICCOPR recommends updating spill response tools and mitigation strategies to include methods specific to the fluids and volumes that could be discharged from renewable energy facilities.

9.3 Response Priority Research Needs



9.3.1 30000 Series: Structural Damage Assessment and Salvage Research Priorities (Section 4.3.3.1)

This SRA includes the development of methodologies and equipment for assessing the extent of damage to a vessel resulting from collision, allision, grounding, explosion, or improper hull stresses during cargo transfers. This area also includes development of methods and technology to graphically present the implications of various measures that can be implemented to stabilize a vessel's condition, reduce the potential for further pollution, and allow it to be moved safely for repairs or disposal.

The priorities in this SRA include the need to use new technologies to assess the integrity of vessels, marine structures, and tanks/voids, and determine the potential for an oil release. Another important priority is to evaluate the residual strength of damaged ships more quickly.

30000 Series: Structural Damage Assessment and Salvage SRA Research Needs

- A. Develop and improve the use of unmanned systems and emerging technologies for underwater assessment of vessels, marine structures, and tanks/voids.
- B. Develop and refine technologies and techniques to better determine the presence of oil and the probability of its release from specific sunken vessels.

C. Evaluate and improve the understanding of residual strength of a ship structure with localized damage and simplify residual strength calculations for quicker results.

9.3.2 30100 Series: At-Source Control and Containment Research Priorities (Section 4.3.3.2)

This SRA includes the development of methods, systems, and equipment for containing and recovering oil at or from the source and for mitigating flow from a damaged vessel, onshore/offshore pipeline, exploration or production platform, temporarily abandoned (plugged) well, or well-head once a spill has begun. Such technologies include wellhead capping systems, ROVs for subsea containment activities, and patching, plugging and sealing systems. This technology is applicable to all geographic/environmental areas (Arctic, terrestrial, water surface, subsurface shallow, and deep and ultra-deep water).

The priorities recognize the need to develop: lightweight subsea capping stacks for extreme environmental conditions, subsea containment that can be integrated into response, technologies for in-field volume and flow rate estimates of blowouts, and estimations (i.e., volume and flow rate) during a subsurface blowout.

30100 Series: At-Source Control and Containment SRA Research Needs

- A. Develop subsea containment equipment for integration into spill response operations.
- B. Develop measurement tools and processes for in-field determination of relative oil and gas bubble volumes and flow rate in subsurface blowouts.
- C. Develop and evaluate lightweight subsea capping stacks and components for High Pressure High Temperature (HPHT) environment conditions.

9.3.3 30200 Series: Chemical and Physical Modeling and Behavior Research Priorities (4.3.3.3)

This SRA includes laboratory research, theoretical research, and field studies aimed at understanding the behavior and characteristics of the full range of petroleum oils. Topics cover behavior and transport in the environment, partitioning of hydrocarbon constituents, and physical interaction with other materials (e.g., rock, sediments, ice). It includes studies of oil behavior and changes throughout the water column in different systems (e.g., riverine, marine). There is particular interest in non-conventional oils such as those produced from the Bakken and Canadian tar sands (diluted bitumen (dilbit) and synthetic bitumen (synbit)). It also incorporates the development and verification of numerical models to predict surface and subsurface movement and weathering (i.e., spreading, evaporation, dispersion, dissolution) of oil spills. This SRA includes methods to provide accurate input data to verify model outputs and development of user-friendly programs to enhance contingency planning and serve as training aides for spill response

teams. Models should be available for various spill scenarios at specific locations for different flow and weather conditions to pre-plan potential boom deployment strategies and estimate response resource needs.

There are six Subcategories for this SRA: Arctic Behavior and Modeling; Oil Behavior Models; Transport Models; Oceanographic Models; Emerging Crudes; and Sinking Oil and Marine Oil Snow Sedimentation and Flocculent Accumulation (MOSSFA). ICCOPR recognizes the importance of addressing Research Needs related to the fate and transport of oil in Arctic conditions when it is released on water and in permafrost, including its persistence/degradation. Research Needs also include the development of three-dimensional models for applications with different response conditions on the subsurface and near surface. ICCOPR recognizes Research Needs related to the characteristics, behavior, and toxicity of emerging crudes and production and fate of MOSSFA in spills.

30200 Series: Chemical and Physical Modeling and Behavior SRA Research Needs

ARCTIC BEHAVIOR AND MODELING (30201)

- A. Develop and improve algorithms for trajectory models in order to better forecast transport of oil in different weather, ice types and conditions in the Arctic; specifically, the oil transport in ice and brine channels, behavior of oil during ice cover freeze or break up, and scaling issues.
- B. Study the fate of oil in Arctic conditions; including open water, ice infested water and oil trapped in ice, under-ice turbulence and currents to develop longer term forecasts, especially during the winter seasons.
- C. Evaluate how petroleum contamination behaves at the active layer/permafrost interface and determine pathways by which petroleum contamination seeps into the permafrost zone.

OIL BEHAVIOR MODELS (30202)

- A. Evaluate the persistence and degradation rates of spilled oil in low temperature conditions.
- B. Develop and improve transport model parameters (e.g., volatilization, solubilization, emulsification, biodegradation, photo-oxidation) for a variety of oil types and environmental conditions.
- C. Develop three-dimensional oil spill models to predict the effect of oil spills in the water column.

TRANSPORT MODELS (30203)

- A. Improve subsea oil detection systems so they are readily deployable and produce reliable input variables for three-dimensional oil spill trajectory models.
- B. Validate existing oil trajectory and fate models to predict the behavior and transport of dispersed oil using data from appropriately designed experimental setting or actual spills.
- C. Evaluate the structure of the near-surface velocity profile and the related dynamics for simulating surface oil transport.

OCEANOGRAPHIC MODELS (30204)

- A. Develop and improve nonproprietary algorithms for oil spill models based on the current state of science.
- B. Improve reliability of modelling systems or methods that can scale down from the ocean to coastal environments.
- C. Evaluate the near-surface ocean velocity structure and interfacial stresses between air, oil and water under different wind, wave and current conditions to improve oil spill models.

EMERGING CRUDE (30205)

- A. Determine the toxicity and environmental fate of unweathered and weathered dilbits to support hazard assessments in aquatic and terrestrial environments.
- B. Conduct research on the physical properties and behavior of the diluent component of oil sands mixtures to improve fate and transport models that address public health concerns.
- C. Synthesize existing information on chemical and physical characteristics of emerging crudes (including blends of dilbit, synbit and Bakken Crude) to inform models and provide science-based guidance on response tactics.

SINKING OIL AND MARINE OIL SNOW SEDIMENTATION AND FLOCCULENT ACCUMULATION (MOSSFA) (30206)

- A. Determine the factors that enhance or diminish MOS production across a variety of environments to develop an understanding of the forcing factors that lead to MOSSFA events.
- B. Develop research on marine oil snow sedimentation and flocculent accumulation (MOSSFA) timescales for formation, sinking, and incorporation into sediments as a basis for modelling parameters.
- C. Conduct laboratory experiments to establish the parameters affecting resuspension and breakup of oil- particle aggregates for oil spill models.

9.3.4 30300 Series: Oil Spill Detection and Surveillance Research Priorities (Section 4.3.3.4)

This SRA refers to methods and equipment for characterizing and monitoring oil spills preand post-implementation of response options, and the detection of unknown discharges.

This SRA includes surface and subsurface oil spill surveillance including devices, sensors,
and systems for detecting and tracking spills, determining the area and thickness of a slick,
and measuring the physical properties of the oil. Examples of equipment considered in
this area are: surface spill tracking buoys; airborne remote sensors and data analysis
systems; fluorometers and light-scattering sensors; and satellite remote sensing data and
on/in-water detection devices with the ability to conduct nighttime and low light recovery
operations. It includes research supporting development of monitoring protocols for
subsea and surface responses or improvements to existing ones such as the NRT Atypical
Use guidance or the SMART guidance, as applicable. Evaluation of techniques for
autonomous sensing operations and reporting from remote locations where logistical
challenges limit human accessibility is included.

There are three Subcategories for this SRA: Remote Detection; Monitoring; and Submerged Oil Detection. The priorities for this SRA focus on the development of improved technologies, chemical sensors, lasers, and new technologies for monitoring and detecting oil in deep water and on the bottom, including dispersed oil. The Research Needs also focus on the use of autonomous and unmanned vehicles for remote sensing of surface and subsurface oil characteristics, including in the Arctic. ICCOPR also recognizes the need to further refine the existing SMART protocols.

30300 Series: Oil Spill Detection and Surveillance SRA Research Needs

REMOTE DETECTION (30301)

- A. Develop/advance algorithms, sensors, and platforms (e.g., UAS, ROV, AUV) to accurately characterize, quantify, and measure the surface oil state (i.e., emulsified or not), oil volume, and oil thickness including under low visibility conditions (e.g., night, fog, and ice cover) in near real time, above and below surface.
- B. Develop near real time data processing tools, products, and protocols that integrate data across all sensors and platforms.
- C. Advance technologies that enable remote oil spill detection and mapping in the Arctic to minimize false-positives and to accurately measure slick thickness.

MONITORING (30302)

- A. Develop or refine protocols (e.g., SMART or equivalent) for the detection and monitoring of floating, submerged, and burned oil during subsea and surface releases.
- B. Develop and advance the use of unmanned and autonomous systems to monitor and characterize surface and subsurface oil spills.
- C. Evaluate new technologies to improve oil, dispersed oil, and dispersant detection in the water column and on the seafloor for monitoring dispersant effectiveness and hydrocarbon concentrations.

SUBMERGED OIL DETECTION (30303)

- A. Develop new or improve existing chemical sensors and platforms for detecting submerged and sunken oil in deep water (over 1,000 feet) and ultra-deep water (over 5,000 feet).
- B. Evaluate and advance technologies (e.g., laser fluorosensors, LiDAR) for detecting submerged and sunken oil including oil-particle aggregates mixed into bottom sediments.
- C. Identify and develop new methods of detecting, monitoring, containing and recovering sunken or submerged oil.

9.3.5 30400 Series: In- and On-water Containment and Recovery Research Priorities (Section 4.3.3.5)

This SRA includes the development of methods, equipment, and materials for physically containing and removing oil from the surface, in the water column, or on the bottom of the sea/lake/riverbed. This SRA focuses on improving traditional equipment such as booms, skimmers, and sorbent materials, as well as developing new approaches to surface containment, and equipment and systems specific to containment and recovery of subsurface oils.

ICCOPR identified priorities in two Subcategories: Control and Recovery Technology; and Recovery Operations and Testing. The priority Research Needs focus on conducting field trails to identify operational response gaps and developing recovery tools for emerging oils and submerged, suspended, and sunken oil. ICCOPR acknowledges the need for advanced tools and technologies that operate in cold and harsh environments.

30400 Series: In- and On-water Containment and Recovery SRA Research Needs

CONTROL AND RECOVERY TECHNOLOGY (30401)

- A. Conduct field trials or use spills of opportunity to find and address specific gaps in current operational response capability of Arctic offshore oil spill detection and response.
- B. Improve efficiency and develop recovery tools and systems for oil submerged, suspended in the water column, or on/within submerged sediments (sea, lake, river).
- C. Develop skimmers for emerging oils (e.g., very low sulfur fuel oil, dielectric fluids).

RECOVERY OPERATIONS AND TESTING (30402)

- A. Develop methods, tools, and technologies customized to the specific characteristic of cold and harsh environment (e.g., oil trapped in or under ice, subsea spills).
- B. Develop surrogates for different types of oil for training, research, development, and testing of oil spill recovery equipment.
- C. Develop oil collection and containment systems that can increase encounter and capture rate of surface oil slicks that are compatible with existing Oil Spill Response Organization (OSRO) equipment.

9.3.6 30500 Series: Shoreline Containment and Recovery Research Priorities (Section 4.3.3.6)

This SRA covers new methods, treating agents, and equipment for removing oil from shorelines, as well as mitigating the environmental impact of oil that remains. Specifically, it includes water washing and flooding techniques, the use of chemical treating agents, and novel applications of mechanical removal techniques and equipment. It also includes analysis, evaluation, and decision-making (risk, benefits) for the use of active shoreline oil removal techniques versus passive naturally occurring processes.

ICCOPR recognizes the difficulty of relying on physical recovery on shorelines and exploring the role of alternative response technologies. Priorities in this SRA focus on the effectiveness of airborne technologies, and the use of canines for oil detection and their integration into SCAT.

30500 Series: Shoreline Containment and Recovery SRA Research Needs

A. Evaluate the effectiveness of alternative response technologies for shoreline or nearshore clean-up; including bioremediation agents, surface washing agents, and mechanical methods.

- B. Evaluate oil detection sensors on/in different platforms (e.g., satellite, aircraft, and drone) for Shoreline Cleanup and Assessment Technique (SCAT) data collection to develop best practices.
- C. Expand current capabilities of Oil Detection Canines (ODCs) to support shoreline spill response surveys and operations.

9.3.7 30600 Series: Dispersants Research Priorities (Section 4.3.3.7)

This SRA addresses the deployment and use of chemical products designed to interact with marine oil slicks by reducing the oil/water interfacial tension and creating tiny droplets with the aid of waves or other energy sources. Research areas for dispersants include: developing appropriate dispersant applications for cold weather and deep sea environments; increasing dispersant effectiveness for water surface and subsurface applications (e.g., effective on a wider viscosity and emulsification range, calm sea conditions); reducing ecological effects of individual components and the overall dispersant in the water column; refining vessel, aircraft, and subsea application methods and equipment; developing enhanced monitoring methods and systems for determining the effectiveness of surface and subsea application of dispersants; distinguishing physically versus chemically dispersed oil; studying the distribution and impact of chemically dispersed oil in the environment; and understanding regional variations in dispersant performance and potential environmental impacts. This SRA includes research that enhances the ability to predict dispersant effectiveness on various oil types and at varying application rates, including weathered/emulsified oils and a range of water salinities. This SRA also encompasses studies to determine the suitability of subsea application of dispersants in the Arctic region where the unique conditions (e.g., shallow depths, water salinity, ice-infested water, under-ice discharges) could influence their fate and effects. An important supporting activity is the development of an information database on dispersant product effectiveness, application procedures, and effects. Also included in this SRA is research on the potential acute and chronic effects of dispersants on organisms and populations at various depths.

This SRA includes six Subcategories: Cold Weather and Ice Conditions; Behavior; Environmental Effects; Efficacy and Effectiveness; Fate: and Subsurface. It is important to understand how dispersants behave in the environment and their potential impacts. Specifically, ICCOPR identified Research Needs that focus on understanding the: efficacy, deployment methods, and timing of dispersant use in cold environments; behavior, transport, and efficacy of dispersants over longer times (e.g., storage, aerosolization greater than four hours after application); toxicological effects on humans and marine organisms in a variety of environments under real-world conditions; incorporation of methods, including remote sensing, in determining the effectiveness of dispersant application, especially when interpreting results for laboratory and tank testing; the fate

(e.g., photo-oxidation) of dispersants, including their persistent components and dispersed oil in a variety of environments; and the effects of subsea dispersant injection on the fate and transport of oil under real-world conditions.

30600 Series: Dispersants SRA Research Needs

COLD WEATHER AND ICE CONDITIONS (30601)

- A. Investigate the "windows of opportunity" for potential deployment of dispersants for various oil types and weathering states over a range of environmental conditions in the Arctic and sub-Arctic.
- B. Determine the efficacy of dispersants for various oil types over a range of cold water and ice conditions.
- C. Develop chemical dispersant products and dispersant spray systems with associated deployment equipment that are designed for cold environments.

BEHAVIOR (30602)

- A. Conduct efficacy testing on stockpiled chemical dispersants as a function of shelf life.
- B. Evaluate the behavior and transport of dispersants and dispersed oil under a range of environmental conditions.
- C. Determine potential for aerosolization of chemically dispersed oil droplets during emergency operations (e.g., aerial or boat spray application) no sooner than 4 hours after slick formation.

ENVIRONMENTAL EFFECTS (30603)

- A. Conduct research on the ecotoxicological effects of oil and chemically dispersed oil in surface waters and the deep-sea compared to nearshore environments.
- B. Evaluate the toxicity of dispersants and chemically dispersed oil on key Arctic marine species with experimental designs that incorporate real-world conditions and concentrations.
- C. Investigate the human health effects of dispersants to determine exposure thresholds to further inform exposure limits for setback distances.

EFFICACY AND EFFECTIVENESS (30604)

A. Evaluate the ability of commercially available remote sensors to detect operational effectiveness of surface applied dispersants to enhance SMART protocols.

- B. Develop methods to determine the relative effectiveness of surface dispersant delivery techniques/systems and their relationship to encounter rate.
- C. Develop methods to quantify the factors needed to scale results of laboratory and wave tank experiments so that they become more representative of real-world dispersant effectiveness.

FATE (30605)

- A. Evaluate the environmental fate and transport of dispersed oil and dispersants within surface, subsurface, and deep water scenarios.
- B. Study and understand the fate of persistent components of dispersants (e.g., DOSS, DGBE, solvents) and the metabolic processes underlying oil and dispersant co-degradation.
- C. Determine the effects of photo-oxidation on floating oil and on chemically and physically dispersed oil droplets for a range of oils (light to heavy, sweet to sour) and dispersant mixtures.

SUBSURFACE (30606)

- A. Investigate and quantify the effects of sub-surface dispersant injection (SSDI) use on the fate of oil constituents, such as volatile organic compounds (VOC) concentrations, at the sea surface.
- B. Quantify the relationship between oil properties and dispersant effectiveness and its effect on subsurface transport of oil constituents under different subsea injection scenarios.
- C. Conduct large-scale experiments that mimic real world conditions to understand the size of droplets emanating from a blowout and their coalescence and resurfacing both before and after application of dispersants.

9.3.8 30700 Series: *In-Situ* Burning (ISB) Research Priorities (Section 4.3.3.8)

This SRA addresses equipment and techniques required to ignite and sustain combustion of oil spills on the water, along shorelines, and on land. Also considered is research on IWI as a source control measure. A source of ignition must be present, as well as the necessary mix of fuel (e.g., oil) and oxidant (e.g., oxygen) to burn. Because slick thickness is a key variable determining whether the oil will burn, this research area includes development of equipment such as fire-resistant booms and herders to concentrate the slick thickness, and improved ignition devices. This SRA also covers developing knowledge of the conditions under which equipment and techniques can be applied effectively, including evaluation of use in frigid (i.e., Arctic) environments, where cold conditions and ice limit operational effectiveness of mechanical containment and recovery of spilled oil. This SRA also includes research to develop new methods to enhance efficiency and burn

weathered, emulsified, and more viscous oils. Research into the production of residuals including soot and other ISB byproducts, and the techniques and equipment to recover them is also included in this SRA.

There are two Subcategories: Effectiveness and Impacts; and Planning and Technology. The priorities for this SRA address monitoring and improving burn efficiency (e.g., extending burn times) and understanding the fate and effects of residue and smoke plumes on humans and benthic organisms. ICCOPR recognizes the need for research on ISB in extreme environments, specifically the Arctic.

30700 Series: *In-Situ* Burning (ISB) SRA Research Needs

EFFECTIVENESS AND IMPACTS (30701)

- A. Develop techniques (e.g., booming, ignition strategies) that enhance burn efficiency, expand ignition envelopes, and delay extinction for oil slicks and emulsions and in extreme environments.
- B. Conduct research on *in-situ* burning residue toxicity, physical and chemical properties, and bioavailability, including potential benthic community effects.
- C. Develop improved pre- and post-spill air plume modeling to support decision making for protection of sensitive areas and populations.

PLANNING AND TECHNOLOGY (30702)

- A. Develop models of physical processes to predict the fate and transport of sinking residues.
- B. Develop a deployable remote sensing system to monitor open water burning parameters and estimate efficiency.
- C. Determine ignition methods, limitations and burning behaviors of crude oils in the Arctic.

9.3.9 30800 Series: Alternative Chemical Countermeasures Research Priorities (Section 4.3.3.9)

This SRA includes the development and use of various spill response chemicals to treat slicks on the surface of the water making oil more amenable to mechanical recovery, ISB, and other techniques. These chemicals include solidifiers, herding agents, elasticity modifiers, shoreline pre-treatment agents, and emulsion treating agents (de-emulsifiers). Research includes improving chemical formulations, refining application techniques, and conducting studies of effectiveness and environmental effects.

ICCOPR priorities in this SRA recognize the potential of alternate chemical treatments to herd oil slicks and break emulsions to enhance response. The priorities focus on evaluating the effects of these treatments when used in conjunction with ISB and oil recovery.

30800 Series: Alternative Chemical Countermeasures SRA Research Needs

- A. Characterize the differences in biodegradation and toxicity of burnt oil residues and native crude oil when chemical agents are used.
- B. Evaluate the effectiveness of herding surfactants and emulsion breakers in conjunction with *in-situ* burning.
- C. Study the potential use of chemical herders to enhance response capabilities of *in-situ* burning, recovery of oil-in-ice, or recovery of oil in confined/covered spaces.

9.3.10 30900 Series: Oily and Oil Waste Disposal Research Priorities (Section 4.3.3.10)

This SRA includes study and development of analytical methods, procedures, equipment, and techniques to manage and dispose of oil, oily water, oiled soils, and oiled debris recovered on-water and on land during pollution responses. Specific technologies include waste segregation, temporary storage, solidification and stabilization prior to landfill disposal or recycling, oil reclamation, incineration, and biological treatment (i.e., land farming, composting). It also includes techniques and equipment for onsite oil-water separation, filtration, and decanting operations that reduce the volumes of material to be handled, transported, and disposed.

ICCOPR priorities for this SRA focus on storage, waste issues and recycling. The priorities acknowledge the need to develop new systems and methods for remote and harsh environments, various oil types, and to reduce secondary waste.

30900 Series: Oily and Oil Waste Disposal SRA Research Needs

- A. Investigate and develop methods for onsite treatment, storage or disposal of recovered oil/pollutants and secondary waste in remote or harsh environments.
- B. Test developed systems for oil/water separation decanting to verify performance and optimize operational use for various oil types.
- C. Develop methods to reduce secondary waste from oil spill recovery through the development of reusable sorbent materials, portable incinerator units and other techniques.

9.3.11 31000 Series: Bioremediation Research Priorities (Section 4.3.3.11)

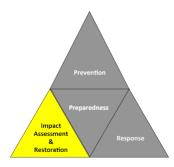
This SRA includes research and technology to exploit the capabilities of microorganisms and plants to accelerate the rate of degradation of oil in soil and water. Bioremediation is largely an *in-situ* technology as *ex-situ* use requires removal and further manipulations that may have a greater potential for environmental harm. Research methods are needed for nutrient and/or microbial enrichment to accelerate the biodegradation process on land (bio-augmentation). Research is also needed on bioremediation in the presence of dispersants, herders, and other chemical agents in water. In areas such as coastal wetlands, where stranded oil may have penetrated the anaerobic subsurface, topics include wicking oil to aerobic conditions and nutrient enrichment. This SRA also includes the application of bioremediation for more effective response and restoration including phytoremediation (remediation using plants), as longer-term restoration technique.

ICOCPR priorities under this SRA focus on gaining a better understanding of the bioremediation process and the factors associated with its use in oil spill remediation. The Research Needs recognize the need to understand biodegradation in Arctic conditions and on oil droplets, as well as the effectiveness of biodegradation as a response technology for a variety of oils in the field.

31000 Series: Bioremediation SRA Research Needs

- A. Conduct research on the relative effectiveness and environmental impacts of natural and enhanced bioremediation technologies with a variety of oils under a range of field conditions.
- B. Evaluate the biodegradation rate, spatial heterogeneity of oil degraders, and oil degradation pathways in Arctic marine environments.
- C. Evaluate the lag time associated with the onset of biodegradation in laboratory experiments and how it translates to microbial growth on oil droplets in the field.

9.4 Injury Assessment and Restoration Priority Research Needs



INJURY ASSESSMENT AND RESTORATION

9.4.1 40000 Series: Environmental Effects and Ecosystem Recovery Research Priorities (Section 4.3.4.1)

This SRA includes laboratory research, field studies, and modeling efforts to understand and predict the short- and long-term effects of oil spills at the ecosystem level. It includes research into the short- and long-term recovery of various types of environments and the chronic effects of oil spills on habitats, species, recovery and rehabilitation of wildlife, and communities. This SRA includes the effects of the oil and the countermeasures and cleanup techniques used to remove it. It also includes research to determine the rate of ecosystem recovery with and without countermeasures and cleanup.

The priorities selected by ICCOPR reflect the continued need to assess the short- and long-term effects of oil spills. ICCOPR identified priorities within six Subcategories for this SRA due to the large number of identified Research Needs: Species Impacts; Toxicological and Sub- lethal Impacts; Sunken and Submerged Oil Impacts; Ecosystem and Habitat Impacts; Recovery; and Risk Assessment and Impact Metrics.

40000 Series: Environmental Effects and Ecosystem Recovery SRA Research Needs

SPECIES IMPACTS (40001)

- A. Develop an increased understanding of the impacts of spilled oil and response measures (*in-situ* burning, chemical dispersants and herding agents) on Arctic ecology including: (1) sensitivity differences between Arctic organisms and commonly used test organisms, (2) identifying specific metrics and methods for evaluating oil exposure and impacts on organisms, populations, and habitats in the Arctic to support future NRDA activities in high risk for oil spills, and (3) impacts on populations of key Arctic species and their implications on resilience and recovery, and ecological processes (i.e., trophic level impacts).
- B. Study the effect of exposure to oil on physiological functions of organisms (immune, reproductive, and other vital systems); potential impacts on individual fitness; and population viability rates, abundance, and trends.

C. Research on how oiling affects sea turtles and marine mammals, particularly about the types and concentrations of chemicals contained in the air directly above an oil spill, because sea turtles and marine mammals breathe in close proximity to the seawater—air interface.

TOXICOLOGICAL AND SUB-LETHAL IMPACTS (40002)

- A. Conduct research on key species to determine the long-term, sub-lethal, and latent mortality effects of short-term exposure to oil and synthesize existing research to support extrapolation to population, community, and ecosystem effects.
- B. Study oil-specific biomarkers of exposure and injury, establish mechanistic linkages between biomarkers and effects, and develop guidelines for using transcriptional and other biomarker methods for a range of species, including timing for sample collection and use and interpretation of data.
- C. Study the acute and chronic toxicity, bioavailability, and other characteristics of oil sands products (i.e., dilbit etc.) and their byproducts to determine how they affect keystone or ecologically important species in addition to standard test species to support more informed hazard assessments of spills in aquatic and terrestrial environments.

SUNKEN AND SUBMERGED OIL IMPACTS (40003)

- A. Study MOSSFA/MOS behavior, fate and effects on marine organisms and deep ocean ecosystems; and the role of dispersants in the formation of marine snow.
- B. Use models, simulations, and field trials to develop an increased understanding of oil and oil-particle aggregate behavior and impacts in fresh and cold water such as the Great Lakes, including 1) fate and transport and 2) toxicity and physical effects on benthic environments.
- C. Develop an understanding of the exposure pathways and long term effects to species and benthic communities from sunken and submerged oil and residues.

ECOSYSTEM AND HABITAT IMPACTS (40004)

- A. Research the extent to which oil is transferred to the next trophic level within the water column by microbial and plankton communities under field relevant conditions.
- B. Develop and define relevant exposure conditions (spatially and temporally) and examine connections between exposure and ecological effects.

C. Continue to study the long-term ecosystem and habitat impacts of oil spills so that findings may be incorporated into predictive models for cascading effects.

RECOVERY (40005)

- A. Conduct follow up studies from historical spills to evaluate the recovery rates of various resources exposed and the effectiveness of the mitigation techniques used.
- B. Study the recovery of injured habitats, develop conceptual models of ecological service loss, synthesize existing research, and use collected information to parameterize recovery models.
- C. Study the recovery potential of pelagic resources (e.g., fish and marine mammals) from offshore spills and collect abundance, distribution, and movement ecology information from a broader cross-section of these open-ocean species.

RISK ASSESSMENT AND IMPACT METRICS (40006)

- A. Investigate the value and feasibility of establishing pre-staged or mobile oiled wildlife response and rehabilitation kits, and facility modules in the Arctic region.
- B. Conduct research to evaluate and improve existing metrics for assessing injury and damages to natural resources.
- C. Improve components of ecosystem modeling capabilities, such as the collection of data for model development (e.g., parameterizing trophic interactions from diet studies), calibration, and validation for better estimates of natural resource injury.

9.4.2 40200 Series: Environmental Restoration Methods and Technologies Research Priorities (Section 4.3.4.2)

This SRA includes development of methods and technologies to facilitate and accelerate the recovery of resources following an oil spill. It includes research into the effectiveness of approaches for environmental restoration. It also includes evaluations and comparisons of the factors affecting success of the restoration methods and technologies and studies of previous restoration efforts and natural recovery.

The priorities in this SRA focus on optimizing best practices to sustain long-term restoration efforts and combined effects of oily and other co-occurring physical changes (e.g., flooding).

40200 Series: Environmental Restoration Methods and Technologies SRA Research Needs

- A. Study and identify indicators associated with long-term restoration to develop best practices and lessons learned. Use those results to inform and enhance future restoration practices, assessments methods, and performance metrics.
- B. Conduct comparative analysis of rates of recovery following restoration vs. natural attenuation to improve restoration and monitoring protocols.
- C. Determine the combined effects of oiling at the marsh edge to inland sediments, functional changes at the microbial level, and the confounding effects of physical changes to the marshes over time, such as from flooding and marsh erosion.

9.4.3 40300 Series: Human Safety and Health Research Priorities (Section 4.3.4.3)

This SRA includes studies on the effects of spilled oil and response activities on human health and safety for workers and the public. It includes the study of oil weathering throughout the water column and the potential concerns relative to worker health and safety. It focuses on the development of monitoring instruments, procedures, and processes to inform personnel engaged in response activities, as well as the general public, who could be affected by the spill and response options. It also includes studies of the safety of seafood that can impact commercial and recreational fishing and subsistence seafood use. In a spill area to determine if they are safe to market and consume. Research on seafood safety may include petrochemical toxicology and profiling, risk analysis, sampling and testing methodology development, and risk communications.

There are two Subcategories to this SRA: Safety; and Human Exposure. The research priorities focus on worker safety, human exposure, and seafood safety. ICCOPR recommends incorporating toxicity and human exposure data into long-term health studies of responders and response frameworks. ICCOPR also recommends more research on consumption risks associated with seafood during oil spills, protocols for rapid exposure assessments for oil spills including the OSP-related exposures.

40300 Series: Human Safety and Health SRA Research Needs

SAFETY (40201)

A. Review, evaluate, and enhance current state of personal protective equipment (PPE) standards and practices for protecting on-scene personnel from exposure, including identifying and addressing needs for cold weather and Arctic operations.

- B. Study the potential toxicity of polycyclic aromatic hydrocarbons (PAHs) to human health and incorporate them into human health risk assessments and characterizations; including long-term health studies of oil spill responders.
- C. Study methods to detect levels of air pollutants at the source and methods to communicate risks and notify communities and responders as the plume drifts.

HUMAN EXPOSURE (40202)

- A. Evaluate and enhance frameworks to rapidly collect data and assess human exposure during and after oil spills.
- B. Continue to develop methods for evaluating human exposure to and risk from consumption of seafood potentially contaminated by oil spills, focusing on 1) culturally tailored dietary assessments, 2) concentrations of oil-derived compounds that lead to bioaccumulation, and 3) the injuries from long-term exposure or high consumption rates.
- C. Study the human exposure pathways associated with discharges of oil sands products (OSP) and processing byproducts.

9.4.4 40400 Series: Sociological and Economic Effects Research Priorities (Section 4.3.4.4)

This SRA includes studies on how oil spills and response affect the sociological fabric of communities and their economies. Disciplines encompassed in this research area include sociology, economics, behavioral sciences, political science, and law. It also involves studies on risk communication and community resilience.

There are two Subcategories in this SRA: Community and Economic Impacts; and Human Impacts. The priority Research Needs focus on improving risk and crisis communication methods and understanding the impacts of spills on community vulnerability and resilience, including those in more at-risk areas. ICCOPR acknowledges the need to develop methods for understanding and tracking mental health impacts and real-time public perception during and after a release.

40400 Series: Sociological and Economic Effects SRA Research Needs

COMMUNITY AND ECONOMIC IMPACTS (40301)

- A. Evaluate the changes in Arctic and subarctic communities in response to natural and anthropogenic stressors as predictors of how potential oil spills would affect the socioeconomic fabric of at-risk communities, especially those communities in remote and ice-edge communities.
- B. Evaluate and enhance the effectiveness of methods for communicating risk tradeoffs to various audiences during oil spills.
- C. Study the long-term impacts of spills on community vulnerability and resilience, including socioeconomic impacts.

HUMAN IMPACTS (40302)

- A. Improve methods for oil spill crisis and risk communication with the general public.
- B. Develop approaches and systems for tracking public fears, understanding, and behavior in real-time regarding oil spills.
- C. Develop protocols and approaches to mitigate mental health impacts from oil spills, which can be incorporated into preparedness and response plans.

REFERENCES

- ABSG Consulting Inc. (2018). U.S. Outer Continental Shelf oil spill statistics (Report no. BOEM 2018-006). U.S. Department of Interior, Bureau of Ocean Energy Management.

 https://www.boem.gov/sites/default/files/boem-newsroom/Library/Publications/2018/BOEM-2018-006_OCS-Spill-Statistics-Report---FINAL.pdf
- Aggarwal, S., Schnabel, W., Buist, I., Garron, J., Bullock, R., Perkins, R., Potter, S., & Cooper, D. (2017).

 Aerial application of herding agents to advance in-situ burning for oil spill response in the Arctic:

 A pilot study. *Cold Regions Science and Technology*, 135, 97–104.

 https://doi.org/10.1016/j.coldregions.2016.12.010
- Ahnell, A., Davies, E., Brandvik, P.J., & Leirvik, F. (2018). Optical Monitoring of Subsea Blowout Droplets and Subsea Dispersant Efficacy. *U.S. Department of Interior, Bureau of Safety and Environmental Enforcement*. https://bsee_prod.opengov.ibmcloud.com/sites/bsee.gov/files/research-reports//1084aa.pdf
- Alaska Department of Environmental Conservation (ADEC). (2016). F/V Alaska Juris Incident. *State of Alaska, Division of Spill Prevention and Response*. https://dec.alaska.gov/spar/ppr/spill-information/response/2016/05-juris/
- Alaska Department of Environmental Conservation (ADEC). (2018). Situation Report Port William Shuyak Island Bunker C Spill. State of Alaska, Division of Spill Prevention and Response. https://dec.alaska.gov/spar/ppr/spill-information/response/2018/04-shuyak/
- Allison, E., & Mandeler, B. (2018). Petroleum and the environment. *The American Geosciences Institute*.https://www.americangeosciences.org/sites/default/files/AGI_PetroleumEnvironment_web.pdf
- American Petroleum Institute (API). (2009). Analysis of U.S. Oil Spillage. *American Petroleum Institute*. https://www.api.org/environment-health-and-safety/clean-water/oil-spill-prevention-and-response/~/media/93371EDFB94C4B4D9C6BBC766F0C4A40.ashx
- American Petroleum Institute (API). (2018). The economic impacts of allowing access to the pacific OCS for oil and natural gas exploration and development. *American Petroleum Institute*. https://www.noia.org/wp-content/uploads/2018/04/180309-Calash-Pacific-OCS-Development-Economic-Impacts-Report-Final.pdf
- American Petroleum Institute (API). (2018). The economic impacts of allowing access to the eastern Gulf of Mexico for oil and natural gas exploration and development. *American Petroleum Institute*. https://www.noia.org/wp-content/uploads/2018/04/180309-Calash-Eastern-Gulf-Development-Economic-Impacts-Report-Final.pdf
- American Wind Energy Association (AWEA). (2020). U.S. Offshore Wind Power Economic Impact Assessment. *American Wind Energy Association*. https://supportoffshorewind.org/wp-content/uploads/sites/6/2020/03/AWEA_Offshore-Wind-Economic-ImpactsV3.pdf

- AMOG Consulting. (2020). Validating and Expanding the Dispersant Spray Drift Decision Support Tool. U.S. Department of Interior, Bureau of Safety and Environmental Enforcement. https://www.bsee.gov/research-record/validating-and-expanding-the-dispersant-spray-drift-decision-support-tool
- Arctic Domain Awareness Center (ADAC). (2016). Arctic-Related Incidents of National Significance
 Workshop on Maritime Mass Rescue Operations. *U.S. Department of Homeland Security*.
 https://arcticdomainawarenesscenter.org/Downloads/PDF/Arctic%20IoNS/ADAC_Arctic%20IoNS%202016_Report_160906.pdf
- Arctic Domain Awareness Center (ADAC). (2017). Arctic-Related Incidents of National Significance
 Workshop 2017: "Coping with the Unthinkable...an Arctic Maritime Oil Spill". U.S. Department of
 Homeland Security.
 https://arcticdomainawarenesscenter.org/Downloads/PDF/Arctic%20IoNS/ADAC_Arctic%20IoN
 S%202017 Report 170209.pdf
- Arctic Domain Awareness Center (ADAC). (2019). Arctic-Related Incidents of National Significance 2019
 Alaska Native & Rural Arctic "Insights" Community Workshop. *U.S. Department of Homeland Security*.

 https://arcticdomainawarenesscenter.org/Downloads/PDF/ADAC_Arctic%20IoNS%202019_Arctic%20Insights%20Community%20Workshop 190711.pdf
- Arctic Domain Awareness Center (ADAC). (2019). Arctic-Related Incidents of National Significance 2019 "Stressing the system...Managing a Complex Arctic crisis". *U.S. Department of Homeland Security*. https://arcticdomainawarenesscenter.org/Downloads/PDF/ADAC_Arctic%20IoNS%202019_Stressing%20the%20Managing%20a%20Complex%20Arctic%20Crisis 190716.pdf
- Australian Government. (2017). Australian Governments Report on the implementation of the recommendations from the Montara Commission of inquiry. *Australian Government*. https://www.industry.gov.au/sites/default/files/August%202018/document/pdf/australian-government-report-on-the-implementation_of-the_recommendations_from_the_montara-commission-of-inquiry.pdf
- Australian Maritime Safety Authority (AMSA). (2010). Response to the Montara Wellhead Platform Incident Report of the Incident Analysis Team. *Australian Government*. https://www.amsa.gov.au/marine-environment/incidents-and-exercises/response-montara-wellhead-platform-incident
- Baker, S., Babaei, H., Pilechi, V., & Potter, S. (2019). Research and Development of Oil Containment Boom Designs. *U.S. Department of Interior, Bureau of Safety and Environmental Enforcement*. https://www.bsee.gov/sites/bsee.gov/files/research-reports//1089aa.pdf
- Barker, C. (2019). Final Report: WebGNOME Trajectories ADIOS Oil Database Project. *U.S. Department of Interior, Bureau of Safety and Environmental Enforcement*. https://www.bsee.gov/sites/bsee.gov/files/research-reports//1076aa.pdf
- Barker, C. H., Kourafalou, V. H., Beegle-Krause, C. J., Boufadel, M., Bourassa, M. A., Buschang, S. G., Androulidakis, Y., Chassignet, E. P., Dagestad, K.-F., Danmeier, D. G., Dissanayake, A. L., Galt, J.

- A., Jacobs, G., Marcotte, G., Özgökmen, T., Pinardi, N., Schiller, R. V., Socolofsky, S. A., Thrift-Viveros, D., & Zelenke, B. (2020). Progress in Operational Modeling in Support of Oil Spill Response. *Journal of Marine Science and Engineering*, 8(9), 668. https://doi.org/10.3390/jmse8090668
- Benedeck, C. (2020). Environmental response to the MV Wakashio oil spill in Mauritius. *UNEP/OCHA Joint Environment Unit*. https://www.genevaenvironmentnetwork.org/wp-content/uploads/2020/08/GEN MSbrief 8Sep2020 Mauritius xg.pdf
- Benoit, D., Halanych, K., Shepherd, J., Shaw, R., & Wilson, C. (2016). Special Issue on GoMRI: Deepwater Horizon Oil Spill and Ecosystem Science [Special Issue]. *Oceanography 29* (3). https://tos.org/oceanography/issue/volume-29-issue-03
- Bennington Castro, J. (2018). The Saga of Pacific Paradis. *U.S. Department of Commerce, National Oceanic Atmospheric Administration*. https://www.fisheries.noaa.gov/feature-story/saga-pacific-paradise
- BMT Fleet Technology. (2017). Definition of Geotechnical and Operational Load Effects on Pipeline Anomalies. *U.S. Department of Transportation, Pipeline and Hazardous Materials Safety Administration*. https://primis.phmsa.dot.gov/matrix/PrjHome.rdm?prj=561
- Boer, P., Haines, H., Horchens, L., Tomar, P., & Vinyard, J. (2016). In-Ditch Validation Methodology for Determination of Defect Sizing. *U.S. Department of Transportation, Pipeline and Hazardous Materials Safety Administration*. https://primis.phmsa.dot.gov/matrix/PrjHome.rdm?prj=503
- Bonheyo, G., Jeters, R., Shin, Y., Park, J., Kuo, J., Avila, A., Symes, M. (2017). Multifunctional Herding-Sorbent Agents for Use in Icy Water. *U.S. Department of Energy, Pacific Northwest National Laboratory*. https://www.bsee.gov/sites/bsee.gov/files/research-reports//1071aa.pdf
- Brown, L.D., Cologgi, D.L., Gee, K.F., & Ulrich, A.C. (2016). Chapter 12 Bioremediation of Oil Spills on Land. *Oil Spill Science and Technology (2nd ed., 699-729) Gulf Professional Publishing*. https://doi.org/10.1016/B978-0-12-809413-6.00012-6
- Bureau of Ocean Energy Management (BOEM). (n.d.). Pacific OCS region lease management. *U.S. Department of the Interior.* https://www.boem.gov/oil-gas-energy/leasing/pacific-ocs-region-lease-management
- Bureau of Ocean Energy Management (BOEM). (2016). Notice of availability of the 2017-2022 Outer Continental Shelf oil and gas leasing proposed final program. *Federal Register*, *81(226)*, *84612-84615*. https://www.boem.gov/sites/default/files/regulations/Federal-Register-Notices/2016/81-FR-84612.pdf
- Bureau of Ocean Energy Management (BOEM). (2021). Offshore Statistics by Water Depth. *U.S. Department of the Interior*. https://www.data.boem.gov/Leasing/OffshoreStatsbyWD/Default.aspx
- Bureau of Safety and Environmental Enforcement (BSEE). (2018). Investigation of May 11, 2016, Shell Glider Subsea Jumper Leak, Lease OCS-G15565, Green Canyon Block 248 Subsea Well #4. *U.S.*

- *Department of the Interior*. https://www.bsee.gov/sites/bsee.gov/files/panel-investigation/shell-glider-panel-report-gomr-leadership-review-completed-9-27-17b.pdf
- Bureau of Safety and Environmental Enforcement (BSEE). (2019). Investigation of October 11, <u>2017</u>. Flowline Jumper Failure. BSEE Panel Report 2019-002. *U.S. Department of the Interior*. https://www.bsee.gov/sites/bsee.gov/files/reports/mc209-report.pdf
- Bureau of Transportation Statistics. (2018). Petroleum oil spills impacting navigable U.S. waters. *U.S. Department of Transportation*. https://www.bts.gov/content/petroleum-oil-spills-impacting-navigable-us-waters
- Bureau of Transportation Statistics. (2019). U.S. oil and gas pipeline mileage. *U.S. Department of Transportation*. https://www.bts.gov/content/us-oil-and-gas-pipeline-mileage
- Bureau of Transportation Statistics. (2020). Shipments of U.S. crude oil moved by pipeline, tanker and barge, and rail. *U.S. Department of Transportation*. https://www.bts.gov/shipments-us-crude-oil-moved-pipeline-tanker-and-barge-and-rail
- Byrne, R., Panetta, P., Du, H., & Podolski, A. (2018). Determining the Operability Limits of Chemical Herders. *U.S. Department of Interior, Bureau of Safety and Environmental Enforcement*. https://www.bsee.gov/sites/bsee.gov/files/research-reports//1075aa.pdf
- California Department of Fish and Wildlife (CDFW). (2016). Refugio Oil Spill Response Evaluation Report: Summary and Recommendations from the Office of Spill Prevention and Response.

 Office of Spill Prevention and Response.
- Camp, K. M. (2020). From the barrel to the pump: the impact of the COVID-19 pandemic on prices for petroleum products. *U.S. Bureau of Labor Statistics*. https://www.bls.gov/opub/mlr/2020/article/from-the-barrel-to-the-pump.htm
- Canadian Association of Petroleum Producers (CAPP). (2020). Canadian and U.S. Crude Oil Pipelines and Refineries. https://response.restoration.noaa.gov/about/media/what-are-increased-risks-transporting-tar-sands-oil.html
- Coastal Response Research Center (CRRC). (2015). 2015 Oil Observing Tools: A Workshop Report. Coastal Response Research Center. 18. https://scholars.unh.edu/crrc/18
- Coastal Response Research Center (CRRC). (2016). 2016 NRPT: Oil Spill Response Options for the Flower Garden Banks National Marine Sanctuary. *Coastal Response Research Center*. 7.https://scholars.unh.edu/crrc/7
- Coastal Response Research Center (CRRC). (2016). 2016 NRPT: Addressing Public Concerns During Spill Response. *Coastal Response Research Center*. 9. https://scholars.unh.edu/crrc/9
- Coastal Response Research Center (CRRC). (2017). 2017 SCAT (Shoreline Cleanup Assessment Technique) Workshop Report. *Coastal Response Research Center*. 6.https://scholars.unh.edu/crrc/6

- Coastal Response Research Center (CRRC). (2017).2017 DWH Long-Term Data Management Coordination Workshop Report. *Coastal Response Research Center*. 5.https://scholars.unh.edu/crrc/5
- Coastal Response Research Center (CRRC). (2019). Coordinating Recent Advance in Estimating and Measuring Oil Slick Thickness (CAMPRI) Workshop. *Coastal Response Research Center*. https://crrc.unh.edu/campri
- Coastal Response Research Center (CRRC).(2019).Coordination of DWH Long-Term Data Management: The Path Forward Workshop Report. *Coastal Response Research Center*. 21. https://scholars.unh.edu/crrc/21
- Coastal Response Research Center. (2019). LEVERAGING SCIENCE AND ACADEMIC ENGAGEMENT DURING INCIDENTS. Coastal Response Research Center. 25. https://scholars.unh.edu/crrc/25
- Colwell, R., Shepherd, J., Feldman, M., Wilson, C., Shaw, R. & Leinen, M. (2021). Special Issue on the Gulf of Mexico Research Initiative: Ten Years of Oil Spill and Ecosystem Science. *Oceanography* 34 (1). https://www.tos.org/oceanography/issue/volume-34-issue-01
- Council on Environmental Quality (CEQ). (1970). National Oil and Hazardous Materials Pollution Contingency Plan. https://www.govinfo.gov/content/pkg/CFR-2015-title40-vol28/xml/CFR-2015-title40-vol28-part300.xml
- County of Santa Barbara, CA. (2015). 2015 Refugio Oil Spill After-Action Report and Improvement Plan. *Office of Emergency Management*. http://countyofsb.org/ceo/asset.c/3029
- Chulhof, M. and Grifman, P. (2019). Workshop report: Improving oil spill preparedness and response in Santa Barbara, CA. USCSG-TR-01-2019. https://dornsife.usc.edu/assets/sites/291/docs/SB_Oil_Spill_Report_final_8.19.19.pdf
- Damour, M., Church, R., Warren, D., & Horrell, C. (2019). Utilizing 3D Optical and Acoustic Scanning Systems to Investigate Impacts from the Oil Spill on Historic Shipwrecks. Paper presented at the Offshore Technology Conference, Houston, Texas, May 2019. https://doi.org/10.4043/29508-MS
- Deepwater Horizon Natural Resource Damage Assessment Trustees. (2016). Deepwater Horizon oil spill: Final Programmatic Damage Assessment and Restoration Plan and Final Programmatic Environmental Impact Statement. http://www.gulfspillrestoration.noaa.gov/restoration-planning/gulf-plan
- DiPinto, L. (2020). Three-Dimensional Mapping of Dissolved Hydrocarbons and Oil Droplets Using a REMUS-600 Autonomous Underwater Vehicle. *U.S. Department of Interior, Bureau of Safety and Environmental Enforcement*. https://www.bsee.gov/sites/bsee.gov/files/research-reports//1100aa.pdf
- Duran, R., Beron-Vera, F. J., & Olascoaga, M. J. (2018). Extracting quasi-steady Lagrangian transport patterns from the ocean circulation: An application to the Gulf of Mexico. *Scientific Reports*, 8(1), 5218. https://doi.org/10.1038/s41598-018-23121-y

- Elhajj, I., Asmar, D., Saleh, M., & Oueidat, G. (2018). Development of Oil Slick Thickness Sensors. *U.S. Department of Interior, Bureau of Safety and Environmental Enforcement*.. https://bsee_prod.opengov.ibmcloud.com/sites/bsee.gov/files/research-reports//1078aa.pdf
- Elijah E. Cummings Coast Guard Authorization Act of 2020. National Defense Authorization Act for Fiscal Year 2021, no. H.R. 6395, 116. https://www.govinfo.gov/content/pkg/BILLS-116hr6395enr/pdf/BILLS-116hr6395enr.pdf
- Environmental Resources Management (ERM). (2020). Review of May 2020 Catastrophic Tank Failure, HPP-3, Norilsk. *Environmental Resources Management*. https://www.nornickel.com/files/en/media-library/presentation/erm-1a-report-for-nornickel-ett-public-issued-25-11-20-en.pdf
- European Commission. (2019). New guidance on how to consider environment in oil and gas extraction. *European Commission*. https://ec.europa.eu/info/news/new-commission-guidance-how-consider-environment-hydrocarbon-extraction-2019-apr-09 en
- Fahrman, B. P., Huerta, N. J., Crandall, D., & J. E. Moore. (2017). Visualizing Well System Breakdown: Experimental and Numerical Analyses. Paper presented at the 51st U.S. Rock Mechanics/Geomechanics Symposium, San Francisco, California, USA, June 2017. https://onepetro.org/ARMAUSRMS/proceedings-abstract/ARMA17/All-ARMA17/ARMA-2017-0867/124476
- Federal Water Pollution Control Administration (FWPCA). (1968). National Multiagency Oil and Hazardous Materials Contingency Plan. September 1968. NTIS Ascension Number PB-216561.
- Feng, R., Beck, J. R., Hall, D. M., Buyuksagis, A., Ziomek-Moroz, M., & Lvov, S. N. (2017). Effects of CO2 and H2S on Corrosion of Martensitic Steels in Brines at Low Temperature. *Corrosion*, 74(3), 276–287. https://doi.org/10.5006/2406
- Fingas, M. (2013). Review of Oil Spill Herders. *Prince William Sound Regional Citizens' Advisory Council*. https://www.pwsrcac.org/wp-content/uploads/filebase/programs/environmental_monitoring/non-dispersing_response_technologies/Review%20of%20Oil%20Spill%20Herders%20by%20Merv%20Fingas%20-%202013.pdf
- Fingas, M., & Brown, C.E. (2018). A Review of Oil Spill Remote Sensing. *Sensors 18*(1). https://doi.org/10.3390/s18010091
- Frosch, R. A., & National Research Council (U.S.). (1993). Review of the interagency oil pollution research and technology plan: First report of the Committee on Oil Spill Research and Development, Marine Board, Commission on Engineering [and] Technical Systems, National Research Council. *National Academy Press*.
- Garcia, O., Hu, C., Sun, S., & Garcia, D. (2019). System and Algorithm Development to Estimate Oil Thickness and Emulsification. *U.S. Department of Interior, Bureau of Safety and Environmental Enforcement*. https://www.bsee.gov/sites/bsee.gov/files/research-reports//1098aa.pdf
- Garcia Pineda, O., Hu, C., Sun, S., Garcia, D., Cho, J., Graettinger, G., DiPinto, L., & Ramirez, E. (2019). Classification of Oil Spill Thicknesses Using Multispectral UAS And Satellite Remote Sensing for

- Oil Spill Response. IEEE International Geoscience and Remote Sensing Symposium, pp. 5863-5866, 10.1109/IGARSS.2019.8900170.
- Garcia-Pineda, O., Androulidakis, Y., Le Hénaff, M., Kourafalou, V., Hole, L. R., Kang, H., Staples, G., Ramirez, E., & DiPinto, L. (2020). Measuring oil residence time with GPS-drifters, satellites, and Unmanned Aerial Systems (UAS). Marine Pollution Bulletin, 150, 110644. https://doi.org/10.1016/j.marpolbul.2019.110644
- Gollner, M., Oran, E., Hariharan, S.B., Dowling, J., Farahani, H.F., & Rangwala, A. (2019). Efficient remediation of oil spills over water using fire whirls. U.S. Department of Interior, Bureau of Safety and Environmental Enforcement. https://bsee_prod.opengov.ibmcloud.com/sites/bsee.gov/files/research-reports//1094aa.pdf
- Gouveia, M. B., Duran, R., Lorenzzetti, J. A., Assireu, A. T., Toste, R., de F. Assad, L. P., & Gherardi, D. F. M. (2021). Persistent meanders and eddies lead to quasi-steady Lagrangian transport patterns in a weak western boundary current. Scientific Reports, 11(1), 497. https://doi.org/10.1038/s41598-020-79386-9
- Gonzalez, F., Prabhakaran, A., Booth, G. F., & Gantoi, F. M. (2016). Evaluation of Risk Reduction From Tank Car Design and Operations Improvements: An Extended Study. American Society of Mechanical Engineers Digital Collection. https://doi.org/10.1115/JRC2016-5832
- Gonzalez, F., Prabhakaran, A., Booth, G. F., Gantoi, F. M., & Ghosh, A. (2018). Validation of Methodology to Evaluate Risk Reduction in Tank Car Derailments. ASME 2018 Verification and Validation Symposium. https://doi.org/10.1115/vvs2018-9331
- Graettinger, G. (2018). Deepwater Horizon Lessons Learned Studies: Detection of Oil Thickness and Emulsion Mixtures using Remote Sensing Platforms. U.S. Department of Interior, Bureau of Safety and Environmental Enforcement. https://www.bsee.gov/sites/bsee.gov/files/researchreports//1079aa1.pdf
- Gupta, D., Sarker, B., Thadikaran, K., John, V., Maldarelli, C., & John, G. (2015). Sacrificial amphiphiles: Eco-friendly chemical herders as oil spill mitigation chemicals. Science Advances, 1(5), e1400265. https://doi.org/10.1126/sciadv.1400265
- Hall, J. E., Tiliakos, N., Worst, T., Foster, R. B., Pappas, J. M., and R. Long. (2017). HP/HT Sensor for Real-Time Downhole Density Measurement of Wellbore Drilling Mud. Paper presented at the Offshore Technology Conference, Houston, Texas, USA, May 2017. https://doi.org/10.4043/27868-MS
- Hyland, J. R. (1969). National multiagency oil and hazardous materials pollution contingency plan. Federal Water Pollution Control Administration. https://meridian.allenpress.com/iosc/article/1969/1/7/52081/National-Multiagency-Oil-And-Hazardous-Materials
- Karthikeyan, S., Rodriguez-R, L. M., Heritier-Robbins, P., Kim, M., Overholt, W. A., Gaby, J. C., Hatt, J. K., Spain, J. C., Rosselló-Móra, R., Huettel, M., Kostka, J. E., & Konstantinidis, K. T. (2019). "Candidatus Macondimonas diazotrophica", a novel gammaproteobacterial genus dominating

- crude-oil-contaminated coastal sediments. The ISME Journal, 13(8), 2129–2134. https://doi.org/10.1038/s41396-019-0400-5
- Karthikeyan, S., Rodriguez-R, L. M., Heritier-Robbins, P., Hatt, J. K., Huettel, M., Kostka, J. E., & Konstantinidis, K. T. (2020). Genome repository of oil systems: An interactive and searchable database that expands the catalogued diversity of crude oil-associated microbes. Environmental Microbiology, 22(6), 2094-2106. https://doi.org/10.1111/1462-2920.14966
- Katlein, C., et al. (2015). Influence of ice thickness and surface properties on light transmission through Arctic sea ice. J. Geophys. Res. Oceans 120(593).
- Kleindienst, S., Grim, S., Sogin, M., Bracco, A., Crespo-Medina, M., & Joye, S. B. (2016). Diverse, rare microbial taxa responded to the Deepwater Horizon deep-sea hydrocarbon plume. The ISME Journal, 10(2), 400-415. https://doi.org/10.1038/ismej.2015.121
- Krasin, T., Lee, B., Newlin, P., Brennan, K., Nicoll, R., Wilson, C., Noseworthy, N., Chitwood, J., Schroeder, A., Gay, T., Cercone, D., and J. M. Pappas. (2016). A New Subsea Large Load Deployment System. Paper presented at the Offshore Technology Conference, Houston, Texas, USA, May 2016. https://doi.org/10.4043/26904-MS
- Lamie, N., Cooper, D., & Buist, I. (2020). Experiments on a Linear Augmented Fire Boom Configuration to Increase Burn Removal Efficiency and Reduce Emissions of OCS In Situ Crude Oil Burns. U.S. Department of Interior, Bureau of Safety and Environmental Enforcement. https://www.bsee.gov/sites/bsee.gov/files/research-reports//1093aa.pdf
- Latif, B., Kurniawan, A., & Ayubi, I. M. (2018). The Legal Review of Petroleum Spill Case (Pertamina Oil Spill in Kalimantan). Jurnal Magister Hukum Udayana (Udayana Master Law Journal), 7(2). https://doi.org/10.24843/jmhu.2018.v07.i02
- Lindley, R., McCalvin, D. (2016). Blowout Preventer Control System Reliability. U.S. Department of Interior, Bureau of Safety and Environmental Enforcement. https://www.bsee.gov/sites/bsee.gov/files/research-reports//5018aa.pdf
- Louisiana State University. (2011). Characteristics, Behavior, & Response Effectiveness of Spilled Dielectric Insulating Oil in the Marine Environment. U.S. Department of the Interior, Bureau of Ocean Energy Management, Regulation and Enforcement (BOEMRE). https://www.bsee.gov/sites/bsee.gov/files/osrr-oil-spill-response-research/636aa.pdf
- Luketa, A., Blanchat, T., Lord, D., Hogge, J., Cruz-Cabrera, A. & Allen, R. (2019). Pool Fire and Fireball Experiments in Support of the US DOE/DOT/TC Crude Oil Characterization Research Study. U.S. Department of Energy. https://doi.org/10.2172/1557808
- Interagency Coordinating Committee on Oil Pollution Research (ICCOPR). (2015). Oil Pollution Research and Technology Plan. https://www.dco.uscg.mil/Portals/9/CG-5R/ICCOPR/Files/2015-2021%20Research%20and%20Technology%20Plan.pdf?ver=2018-01-05-133442-250
- Interagency Coordinating Committee on Oil Pollution Research (ICCOPR). (2019). FY 2019 First Quarterly ICCOPR Meeting Minutes.

- https://www.dco.uscg.mil/Portals/9/Users/051/63/563/Minutes%20ICCOPR%20FY19%20Q1.pd f
- International Tanker Owners Pollution Federation (ITOPF). (2015). Oil tanker spill statistics 2014.

 International Tanker Owners Pollution Federation.

 https://www.itopf.org/fileadmin/data/Documents/Company_Lit/Oil_Spill_Stats_2014FINALlow res.pdf
- International Tanker Owners Pollution Federation Limited (ITOPF). (2017). From the Torrey Canyon to today: A 50 year retrospective of recovery from the oil spill and interaction with climate-driven fluctuations on Cornish rocky shores. . International Tanker Owners Pollution Federation. https://www.itopf.org/knowledge-resources/documents-guides/from-the-torrey-canyon-to-today-a-50-year-retrospective-of-recovery-from-the-oil-spill-and-interaction-with-climate-driven-fluctuations-on-cornish-rocky-shores-2017/
- International Tanker Owners Pollution Federation (ITOPF). (2019). Oil tanker spill statistics 2019. .

 International Tanker Owners Pollution Federation.

 https://www.itopf.org/fileadmin/data/Documents/Company_Lit/Oil_Spill_Stats_brochure_2020_for_web.pdf
- Manulong, S.M. (2018). Oil Spill Combat Strategy and Lesson Learnt of Balikpapan Spill. *Oil Spill Combat Team Indonesia*. http://www.pcs.gr.jp/doc/esymposium/2018/OSCT_Ms_Stefany_Marcelina_Manulong_ppt_E.p df
- McCleney, A., Supak, K., Manders, J., & Cortes, M. (2018). Determine the Relative Efficiency of Various Surface Chemical Dispersant Delivery Techniques/Systems. *U.S. Department of Interior, Bureau of Safety and Environmental Enforcement*. https://www.bsee.gov/sites/bsee.gov/files/research-reports//1090aa.pdf
- McCourt, J., Potter, S., Buist, I. (2018). Interface Insulation Systems for Enhancing In-situ Burning. *U.S. Department of Interior, Bureau of Safety and Environmental Enforcement*. https://bsee_prod.opengov.ibmcloud.com/sites/bsee.gov/files/research-reports//1095aa.pdf
- McKinney, K., Caplis, J., DeVitis, D., & Van Dyke, K. (2017). EVALUATION OF OLEOPHILIC SKIMMER PERFORMANCE IN DIMINISHING OIL SLICK THICKNESSES. *International Oil Spill Conference Proceedings*, 2017(1), 1366–1381. https://doi.org/10.7901/2169-3358-2017.1.1366
- McKinney, K., DeVitis, D. (2015). ASTM F2709-08 Testing of Skimmer Systems at Ohmsett Facility. *U.S. Department of Interior, Bureau of Safety and Environmental Enforcement*. https://www.bsee.gov/sites/bsee.gov/files/osrr-oil-spill-response-research//1064aa.pdf
- Murphy, E. A., Adewale, B. S., Pham, H. V., Aurell, J., Gullett, B. K., Arsava, K. S., Lamie, N. J., Wurl, M. A., Cisternelli, M. M., Fitzpatrick, M. (2021). Freshwater In-situ Oil Burning. *U.S. Coast Guard Research and Development Center*. https://apps.dtic.mil/sti/pdfs/AD1124052.pdf
- Nam, C., Li, H., Zhang, G., Lutz, L. R., Nazari, B., Colby, R. H., & Chung, T. C. M. (2018). Practical Oil Spill Recovery by a Combination of Polyolefin Absorbent and Mechanical Skimmer. *ACS Sustainable*

- Chemistry & Engineering, 6(9), 12036–12045. https://doi.org/10.1021/acssuschemeng.8b02322
- National Academies of Sciences, Engineering, and Medicine. (2016). Spills of Diluted Bitumen from Pipelines: A Comparative Study of Environmental Fate, Effects, and Response. *The National Academies Press*. https://doi.org/10.17226/21834.
- National Academies of Sciences, Engineering, and Medicine. (2017). Preparing for a Rapid Response to Major Marine Oil Spills: Protecting and Assessing the Health and Well-Being of Communities: Proceedings of a Workshop—in Brief. *The National Academies*Press.https://doi.org/10.17226/24924.
- National Academies of Sciences, Engineering, and Medicine. (2018). The Human Factors of Process Safety and Worker Empowerment in the Offshore Oil Industry: Proceedings of a Workshop. *The National Academies Press*.https://doi.org/10.17226/25047.
- National Academies of Sciences, Engineering, and Medicine (NAS). (2020). The Use of Dispersants in Marine Oil Spill Response. *The National Academies Press*. https://doi.org/10.17226/25161.
- National Commission on the BP Deepwater Horizon Oil Spill and Offshore Drilling. (2011). Deepwater:

 The Gulf oil disaster and the future of offshore drilling. National Commission on the BP

 Deepwater Horizon Oil Spill and Offshore Drilling.

 https://digital.library.unt.edu/ark:/67531/metadc123527/m2/1/high_res_d/DEEPWATER_ReporttothePresident_FINAL.pdf
- National Oceanic and Atmospheric Administration (NOAA). (1997). Open-Water Response Strategies: In-situ Burning. Oil Spill Behavior, Response, Planning. https://response.restoration.noaa.gov/sites/default/files/open-water-response_ISBatPST_1997.pdf
- National Oceanic and Atmospheric Administration (NOAA). (2014). 45 years after the Santa Barbara oil spill, looking at a historic disaster through technology.

 https://response.restoration.noaa.gov/about/media/45-years-after-santa-barbara-oil-spill-looking-historic-disaster-through-technology.html
- National Oceanic and Atmospheric Administration (NOAA). (2017). Largest Oil Spills Affecting U.S. Waters Since 1969. https://response.restoration.noaa.gov/oil-and-chemical-spills/oil-spills/largest-oil-spills-affecting-us-waters-1969.html
- National Oceanic and Atmospheric Administration. (2018a). Incident News: Ex-USS PRINZ EUGEN, Kwajalein Attoll, RMI. https://incidentnews.noaa.gov/incident/9773#!
- National Oceanic and Atmospheric Administration. (2018b). Incident News: Pertamina Pipeline, Balikpapan Bay, Borneo. https://incidentnews.noaa.gov/incident/9701
- National Oceanic and Atmospheric Administration. (2018c). Incident News: Port William Shuyak Island Bunker C Spill. https://incidentnews.noaa.gov/incident/9678#!
- National Oceanic and Atmospheric Administration (NOAA). (2019). Trajectory Analysis Planner (TAP) . 236

- https://response.restoration.noaa.gov/oil-and-chemical-spills/oil-spills/response-tools/trajectory-analysis-planner.html
- National Oceanic and Atmospheric Administration (NOAA). (2020a). Oil Types. https://response.restoration.noaa.gov/oil-and-chemical-spills/oil-spills/oil-types.html
- National Oceanic and Atmospheric Administration (NOAA). (2020b). Updated: NOAA continues to provide remote technical assistance in Mauritius Oil Spill Response. https://response.restoration.noaa.gov/updated-noaa-continues-provide-remote-technical-assistance-mauritius-oil-spill-response
- National Oceanic and Atmospheric Administration (NOAA). (2020). NOAA to assist with oil spill in Mauritius. https://response.restoration.noaa.gov/updated-noaa-continues-provide-remote-technical-assistance-mauritius-oil-spill-response
- National Oceanic and Atmospheric Administration (NOAA). (2020). Oil Spills. https://www.noaa.gov/education/resource-collections/ocean-coasts/oil-spills
- National Oceanic and Atmospheric Administration (NOAA). (2020). What are the increased risks from transporting tar sands oil?https://response.restoration.noaa.gov/about/media/what-are-increased-risks-transporting-tar-sands-oil.html
- National Oceanic and Atmospheric Administration (NOAA). (n.d.). What is an ROV? https://oceanexplorer.noaa.gov/facts/rov.html
- National Petroleum Council. (2015). Arctic Potential: Realizing the Promise of U.S. Arctic Oil and Gas Resources. U.S. Department of Energy. https://www.npcarcticreport.org/
- National Petroleum Council. (2019). Supplemental Assessment to the 2015 Report Arctic Potential: Realizing the Promise of U.S. Arctic Oil and Gas Resources. *U.S. Department of Energy*. https://www.npcarcticreport.org/pdf/2019-Arctic SA-LoRes.pdf
- National Research Council Marine Board. 1994. Review of the Interagency Oil Pollution Research and Technology Plan: Final Report on the Committee on Oil Spill Research and Development.

 Prepared by the National Academy Press, Washington D.C. Marine Board, Commission on Engineering and Technical Systems, National Research Council. 8 pp. Available from: http://www.uscg.mil/iccopr/files/Marine Board Review-Final Report-1994.pdf
- National Research Council. (2014). Opportunities for the Gulf Research Program: Middle-Skilled Workforce Needs: Summary of a Workshop. *The National Academies Press.* https://doi.org/10.17226/18980.
- National Research Council. (2015). Opportunities for the Gulf Research Program: Community Resilience and Health: Summary of a Workshop. *The National Academies Press.* https://doi.org/10.17226/21691.
- National Research Council. (2015). Opportunities for the Gulf Research Program: Monitoring Ecosystem Restoration and Deep Water Environments: Summary of a Workshop. *The National Academies*

- Press. https://doi.org/10.17226/21673.
- National Transportation Safety Board (NTSB). (2015a). Collision between Bulk Carrier Summer Wind and the Miss Susan Tow, Houston Ship Channel, Lower Galveston Bay, Texas, March 22, 2014. Marine Accident Report NTSB/MAR-15/01. https://maritimesafetyinnovationlab.org/wp-content/uploads/2016/09/mar1501.pdf
- National Transportation Safety Board (NTSB). (2015b). Sinking of Towing Vessel Nalani. Marine Accident Brief. https://www.ntsb.gov/investigations/AccidentReports/Reports/MAB1517.pdf
- National Transportation Safety Board (NTSB). (2016). Flooding and Sinking of Fishing Vessel Alaska Juris. Marine Accident Brief. https://www.ntsb.gov/investigations/AccidentReports/Reports/MAB1726.pdf
- National Transportation Safety Board (NTSB). (2017). Explosion and Fire aboard Articulated Tug and Barge Buster Bouchard/B. No. 255. Marine Accident Brief. https://www.offshoreblue.com/assets/safe/notes/buster-bouchard.pdf
- National Transportation Safety Board (NTSB). (2018a). Preliminary report: Hazardous materials accident performance of DOT-117R tank cars.

 https://www.ntsb.gov/investigations/AccidentReports/Reports/HMD18LR002-preliminary-report.pdf
- National Transportation Safety Board (NTSB). (2018b). Pipeline Accident Brief: TransCanada Corporation Pipeline (Keystone Pipeline) Rupture Amherst, South Dakota. https://www.ntsb.gov/investigations/AccidentReports/Reports/PAB1801.pdf
- National Transportation Safety Committee. (2019). Maine Accident Investigation Report, Pipeline Damage and Crude Oil Pollution in Balikpapan Bay. *Republic of Indonesia*. http://knkt.dephub.go.id/knkt/ntsc_maritime/Laut/2018/FINAL%20KNKT-18-03-09-03%20Ever%20Judger%20%5BEN%5D.pdf
- Naval Sea System Command (NAVSEA). (2018). Joint U.S. Navy/Army Team Removes Oil from Sunken WWII Ship. *U.S. Department of Defense*. https://www.navsea.navy.mil/Media/News/Article/1680680/joint-us-navyarmy-team-removes-oil-from-sunken-wwii-ship/
- Navigation and Navigable Waters. (2016). 33 CFR, Title 33. https://www.govinfo.gov/app/details/CFR-2016-title33-vol2/CFR-2016-title33-vol2-chapl
- Nestleroth, B., Simek, J. (2016). Improve and Develop ILI Tools to Locate, Size, and Quantify Complex/Interacting Metal Loss Features and Dents. *U.S. Department of Transportation, Pipeline and Hazardous Materials Safety Administration.*https://primis.phmsa.dot.gov/matrix/PrjHome.rdm?prj=498
- Nornickel. (2020a). Clean-Up Progress Update on the Accident. https://www.nornickel.com/news-and-media/press-releases-and-news/updates-on-the-clean-up-operation-following-diesel-spill-in-norilsk/

- Nornickel. (2020b). Update on the clean-up following the accident at a fuel storage of Norilsk Nickel. https://www.nornickel.com/upload/iblock/fae/Norilsk-Nickel_HPP3-accident-update-as-of-October-7th.pdf
- Nuka Research and Planning Group. (2010). OIL SPILL PREVENTION and RESPONSE IN THE U.S. ARCTIC OCEAN. *U.S. Arctic Program, Pew Environmental Group*. https://www.pewtrusts.org/~/media/legacy/oceans_north_legacy/page_attachments/oil-spill-prevention.pdf
- Nuka Research and Planning Group. (2018). Ensuring Food Safety Following and Oil Spill in Alaska. *Prince William Sound Oil Spill Recovery Institute*. http://www.pws-osri.org/wp-content/uploads/2018/09/Nuka-Food-Safety-web-brief-project-description.pdf
- Oil Pollution Act of 1990, 33 U.S.C. Chapter 40 Subchapter IV 2761 (1990). https://www.congress.gov/bill/101st-congress/house-bill/01465
- Owens Coastal Consultants. (2017). Buried Oil Detection by Canines in Northern Prince William Sound (K9-SCAT). *Prince William Sound Oil Spill Recovery Institute*. http://www.pws-osri.org/wp-content/uploads/2017/09/17-10-03-Owens-K9.compressed.pdf
- Pacific States/British Columbia Oil Spill Task Force. (2016). Annual Report. https://oilspilltaskforce.org/wp-content/uploads/2013/12/VEDA-REPORT-2016Draft-Final-lowres.pdf
- Panetta, P., Bland, L., Winfield, K., & McElhone, D. (2013). Assessment of Dispersant Effectiveness
 Using Ultrasound to Measure Oil Droplet Particle Size Distributions. *U.S. Department of Interior, Bureau of Safety and Environmental Enforcement*.

 https://bsee_prod.opengov.ibmcloud.com/sites/bsee.gov/files/osrr-oil-spill-response-research//697aa.pdf
- Panetta, P., Jerding, J., Podolski, A., Du, H., & Byrne, R. (2018). Crude Oil Viscosity Research and Dispersant Effectiveness Measurements. *U.S. Department of Interior, Bureau of Safety and Environmental Enforcement*. https://bsee_prod.opengov.ibmcloud.com/sites/bsee.gov/files/research-reports//1073aa.pdf
- Pees, S. T. (2004). Oil History: The Drake Chapters. Retrieved from http://petroleumhistory.org/OilHistory/pages/drake/drake.html
- Pipeline and Hazardous Materials Safety Administration (PHMSA). (2020). Data and Statistics Overview. *U.S. Department of Transportation*. https://www.phmsa.dot.gov/data-and-statistics/pipeline/data-and-statistics-overview
- Pine, J. C. (June 2006). Hurricane Katrina and oil spills: Impact on coastal and ocean environments. *Oceanography, 19*(2), 37-39. http://libres.uncg.edu/ir/asu/f/Pine_John_2006_Hurricane_Katrina.pdf
- Pipeline and Hazardous Materials Safety Administration (PHMSA). (2017). Failure Investigation Report:

 Material Failure Mechanical Damage from Original Construction TC Oil Pipeline Operations,

- Inc. *U.S. Department of Transportation*. https://www.phmsa.dot.gov/sites/phmsa.dot.gov/files/docs/regulatory-compliance/pipeline/accident-investigation-division/70261/failure-investigation-report-tc-oil-nd-11162017.pdf
- Pipeline and Hazardous Materials Safety Administration (PHMSA). (2020). Incident statistics. *U.S. Department of Transportation.* https://www.phmsa.dot.gov/hazmat-program-management-data-and-statistics/data-operations/incident-statistics
- Ramseur, J. L. (2012). Oil spills in U.S. coastal waters: Background and governance. *Congressional Research Service*. https://digital.library.unt.edu/ark:/67531/metadc84066/m1/1/high_res_d/RL33705_2012Jan11 .pdf
- Ramseur, J. L. (2017). Oil spills: Background and governance. *Congressional Research Service*. https://fas.org/sgp/crs/misc/RL33705.pdf
- Refugio Beach Oil Spill Trustees. (2021). Refugio Beach Oil Spill Final Damage Assessment and Restoration Plan/Environmental Assessment. Prepared by the California Department of Fish and Wildlife, California State Lands Commission, California Department of Parks and Recreation, Regents of the University of California, U.S. Department of the Interior, U.S. Fish and Wildlife Service, and National Oceanic and Atmospheric Administration. https://nrm.dfg.ca.gov/FileHandler.ashx?DocumentID=193144&inline
- Rose, K. K., Bauer, J. R., & Mark-Moser, M. (2020). A systematic, science-driven approach for predicting subsurface properties. *Interpretation*, 8(1), T167–T181. https://doi.org/10.1190/int-2019-0019.1
- San Joaquin Valley Geology.(n.d). A lake of oil from the well. Retrieved from: http://www.sjvgeology.org/history/lakeview.html#gallery
- Seveso, D., Louis, Y.D., Montano, S., et al. (2021). The Mauritius Oil Spill: What's Next?. Pollutants, 1, 18–28. https://doi.org/10.3390/pollutants1010003
- Shaffer, F., Savaş, Ö., Lee, K., & de Vera, G. (2015). Determining the discharge rate from a submerged oil leak jet using ROV video. *Flow Measurement and Instrumentation*, 43, 34–46. https://doi.org/10.1016/j.flowmeasinst.2014.12.006
- SINTEF. (n.d.) Oil Spill Response From basic theory to applied technology. *SINTEF*. https://www.sintef.no/globalassets/project/futuresponse/pdf/posters/oil-spill-response.pdf
- Southwest Research Institute (SwRI). (2020). Assessment of Innovative Sorbents. *U.S. Department of Interior, Bureau of Safety and Environmental Enforcement*. https://www.bsee.gov/sites/bsee.gov/files/osrr-oil-spill-response-research/oil-spill-response/1118aa.pdf

- Spies, R. B., Mukhtasor, M., & Burns, K. A. (2017). The Montara Oil Spill: A 2009 Well Blowout in the Timor Sea. *Archives of Environmental Contamination and Toxicology, 73*(1), 55–62. https://doi.org/10.1007/s00244-016-0356-7
- State of New Jersey. (2020). Governor Murphy Announces \$250 Million Total Investment in State-of-the-Art Manufacturing Facility to Build Wind Turbine Components to Serve Entire U.S. Offshore Wind Industry. (nj.gov).
- Sundaravadivelu, D., Suidan, M. T., Venosa, A. D., Rosales, P. I., Campo-Moreno, P., & Conmy, R. N. (2016). Development of a testing protocol for oil solidifier effectiveness evaluation. *Clean Technologies and Environmental Policy, 18*(4), 1141–1150. https://doi.org/10.1007/s10098-016-1107-1
- Sundaravadivelu, D., Suidan, M. T., Venosa, A. D., & Rosales, P. I. (2016). Characterization of solidifiers used for oil spill remediation. *Chemosphere*, *144*, 1490–1497. https://doi.org/10.1016/j.chemosphere.2015.10.030
- Tactical Electronics. (2019). Feasibility Study: Developing Integrated Herder Delivery and Ignitation Systems. *Prince William Sound Oil Spill Recovery Institute*. http://www.pws-osri.org/wp-content/uploads/2019/10/HerderBurner-final-report.pdf
- The Arctic Oil Spill Response Technology Joint Industry Programme (JIP). (2017). Arctic oil spill response technology Joint Industry Programme synthesis report. Arctic Response Technology Oil Spill Preparedness. http://www.arcticresponsetechnology.org/wp-content/uploads/2017/09/synthesis-report-final-report-to-the-iogp-arctic-oil-spill-response-technology-joint-industry-programme-1.pdf
- The oil spill problem: First report of the president's panel on oil spills. (1969). U.S. Executive Office of the President, Office of Science & Technology. https://www.govinfo.gov/content/pkg/CZIC-gc1080-u52-1969/html/CZIC-gc1080-u52-1969.htm
- Tost, B., Rose, K., Aminzadeh, F., Ante, M. A., Huerta, N. (2016). Kick Detection at the Bit: Early Detection via Low Cost Monitoring. *U.S. Department of Energy, National Energy Technology Laboratory.* 10.18141/1430503.
- Tost, Brian Christopher, Rose, Kelly, Carney, Janine, Aminzadeh, Fred, and Anuj Suhag. (2020). Early Kick Detection from Downhole Measurements: A Novel Method for Reducing the Frequency and Magnitude of Loss-of-Well-Control Events. Paper presented at the Offshore Technology Conference, Houston, Texas, USA, May 2020. https://doi.org/10.4043/30831-MS
- Transportation Policy Research Center. (2014). Analysis of Effects on Port Operations from March 22 Incident in Houston Ship Channel. *Texas A&M Transportation Institute*. https://static.tti.tamu.edu/tti.tamu.edu/documents/PRC-14-31-F.pdf
- Transportation Research Board and National Research Council. (2013). TRB special report 311: Effects of diluted bitumen on crude oil transmission pipelines. *The National Academies Press*. https://doi.org/10.17226/18381.

- Transportation Research Board and National Research Council (NRC). (2014). Responding to Oil Spills in the U.S. Arctic Marine Environment. *The National Academies Press*. https://doi.org/10.17226/18625.
- Tuttle, S., Hinnant, K., Leogel, T., Fisher, B., Tuesta, A., Weismiller, M. (2017). DEVELOPMENT OF A LOW-EMISSION SPRAY COMBUSTOR FOR EMULSIFIED CRUDE OIL. NAVY TECHNOLOGY CENTER FOR SAFETY AND SURVIVABILITY. U.S. Department of Interior, Bureau of Safety and Environmental Enforcement. https://bsee_prod.opengov.ibmcloud.com/sites/bsee.gov/files/researchreports//1106aa.pdf
- U.S. Coast Guard (USCG). (2012). Improvements to Reduce Human Error and Near Miss Incidents: 2012 Report to Congress, May 7, 2012. 74 pp. Pub. L. 111-281, title VII Oil Pollution Prevention, § 703 Improvements to reduce human error and near miss incidents.
- U.S. Coast Guard (USCG). (2017). Coast Guard responds to barge fire near Port Aransas, Texas. *U.S. Department of Homeland Security*. https://media.defense.gov/2018/Jul/13/2001942165/-1/-1/0/BOUCHARD%20255%20INITIAL%20NEWS%20RELEASES.PDF
- U.S. Coast Guard (USCG) Research and Development Center. (2017). Arctic Technology Evaluation 2017. *U.S. Department of Homeland Security*. https://www.dcms.uscg.mil/Portals/10/CG-9/RDTE/RDTE%20PDFs/ATE17%20Pub Final.pdf?ver=2017-07-24-160942-423
- U.S. Coast Guard (USCG) Research and Development Center. (2019). Mitigation of Oil Moving Along the Waterway Bottom. *U.S. Department of Homeland Security*. https://apps.dtic.mil/sti/pdfs/AD1086872.pdf
- U.S. Coast Guard (USCG). (2019). Port Williams Shuyak Island Spill: USCG Lessons Learned. *U.S. Department of Homeland Security.*https://alaskarrt.org/PublicFiles/6_PortWilliams_ShuyakIsland_AAR.pdf
- U.S. Department of Energy (USDOE). (2015). Quadrennial Technology Review An Assessment of Energy Technologies and Research.

 Opportunities.https://www.energy.gov/sites/prod/files/2016/04/f30/QTR2015-7F-Offshore-Safety-and-Spill-Prevention.pdf
- U.S. Department of Energy. (n.d.). Office of Fossil Energy and Carbon Management. https://www.energy.gov/fecm/office-fossil-energy-and-carbon-management
- U.S. Department of the Interior. (2021). Budget Justifications and Performance Information Fiscal Year 2022, Natural Resource Damage Assessment and Restoration Program. https://www.doi.gov/sites/doi.gov/files/nrda-2022-greenbook.pdf
- U.S. Department of Transportation (USDOT). (2018). Pipeline Research and Development (R&D) Forum: Event Summary Report. https://primis.phmsa.dot.gov/rd/mtgs/091118/2018%20R&D%20Forum%20Summary%20Report.pdf
- U.S. Energy Information Agency (EIA). (2016). Lower 48 shale plays. Retrieved from:

- https://www.eia.gov/maps/images/shale gas lower48.pdf
- U.S. Energy Information Administration (EIA). (2019). Canada. *U.S. Department of Energy*. https://www.eia.gov/international/analysis/country/CAN
- U.S. Energy Information Administration (EIA). (2019). France. *U.S. Department of Energy*. https://www.eia.gov/international/overview/country/FRA
- U.S. Energy Information Agency (EIA). (2020a). April 2020 monthly energy review. *U.S. Department of Energy*. https://www.eia.gov/totalenergy/data/monthly/archive/00352004.pdf
- U.S. Energy Information Agency (EIA). (2020b). September 2020 monthly energy review. *U.S. Department of Energy*. https://www.eia.gov/totalenergy/data/monthly/archive/00352009.pdf
- U.S. Energy Information Administration (EIA). (2020c). Petroleum and other liquids: Total crude oil by rail. *U.S. Department of Energy*. https://www.eia.gov/dnav/pet/hist/LeafHandler.ashx?n=PET&s=ESM_EPCO_RAIL_ZAMN-ZAMN_MBBL&f=M
- U.S. Energy Information Administration (EIA). (2020d). Refinery capacity report. *U.S. Department of Energy*. https://www.eia.gov/petroleum/refinerycapacity/refcap20.pdf
- U.S. Energy Information Agency (EIA). (2020e). Renewable Energy Explained. *U.S. Department of Energy*. https://www.eia.gov/energyexplained/renewable-sources/
- U.S. Energy Information Agency (EIA). (2020f). U.S. renewable energy consumption surpasses coal for the first time in over 130 years. *U.S. Department of Energy*. https://www.eia.gov/todayinenergy/detail.php?id=43895
- U.S. Energy Information Administration (EIA). (2020). Hurricane Laura shut in more Gulf of Mexico crude oil production than any storm since 2008. *U.S. Department of Energy*.. https://www.eia.gov/todayinenergy/detail.php?id=45376
- U.S. Energy Information Administration (EIA). (2020). Oil and petroleum products explained: Offshore drilling. *U.S. Department of Energy*.. https://www.eia.gov/energyexplained/oil-and-petroleum-products/offshore-oil-and-gas-in-depth.php
- U.S. Energy Information Administration (EIA). (2021). EIA Annual Energy Outlook 2021. U.S. Department of Energy (USDOE). https://www.eia.gov/pressroom/presentations/AEO2021 Release Presentation.pdf
- U.S. Environmental Protection Agency (EPA). (2016). Sorbents. *U.S. Department of the Interior*. https://19january2017snapshot.epa.gov/emergency-response/sorbents_.html
- U.S. Environmental Protection Agency (USEPA). (2019). Fiscal Year 2019 Justification of Appropriation Estimates for the Committee on Appropriations Inland Oil Spill Programs [EPA-190-R-18-001].https://www.epa.gov/sites/production/files/2018-03/documents/fy19-cj-09-oil-spill.pdf

- U.S. Environmental Protection Agency (EPA). (2020a). Skimmers. *U.S. Department of the Interior.* https://www.epa.gov/emergency-response/skimmers
- U.S. Environmental Protection Agency (EPA). (2020b). Gelling Agents. *U.S. Department of the Interior*. https://www.epa.gov/emergency-response/gelling-agents
- U.S. Environmental Protection Agency (EPA). (2020c). Dispersing Agents. *U.S. Department of the Interior.* https://www.epa.gov/emergency-response/dispersing-agents
- U.S. Environmental Protection Agency (EPA). (2020d). Booms. *U.S. Department of the Interior*. https://www.epa.gov/emergency-response/booms
- U.S. Geological Survey. (n.d.). What is remote sensing and what is it used for? *Mapping, Remote Sensing, and Geospatial Data*. https://www.usgs.gov/faqs/what-remote-sensing-and-what-it-used?qt-news_science_products=0#qt-news_science_products
- U.S. Naval Research Laboratory. (2019). Estimating Oil Slick Thickness with LiDAR Remote Sensing Technology. *U.S. Department of Interior, Bureau of Safety and Environmental Enforcement*. https://www.bsee.gov/sites/bsee.gov/files/research-reports//1091aa.pdf
- Vanhaverbeke, M. (2012). Oil and hazardous materials spill response technology development, strategic plan. *U.S. Coast Guard Research and Development Center*. https://apps.dtic.mil/sti/pdfs/ADA562029.pdf
- Wang, B., Socolofsky, S. A., Breier, J. A., & Seewald, J. S. (2016). Observations of bubbles in natural seep flares at MC 118 and GC 600 using in situ quantitative imaging. *Journal of Geophysical Research:*Oceans, 121(4), 2203–2230. https://doi.org/10.1002/2015jc011452
- Whaling, M. (2018). Too much to lose: Offshore drilling & hurricanes in the southeast. *Southern Environmental Law Center*.

 https://www.southernenvironment.org/uploads/publications/SELC_Hurricane_Report_F.pdf
- Wilkinson, J., Beegle-Krause, C., Evers, K.-U., Hughes, N., Lewis, A., Reed, M., & Wadhams, P. (2017). Oil spill response capabilities and technologies for ice-covered Arctic marine waters: A review of recent developments and established practices. *Ambio*, *46*(S3), 423–441. https://doi.org/10.1007/s13280-017-0958-y
- Woods Hole Oceanographic Institute (WHOI). (n.d.). Underwater Vehicles. https://www.whoi.edu/know-your-ocean/ocean-topics/tools-technology/underwater-vehicles/
- Ye, X., Chen, B., Lee, K., Storesund, R., Zhang, B. (2020). An integrated offshore oil spill response decision making approach by human factor analysis and fuzzy preference evaluation. *Environmental Pollution.* 262 (114294). https://doi.org/10.1016/j.envpol.2020.114294
- Young, B., Olson, R., & O'Brian, J. (2017). Final Report for Phase II of the Comprehensive Study to Understand Longitudinal ERW Seam Failures. *U.S. Department of Transportation, Pipeline and Hazardous Materials Safety Administration*. https://primis.phmsa.dot.gov/matrix/PrjHome.rdm?prj=390

APPENDICES

- A. Numbered List of Standing Research Areas (SRAs)
- B. List of Research Priorities (Raw Data) and Sources 2021 Database
- C. Survey Technical Report
- D. Potential Impacts to Spill Response Options