
APPENDIX B:

ENVIRONMENTAL ASSESSMENT POINT ARGUELLO UNIT WELL CONDUCTORS REMOVAL



Environmental Assessment

Point Arguello Unit Well Conductors Removal

Freeport-McMoRan Oil & Gas, LLC

Point Arguello Unit

Offshore Santa Barbara County, California

Bureau of Safety and Environmental Enforcement



Platform Harvest

July 2020

On October 1, 2011, the Bureau of Ocean Energy Management, Regulation and Enforcement (formerly the Minerals Management Service) was reorganized into two new bureaus: Bureau of Ocean Energy Management (BOEM) and the Bureau of Safety and Environmental Enforcement (BSEE). BSEE is the approving bureau for the project analyzed in this National Environmental Policy Act (NEPA) document. BOEM provided NEPA support by developing this Environmental Assessment (EA) including, for each resource, the impacting factors, impact discussions, cumulative impact discussions, conclusions and mitigations.

B-4

i

Environmental Assessment July 2020

Proposed Action: The Bureau of Safety and Environmental Enforcement (BSEE) review and approval of Freeport-McMoRan Oil & Gas LLC's proposal to remove well conductors and casings on the Point Arguello Unit Platforms Hermosa, Harvest and Hidalgo, offshore Santa Barbara County, California.

Operator: Freeport-McMoRan Oil & Gas, LLC (hereafter Freeport)

Area: Federal Leases OCS-P 0315, OCS-P 0316, OCS-P 0450 and OCS-P 0451, Point Arguello Unit, offshore Santa Barbara County, California

Responsible Agency: Bureau of Safety and Environmental Enforcement, Pacific OCS Region

Abstract: The Bureau of Safety and Environmental Enforcement (BSEE) proposed action is to approve Freeport's removal of 62 well conductors at three Point Arguello Unit offshore oil and gas platforms. The well conductors to be removed per platform are Hidalgo (14), Harvest (19) and Hermosa (29). Removal would occur in two phases: 1. Initial Conductor Casing Cutting/Proving; and, 2. Conductor Casing Extraction. Total duration expected for Phase 1 is 78 days and Phase 2 is expected to require 130 days for a total project duration of 167 days. Phase 1 will utilize high-pressure abrasive cutting methods for the initial cuts. This involves the pumping of abrasive fluids that contain a mixture of seawater and abrasive materials to cut through the conductor piping and other casing strings that are present. Per BSEE requirements, initial cuts will be made approximately 15 feet (ft) below the mudline. Phase 2 includes the pulling of the severed conductor casings and further cutting of segments to allow loading and transportation to shore on regularly scheduled vessels that will transport the cut pipe segments for loading onto trucks and transport to an onshore scrap recycling facility. The rest of the platforms, including jacket and decks, will remain in place until this conductor removal project is complete and BSEE approves a forthcoming decommissioning platform removal application.

The conductor removal activities are expected to commence during 2021. The Bureau of Ocean Energy Management (BOEM) on behalf of BSEE examined the following environmental resources in this Environmental Assessment (EA): Air Quality, Water Quality, Benthic Resources, Marine and Coastal Birds, Fishes and Essential Fish Habitat, Marine Mammals and Sea Turtles, and Commercial Fishing. The primary potential impacting agents included in this analysis are: air emissions, seafloor impacts, discharges, noise, lighting, and marine vessel traffic. Projects and activities considered in the cumulative analysis include offshore energy projects, marine shipping and tankering, greenhouse gas emissions, commercial fishing, marine protected areas, and point source and nonpoint source discharges. No significant impacts are anticipated as a result of the proposed action.

Related Environmental Documents:

- U.S. DOI, Bureau of Land Management. 1980. Final Environmental Impact Statement for Proposed 1981 Outer Continental Shelf Oil and Gas Lease Sale Offshore Central and Northern California, OCS Lease Sale No. 53.
- U.S. DOI, Minerals Management Service. 1984. Point Arguello Field and Gaviota Processing Facility Area Study and Chevron/Texaco Development Plans EIR/EI Final Report.
- U.S. DOI, Minerals Management Service. 2003. OCS Environmental Assessment: Revisions to the Point Arguello Field Development and Production Plans to include development of the eastern half of Lease OCS-P 0451.
- U.S. DOI, Bureau of Ocean Energy Management (BOEM). 2013. Revisions to the Platform Hidalgo Development and Production Plan to Include Development of the Western Half of the Northwest Quarter of Lease OCS-P 0450.

In addition to the project description (Freeport-McMoRan, 2019), Freeport submitted supplemental technical and environmental information including proposed methodology for removing the well conductors, environmental protection measures and other additional regulatory and permitting information regarding the Point Arguello Unit facilities that were utilized for this analysis.

Environmental Assessment Cost: \$38.021.76

The EA is available:

On the Web: https://www.boem.gov/environment/environmental-

assessment/pacific-ocs-region-nepa-activities

By Mail: Bureau of Ocean Energy Management

Pacific OCS Region

Attn: Point Arguello Unit Well Conductor Removal

Project EA (2020) c/o Mr. John Sanchez

760 Paseo Camarillo, Suite 102 Camarillo, CA 93010-6064

By Phone: 805-384-6373

For further information contact:

Bruce H. Hesson

Regional Supervisor, Office of Field Operations Bureau of Safety and Environmental Enforcement 760 Paseo Camarillo, Camarillo, CA 93010-6064

Phone: 805.384.6373

e-mail: <u>Bruce.Hesson@bsee.gov</u>

iii

TABLE OF CONTENTS

1.0	INTRODUCTION	1
1.1	The Proposed Action	1
1.2	Purpose and Need	1
1.3	Decisions to be made by BSEE and Other Agencies	2
1.4	Description of the Proposed Project	2
1	.4.1 Background Information and Description of Existing Facilities	2
1	.4.2 Project Description	3
1.5	Environmental Resources Considered	5
1.6	Projects and Activities Considered in the Cumulative Analysis	7
1.7	Mitigations Included in the Analysis	10
2.0	DESCRIPTION OF THE AFFECTED ENVIRONMENT AND IMPACT ANALYSIS	14
2	.1. Oil Spills	14
2	.2 Air Quality	14
2	.3 Water Quality	19
2	.4 Benthic Resources	22
2	.5 Fishes and Essential Habitat	25
2	.6 Marine Mammals and Sea Turtles	26
2	.7 Coastal and Marine Birds	30
2	.8 Commercial Fishing	35
2	.9 Environmental Justice	
3.0	ALTERNATIVES TO THE PROPOSED PROJECT	
3.1	No Action Alternative	
4.0	CONSULTATION, COORDINATION and COMMUNICATION	
5.0	LIST OF PREPARERS	
<i>c</i> 0	DEFEDENCES	20

iv

List of Tables and Figures

Figure 1. Location of Point Arguello Field facilities	3
Table 1.4. Number of well conductors to be removed	
Figure 2. Well conductor casing illustration	4
Figure 3. Offshore well conductors	4
Table 1.7.1 Environmental Protection Measures	11
Table 2.2.1. Point Arguello Conductor Removal Project Emissions	16
Table 2.3.1. Key Water Quality Parameters for the Southern California Bight	21
Table 2.3.2. Maximum Annual Allowable Produced Water Discharges	22
Table 2.6.1. Protected marine mammal and sea turtle species	
Table 2.7.1. Special-Status Marine and Coastal Birds Within or Near the Project Area	34

Appendix A - Air Emission Estimates

Appendix B - Point Arguello Unit Facilities

Appendix C - National Marine Fisheries Service Letter of Concurrence

List of Acronyms

APM: Applications for Permit to Modify BOEM: Bureau of Ocean Energy Management

BSEE: Bureau of Safety and Environmental Enforcement

CAMP: California Monitoring Program CEQ: Council of Environmental Quality

EA: Environmental Assessment EFH: Essential Fish Habitat

EIS: Environmental Impact Statement

ESA: Endangered Species Act FWS: U.S. Fish and Wildlife Service GHG: Greenhouse Gas Emissions

IHA: Incidental Harrassment Authorization

MBTA: Migratory Bird Treat Act MMPA: Marine Mammal Protection Act MMS: Minerals Management Service

MMTCO2e: Million Metric Tonne of CO2 equivalent

MPA: Marine Protected Area

MSRC: Marine Spill Response Corporation NEPA: National Environmental Policy Act NMFS: National Marine Fisheries Service

NPDES: National Pollutant Discharge Elimination System

OCS: Outer Continental Shelf

OCSLA: Outer Continental Shelf Lands Act OSRO: On-site Spill Response Organization

PM: Particulate Matter POLA: Port of Los Angeles POLB: Port of Long Beach PTO: Permits to Operate

SBCAPCD: Santa Barbara County Air Pollution Control District SCCWRP: Southern California Coastal Water Research Project

VTSS: Vessel Traffic Seperation Scheme

1.0 INTRODUCTION

1.1 The Proposed Action

The Bureau of Safety and Environmental Enforcement's (BSEE) Pacific Office has received project technical and environmental information from Freeport-McMoRan Oil & Gas, LLC. (Freeport) in support of Applications for Permit to Modify (APMs) (30 CFR Part 250.1723) to initiate the removal of well conductors from the three Point Arguello platforms, Hermosa, Harvest and Hidalgo. Once this project is completed, further decommissioning will proceed at a later date, including removal of the platforms and all the associated infrastructure, including, the remaining conductors, topsides, jacket structures and pipelines. That project is much bigger and long-term and will be assessed under the National Environmental Policy Act (NEPA) and BSEE regulations when Freeport is ready to submit "applications to remove a platform" and "pipeline following submittal of a decommissioning application" (30 CFR 250.1727 and 30 CFR 250.1751, respectively) with the associated environmental information to BSEE. The Point Arguello facilities are located on the outer continental shelf (OCS) of the Santa Barbara Channel in the Southern California Planning area (Figure 1).

Freeport is proposing to remove 62 well conductors on the Point Arguello facilities: Hidalgo (14), Harvest (19) and Hermosa (29). Removal would occur in two phases: 1. Initial Conductor Casing Cutting/Proving, and 2. Conductor Casing Extraction. Total duration expected for Phase 1 is 78 days and Phase 2 is expected to require 130 days for a total project duration of 167 days. Prior to removing the conductors, all wells need to be permanently abandoned. This entails cutting and pulling inner casings and mechanical plugs plugging with cement and testing to ensure the plugs meet BSEE regulations. This process was permitted by BSEE and completed before the APMs for conductor removal are submitted.

1.2 Purpose and Need

The BSEE need for the proposed action is to ensure the technically safe and environmentally sound removal of the Point Arguello facilities that are now at the end of their economic life. The decommissioning and removal of the facilities shall follow requirements in the Outer Continental Shelf Lands Act (OCSLA), the National Environmental Policy Act (NEPA) and the regulatory requirements pursuant to BSEE under 30 CFR Part 250.1703.

The purpose for this specific project is to enable the removal of the conductors, which will initiate this first step toward permanent decommissioning of the facilities.

BSEE's action is the approval of the APMs and is addressed in this Environmental Assessment (EA). This assessment accounts for the potential range of impacting factors associated with the proposed activities and the environmental resources and socio-economic considerations that may be affected by them.

1.3 Decisions to be made by BSEE and Other Agencies

Bureau of Safety and Environmental Enforcement (BSEE). BSEE must decide whether the project is technically and environmentally sound, including mitigation measures submitted by Freeport as part of their project commitments, and any additional environmental mitigations recommended by the Bureau of Ocean Energy Management (BOEM) during the NEPA analysis for this project. Upon the findings provided by the environmental analysis of the proposed activities, BSEE will decide on the approval of the APMs for removal of the well conductors on the Point Arguello facilities in a technically safe and environmentally sound manner.

National Marine Fisheries Service (NMFS). BOEM has prepared a biological evaluation and determined that the proposed activities are not likely to adversely affect threatened and endangered species. NMFS must decide whether to concur on the potential effects of the project on endangered or threatened species of marine mammals and sea turtles under the Endangered Species Act (ESA) with this determination. NMFS must also decide whether the proposed project would have an effect on Essential Fish Habitat (EFH). In addition, the applicant must determine the need for an Incidental Harassment Authorization (IHA), which allows the incidental take of marine mammals during the specified activities. If the applicant determines the need for an IHA, they must apply to NMFS who will affirm or deny the IHA application.

<u>Santa Barbara County Air Pollution Control District (SBCAPCD)</u>. The SBAPCD shall determine, in collaboration with Freeport, any permitting requirements for the project, including emission limits for the equipment to be utilized as well as potential mitigations.

1.4 Description of the Proposed Project

1.4.1 Background Information and Description of Existing Facilities

The Point Arguello facilities consist of three oil and gas platforms (Hidalgo, Harvest and Hermosa) and a series of connecting pipelines located 5.9 to 6.8 miles offshore of Santa Barbara County (Figure 1). Freeport presently operates the Point Arguello platforms, and they have the responsibility for plugging and abandonment of all wells and the removal of 62 well conductors. The Point Arguello facilities have been previously described in multiple documents developed by BOEM in support of BSEE requirements and may be accessed at:

 $\underline{https://www.boem.gov/environment/environmental-assessment/pacific-ocs-region-nepa-activities}$

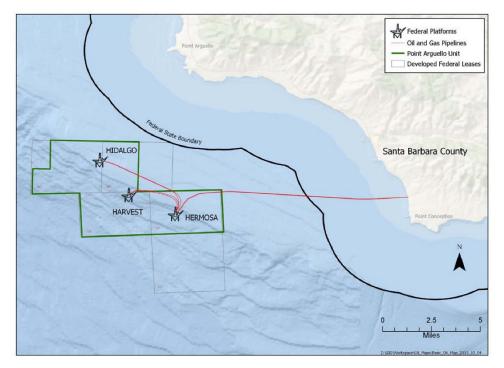


Figure 1. Location of Point Arguello Field facilities

1.4.2 Project Description

Freeport is proposing to remove 62 total conductor casings (Hidalgo (14), Harvest (19) and Hermosa (29)) in two phases; 1. Initial Conductor Casing Cutting/Proving, and 2. Conductor Casing Extraction. Phase 1 cutting operations are to begin on Hidalgo and following completion will move to Harvest and then Hermosa. Total duration expected for Phase 1 is 78 days to cut and prove the conductors and Phase 2 is expected to entail 130 days to pull the cut conductors for a total project duration of approximately 167 days. Phase 1 is expected to utilize high-pressure abrasive cutting methods for the initial cut. This involves the pumping of abrasive fluids that contain a mixture of seawater and abrasive materials to cut through the conductor piping and other casing strings that are present. Per BSEE requirements, initial cuts will be made approximately 15 feet (ft) below the mudline. After the initial cuts are done, each conductor will be lifted slightly to show the cut is complete. This is known as "proving." Once all wells on a specific platform are done, the equipment for making the cuts will be moved to the next platform until complete. The second phase includes the pulling of the severed conductor casings and further cutting of casings into segments. Casing segments will then be loaded and transported to shore on regularly scheduled vessels. Then, Freeport will transport the cut pipe segments to loaded onto trucks and transported to a scrap recycling facility. The 220' dynamically positioned

Harvey Challenger will be the primary vessel utilized for these activities and may be assisted by the Masco Endeavor. The Masco Endeavor is only provided as a contingency vessel for the Harvey Challenger. The vessels are prohibited from being used in the Point Arguello Field simultaneously. Normally scheduled supply vessels will be utilized for hauling materials and supplies to and from the project site.

See Table 1.4 for the total number of conductors on each platform. Figures 2 and 3 provide examples of typical well conductors. Please note that there are eight curved sleeves on Platform Harvest, which were pre-installed in the jacket and are welded to the bottom of the jacket. These sleeves will be removed during a later phase and are not being analyzed within the scope of this environmental review.

Table	1 1	Number	of wall	conductors to	he semound
i anie	.4.	Number	or wen	conductors to	ne removea

Platform	Conductors to be Removed	Total Length (ft)	Water Depth (ft)	Diameter	Total Number of Conductors
Hidalgo	14	515'	430'	24"	17
Harvest	19	760'	675'	24"	27
Hermosa	29	688'	603'	24"	34






Figure 2. Well conductor casing illustration

Figure 3. Offshore well conductors

Phase 1

The initial phase is the cutting and proving of all the conductors on each platform in the order as shown in Table 1.4. Phase 2, well conductor extraction activities, will be done in the same order as Phase 1.

The first phase will not begin until after all wells on a platform have been temporarily abandoned, per BSEE regulations, including an assessment of the wellhead and well bore to ensure there is no pressure in the well. Equipment and materials will be transported to Port Hueneme, loaded onto work/supply boats, and transported to Platform Hidalgo. Onshore mobilization is expected to last one week.

The first phase will be to cut the well conductors (and any intermediate inner casings) in each well on a platform. This will be referred to as the initial cut. This initial cut will be made at a location at least 15 ft below the mudline (or other depth as approved by BSEE). Freeport will use an abrasive cutting method for the initial cut. Freeport currently plans to utilize garnet abrasive grains. The abrasive material will be transported and handled in 4000 pound "super sacks."

As part of the initial cutting operation below mudline, each well conductor will be vertically lifted (approximately six to 15 inches) to prove that a complete cut was achieved. After the initial cuts are proven for all wells on a specific platform, the equipment for making the initial cut will be moved to the next platform, continuing until Phase 1 is complete.

Phase 2

In the second phase, the conductor pipe will be pulled with a built-for-purpose hydraulic hoisting unit and cut into segments with a mechanical cutting tool. Freeport will mobilize a separate well extraction system to pull, cut, and handle pipe segments for ultimate disposal. The well extraction system consists of:

- Well extraction tower with a base of approximately 31ft x 26 ft, and a height of approximately 96 ft.
- Diamond wire saws and/or guillotine saws
- Cleaning nozzle system at lower deck. This will be an integrated system powered by ondeck electric high-pressure pumps with a clamshell design capable of surrounding the
 circumference of the pipe. As the pipe is lifted, the cleaning system will apply water
 through engineered nozzles to remove any remaining marine growth.
- Electric hydraulic power unit
- · Skidding Package
- Drilling system to drill handling pin holes in conductor pipe segments
- · Spare system parts

1.5 Environmental Resources Considered

Environmental Resources Included in the Environmental Assessment (EA). BOEM followed a multi-step process in conducting the environmental analysis presented in this EA. The

first step involved conducting an initial screening analysis to determine the impact factors, and resources that are in the project area and potentially could be impacted by the proposed activities. The impact factors identified for this federal action are air emissions, lighting, noise, discharges and seafloor impacts, marine vessels and oil spills. Based on this examination and review of the

proposed project, BOEM determined that the following environmental resources and socioeconomic considerations could be potentially impacted by the proposed activities:

- Air Quality: emissions from vessels and associated equipment. (Air emissions)
- Water Quality: disturbance of sediments and discharges of wastes. (Discharges)
- Benthic Resources: disturbance of seafloor habitats from removal activities.
 (Discharges/seafloor impacts)
- Fishes and Essential Fish Habitat: disturbance of sediments and sound. (Seafloor impacts/noise)
- Coastal and Marine Birds: noise and artificial lighting associated with nighttime activities. (Lighting/noise)
- Marine Mammals and Sea Turtles: disturbance due to noise or injuries due to marine vessel traffic. (Marine vessels/noise)
- Threatened and Endangered Species: critical species are covered under the applicable resource category. (Seafloor impacts/noise/lighting/marine vessels)
- Commercial Fishing: potential impacts due to (a) preclusion from fishing grounds, (b) damage and loss of fishing gear, and (c) lost fishing time due to (a) and/or (b).
- Environmental Justice: effects on minority and low-income populations.

Environmental Resources Not Included in the EA. The following resources were not included for analysis in this EA because BOEM determined that they are not in the project area and/or would not be affected by the activities: Intertidal and Shallow Subtidal Resources; Wetlands, Refuges, Preserves, and Marine Sanctuaries; Cultural/Archeological Resources; Recreational Fisheries; Marine Transportation; and Recreation and Tourism. Details regarding this determination are outlined below.

<u>Intertidal</u>, <u>Wetland</u>, and <u>Shallow Subtidal Resources</u>. These resources will not be affected by the proposed project. The project is occurring between 6 to 8 miles due west of Point Conception in water depths between 515 and 760 feet (157 and 232 m), and are thus outside of the scope of potential impacts from project activities If oil or other discharges were released from any project vessel, they would not be of a quantity large enough to reach and impact these resources.

Marine Protected Areas, Sanctuaries, and Preserves. These resources will not be affected by the proposed project. The project is occurring between 6 to 8 miles due west of Point Conception in water depths between 515 and 760 feet (157 and 232 m). While the proposed activities are located near the Channel Islands National Marine Sanctuary, all oil and gas wells will be plugged and abandoned prior to conductor removal and if oil or other discharges were released from any project vessel, they would not be of a quantity large enough to reach and impact these resources.

<u>Cultural/Archeological Resources</u>: Archaeological and cultural resources are protected by California State and Federal laws and are known to be present in the Santa Barbara Channel. The proposed action will occur from existing drilling platforms which were installed in 1985 and 1986. Previous archaeological surveys in the proposed project area did not identify any potential

archaeological or cultural resources. No anchoring is proposed for this undertaking and only minor seafloor sediment disturbances are expected within each platform footprint. The proposed action, therefore, has no potential to cause effects to historic properties as defined under Section 106 of the National Historic Preservation Act and no further review under Section 106 is required.

<u>Recreational Fishing</u>. Low levels of fishing activity occur in the project area, and project vessels not expected to exclude recreational fishers from the project area. Further, recreational fishing would not be allowed near the platforms while the survey activities were occurring.

Recreation and Tourism. Recreation and tourism were not included for analysis in this EA because they are not likely to be affected by the proposed project due to the remote offshore location of the project, the small geographic footprint, and its limited use for existing recreational activities. Any recreational diving that might occur near or under the platforms would not be allowed during the conductor removal activities.

<u>Marine Transportation</u>: The proposed project will utilize a limited number of vessels including normally scheduled supply vessels. All project vessels will stay within pre-established vessel corridors for transit to the project site and to the Ports of Hueneme, Los Angeles and Long Beach.

1.6 Projects and Activities Considered in the Cumulative Analysis

A cumulative impact analysis has two parts: (1) development of a cumulative scenario specific to the proposed project area and an assessment of cumulative impacts from past, present and reasonably foreseeable projects, and (2) an analysis of the expected impacts from the proposed project when added incrementally to the cumulative scenario developed in (1) above. This section provides a brief description of projects that were considered in the cumulative impact analysis in this EA. Each project or other anthropogenic or natural event with which the proposed project could have cumulative impacts was evaluated using the following criteria (40 CFR 1508.7):

- The project/event should be reasonably foreseeable, which is defined as those for which
 formal applications have been approved, submitted or are pending; and
- The project/event could have *impacts in space (geographically)* that co-occur with the proposed project; or
- The project/event could have impacts in time (temporally) that co-occur with the proposed project.

Two types of projects were considered: (1) approved and pending energy projects, and (2) other non-energy projects and activities that occur or may occur in the vicinity of the Point Arguello well conductor removal project and interface with the same environmental resources. All the projects described are located in the Santa Barbara Channel offshore Santa Barbara County.

Federal Offshore Energy Projects. Future oil and gas activities on existing federal OCS leases are described below but are limited to activities occurring on existing platforms. No new offshore energy projects are reasonably foreseeable this time.

Activities Occurring on Existing Platforms: There are 23 oil and gas platforms located on the federal OCS. Nineteen of the platforms (including the three analyzed in this EA) are located off the coasts of Santa Barbara and Ventura counties. Activities that could overlap with the proposed project activities are limited to conductor removal preparation activities on the three Arguello facilities and routine operations at adjacent facilities such as Platform Irene to the north and the Santa Ynez Unit platforms (Hondo, Harmony and Heritage), to the southeast and accidental oil spills from these platforms. Due to the Plains All-American pipeline oil spill of 2015, production operations have been limited on the Santa Ynez Unit facilities during repair of the onshore pipeline. Routine operations involve air emissions, discharges of permitted effluents, and transportation of personnel and supplies by crew and supply boats and helicopters. Transportation of personnel and supplies by crew and supply vessels will follow currently used routes between the ports and the platforms, and project vessels will operate within the established vessel traffic lanes. Platform Irene is conducting routine production operations but has similar helicopter and boat material and personnel activities as well as normal production operations. Oil, gas, and water is produced and transported through pipelines to the Lompoc onshore processing plant. Accidental oil spills may occur during the short timeframe of the proposed project and will be responded to according to the current Oil Spill Prevention and Response Plans (2016) for all three Arguello platforms (See Section 2.1).

<u>State Offshore Energy Projects</u>. There are no state offshore projects presently operating that are expected to overlap spatially with the proposed project and are not considered further in this analysis.

Non-Energy Projects and Activities

Shipping Activity. Traffic through the Santa Barbara Channel originates at the Ports of Los Angeles and Long Beach, Port Hueneme, and from the anchorages of Gaviota, Santa Barbara, Carpinteria, Ventura, Mandalay Beach and El Segundo (ADL, 1985). Approximately 93 percent of the vessels in the Santa Barbara Channel use the Vessel Traffic Separation Scheme (VTSS) (U.S. Navy, 2002). This is an internationally sanctioned set of traffic lanes established for marine safety. The lanes in the Santa Barbara Channel are one nautical mile (nm; 1.8 km) wide and the separation zone is two nm (3.6 km). The estimated annual traffic through the Santa Barbara Channel VTSS is 6,000 vessel movements. The Santa Barbara Channel is also extensively used by smaller commercial, fishing and recreational vessels. Accidents and the subsequent spillage of fuel oil is a possibility for vessels transiting the Santa Barbara Channel, but no significant spillage has occurred since the VTSS was established. Designated commercial shipping lanes exist within the San Pedro Bay for ships to enter and leave the Ports of Los Angeles and Long Beach. Oil tankers, container ships, and other large commercial vessels use these shipping lanes when entering and leaving port.

<u>Greenhouse Gas Emissions</u>. There are industrial, commercial and residential projects in the project area that contribute to cumulative impacts due to the release of greenhouse gas emissions (GHG).

Commercial Fishing. Commercial fishing occurs at various locations off the coast of southern and central California. The area is biologically productive and there are favorable habitats for commercially important fish species. Fish populations in southern and central California waters support important commercial and recreational fisheries; more than 100 species appear in the landings. The high productivity of the area is conducive to commercial fishing of most gear types, including trawl, hook and line, troll, purse seine, trap and drift and set gill net. Crab and lobster traps are fished heavily in state waters near the project area. Many fishers in the area switch fisheries during any given year depending on market demand, prices, harvest regulations, weather conditions and fish availability.

Marine Protected Areas. The 1999 Marine Life Protection Act directed the State of California to design and manage a network of marine protected areas (MPA) in order to protect marine life and habitats, marine ecosystems and marine natural heritage, as well as improve recreational, educational and study opportunities provided by marine ecosystems. This process has resulted in replacement of the previous system of reserves and ecological reserves that were not standard in regulation or nomenclature. MPAs include state marine reserves, state marine parks and state marine conservation areas that confer different levels of restrictions on recreational and commercial fishing (CDFG, 2008).

<u>Point Source Discharges</u>. The nearest point source discharge to the proposed project area is from the Goleta wastewater treatment plant, approximately 20 miles eastward of the project location. This plant collects and treats wastewater from the cities of Goleta, Santa Barbara and other outlying communities. The plant discharges 4.7 million gallons per day of wastewater at a mixed primary/secondary level of treatment (Southern California Coastal Water Research Project (SCCWRP, 2003)). The outfall runs about one mile out to sea and rests on the seafloor about 95 ft (29 m) beneath the ocean surface.

Nonpoint Source Discharges. The nearest potential sources of nonpoint source pollution are the numerous small and intermittently flowing streams running out of the coastal range along the mainland side of the Santa Barbara Channel. River runoff is difficult to quantify and is seasonally variable. The Santa Ynez River plume, carrying sedimentary material and pollutants, sometimes flows eastward around Point Conception depositing material in the project area, particularly during periods of high flow. Pollutants carried by the plume would be well-diluted but perhaps still detectable by the time of arrival in the project area. Pollutants that could be associated with rivers and streams in the area are predominantly agriculturally based and may include dairy and ranching-related pollutants (for example, animal wastes) and pesticides.

1.7 Mitigations Included in the Analysis

Table 1.7.1 lists the potential impacts, impacting agents, mitigation measures, and the residual impact levels expected after the mitigation has been applied. In all cases, the residual impact levels are insignificant.

To track the implementation of the mitigation proposed by Freeport and additional mitigation required by BSEE for the Point Arguello well conductor removal project, Freeport will be required to develop a Compliance Monitoring Plan prior to commencement of the proposed activities. The purpose of this requirement is to assure diligent and good-faith compliance with the mitigation measures considered in this Environmental Assessment and in the BSEE approval letter for Freeport's conductor removal project. Freeport will submit copies of the compliance plan to Bruce Hesson.

A post-installation Compliance Summary confirming completion of the work will be submitted to BSEE within 60 days of project completion and will:

- Include a list of the actions and mitigation measures to reduce environmental impact and how compliance with each action/measure was achieved;
- Describe any field changes to the design and execution plans along with justification for the changes;
- Report any accidents or spills affecting OCS waters and corrective measures taken; and relay any other extraordinary conditions that occurred during the installation activities.

Table 1.7.1 Environmental Protection Measures

Description of Potential Impacts	Impacting Agents	Environmental Protection Measures to Avoid or Minimize Impacts from the Project
General Compliance		 At least 30 workdays prior to commencement of well conductor removal activities, Freeport shall submit to BSEE for approval an environmental compliance monitoring plan to monitor and track compliance with all environmental protection mitigation measures incorporated into this project. This includes all mitigation measures described in this analysis and any other conditions of the project. Freeport's plan shall specify submittal dates to report progress to BSEE in ensuring operations were conducted in accordance with the approved plan and supporting information noting any deviations from the approved APM or supporting information.
Air Quality Impacts to onshore air quality	• Emissions	Project related vessels will comply with all requirements of Freeport's approved Boat Monitoring and Reporting Plan. Freeport shall maintain the reduced cruising speeds (10 knots) specified in the APCD approved Boat Monitoring and Reporting Plan for the entire trip from the Point Arguello facilities to and from Port Hueneme and the Port of Long Beach. Freeport shall utilize the Northern Traffic Separation Scheme (NTSS) during vessel transit to and from the Port of Hueneme and Port of Long Beach. Minimize idling time of heavy-duty trucks at the staging area within the POLA/POLB.
Water Quality Impacts to water quality from project discharges	Sediment Disturbance Discharge of wastes	BSEE-approved Oil Spill Response Plan Limits included in Freeport's NPDES permit will limit discharges into water column

Description of Potential Impacts	Impacting Agents	Environmental Protection Measures to Avoid or Minimize Impacts from the Project
Benthic Resources Impacts to benthic organisms from project discharges	Disturbance of seafloor habitat from removal activities	Freeport to keep a log for all materials lost conductor overboard and report them to BSEE per regulations.
Marine and Coastal Birds Disturbance of birds by lighting and noise	Lighting Vessel Traffic	Lighting will be directed inboard and downward to reduce the potential for scabirds to be attracted to the work area. Shielding and directing lights in all work areas so that minimal additional light is shown outside the work area; The lighted work areas will be routinely inspected for birds that may have been attracted to the increased artificial lighting; If an injured bird is discovered on the platform, the bird will be transported on the next returning work vessel to an approved wildlife care facility and the incident reported to the BSEE Compliance Officer in the Pacific Region; and A log of all birds found onboard the platform that may have been attracted by the addition of increased levels of artificial light will be maintained with the status and health of birds on retrieval and release. A daily report of birds found will be reported to the BSEE Compliance Officer in the Pacific Region. The log will be provided to BSEE when the proposed project has been completed.
Marine Mammals & Sea Turtles Disturbance of marine mammals by vessel traffic and noise	Vessel Traffic Noise Noise	Limit vessel traffic to/from platforms to 10 knots; During daylight hours, trained crewmembers will conduct a 30-minute visual clearance of a 200 m clearance zone before and after each initial conductor cutting to ensure that no ESA-listed whales and sea turtles are present before cutting commences and after cutting is completed; and If species are detected, initial cutting will be delayed until the ESA-listed whales or sea turtles are more than 200 m away from the cutting site (NMFS, 2020).

Description of Potential Impacts	Impacting Agents	Environmental Protection Measures to Avoid or Minimize Impacts from the Project
Commercial Fishing Disturbance of commercially desirable fishes and displacement from fishing grounds	Preclusion from fishing Grounds Damage and loss of fishing gear Lost fishing time	JOFLO communication. Notice to Mariners. Freeport shall file a timely advisory with the local U.S. Coast Guard District office, with a copy to the Long Beach Office of the State Lands Commission, for publication in the Local Notice to Mariners and shall place a similar notification in all Santa Barbera Channel ports that support commercial fishing vessels prior to the commencement of project activities.

2.0 DESCRIPTION OF THE AFFECTED ENVIRONMENT AND IMPACT ANALYSIS

2.1. Oil Spills

The first phase will not begin until after all wells on a platform have been temporarily abandoned, per BSEE regulations, including an assessment of the wellhead and well bore to ensure there is no pressure in the well and all process tanks and vessels will be flushed and purged. Therefore, it is not possible for an oil spill to occur from any of the three Point Arguello platforms as a result of this project.

The operation of the primary work vessel supporting the conductor removal activity would involve the use of petroleum hydrocarbons, including small volumes of lubricating oils, hydraulic fluids, and waste oils. Spillage of these materials on any vessel could result in their release to the marine environment. The work vessel maintains an oil spill response plan and will have spill containment and cleanup equipment on board in the event of local deck spills. If an oil spill to the ocean occurs from the vessel, Freeport will respond and assist the vessel in accordance with its agency-approved Oil Spill Response Plan for Pacific OCS Operations. Response procedures for an incident include mobilization of an Onsite Response Team at the platforms, and, if necessary, deployment of vessels from Freeport's on-site spill response organization (OSRO) Marine Spill Response Corporation (MSRC).

The incidental spillage of lubricating oil, hydraulic fluids, and waste oil would result in an insignificant impact to the marine environment due to the small volume of such spills, the onsite oil spill response capability, and other spill response resources in the immediate area.

Due to the short project timeframe, the lack of a source for a large oil spill, and the capability of a response to a spill of any size by Freeport's OSRO, no impacts from oil spills are expected and oil spills are not further analyzed in this document.

The incidental spillage of lubricating oil, hydraulic fluids, and waste oil would result in an insignificant impact to the marine environment due to the small volume of such spills, the onsite oil spill response capability, and other spill response resources in the immediate area.

Due to the short project timeframe, the lack of a source for a large oil spill, and the capability of a response to a spill of any size by Freeport's OSRO, no impacts from oil spills are expected and oil spills are not further analyzed in this document.

2.2 Air Quality

2.2.1 Affected Environment

The Freeport proposed Point Arguello conductor removal project is located in the Outer Continental Shelf (OCS), offshore of Santa Barbara County within the South Central Coast Air Basin. The climate, meteorology, air quality, and air quality trends of the Santa Barbara County area have been described in detail in several planning and environmental documents and are best summarized in the Santa Barbara County 2016 Ozone Plan (Santa Barbara County Air Pollution Control District (SBCAPCD), October 2016).

The Federal attainment status of Santa Barbara County is found in 40 CFR 81.305. Currently, Santa Barbara County is in attainment of all the National Ambient Air Quality Standards, including the Federal 8-hour O₃ standard. The designation status of the new federal 1-hour O₃ standard is currently

pending with EPA. Santa Barbara County is considered nonattainment-transitional for the California 1-hour and 8-hour O₃ and nonattainment for the 24-hour PM₁₀ air quality standards.

Section 328 of the 1990 Clean Air Act Amendments transferred authority for air quality on the OCS to the Environmental Protection Agency (EPA). On September 4, 1992, the EPA Administrator promulgated requirements (40 CFR Part 55) to control air pollution from OCS sources to attain and maintain Federal and State air quality standards. The promulgated regulations require OCS sources to comply with applicable onshore air quality rules in the corresponding onshore area. EPA delegated authority to the Santa Barbara County Air Pollution Control District (SBCAPCD) on November 5, 1993 to implement and enforce the requirements of 40 CFR Part 55. The full transfer of authority to SBCAPCD to regulate OCS air emissions pursuant to 40 CFR Part 55 transpired on September 4, 1994. The Point Arguello facilities are located offshore of Santa Barbara County and are currently permitted by and within the jurisdiction of the SBCAPCD.

Greenhouse gases (GHGs) are defined as any gas that absorbs infrared radiation in the atmosphere. Greenhouse gases include, but are not limited to, water vapor, carbon dioxide (CO_2), methane (CH_4), and nitrous oxide (N_2O). These greenhouse gases lead to the trapping and buildup of heat in the atmosphere near the earth's surface, commonly known as the Greenhouse Effect. The primary source of GHG in the United States is energy-use related activities, which include fuel combustion, as well as energy production, transmission, storage and distribution. These energy related activities generated 85 percent of the total U.S. emissions on a carbon equivalent basis in 1998 and 86 percent in 2004. Fossil fuel combustion represents the vast majority of the energy related GHG emissions, with CO_2 being the primary GHG. (U.S. EPA, 2019)

2.2.2 Impact Analysis

Impact Factor: Air emissions from marine vessels and equipment

Various Authority to Construct permits and Permits to Operate (PTO) have been issued by the SBCAPCD regarding Point Arguello Unit activities and operations and may be further referenced by contacting SBCAPCD offices. Freeport provided information regarding the equipment and proposed activities and estimated potential emissions associated with the proposed conductor removal activities.

There are two phases to the conductor removal operations: 1) abrasive cutting of the conductor/casing below mudline, and 2) sectioning of the conductors/casing and transporting the sections to a recycling/scrap metal facility. The Phase 1 cutting phase will last approximately 26 days per platform. The Phase 2 sectioning phase will last approximately 43 days per platform and ends with the transport and disposal of the conductor materials to an onshore facility in Long Beach.

The project will use existing permitted turbines to provide power for equipment used for the abrasive cutting and sectioning phases. These turbines use NOx water injection to reduce NOx emissions and have been permitted and operated with this control technology since their original installation.

The transport of the conductor material to shore will occur approximately every third day during the estimated 90-day period of work at each platform. This equates to approximately 30 trips per quarter and 90 trips total (yearly). The round trip will be from platform to Long Beach with an interim stop back at Port Hueneme.

The primary emissions associated with the proposed project result from the use of the vessel supplying the well conductor removal activities and transport of the sectioned conductors to the Port of Long

Beach. The *Harvey Challenger* is the only vessel planned for use for this project. This vessel currently supports normal platform operations and is permitted for use by the SBCAPCD. A separate crew boat is not planned for use during these activities. The operation of the *Harvey Challenger* offshore Santa Barbara County is required to comply with the reduced cruising speed limit and other processes specified in Freeport's approved Boat Monitoring and Reporting Plan.

Note that Freeport has provided a commitment as part of their submittal to extend the vessel emission protection measures contained within their SBCAPCD permit and Boat Monitoring and Reporting Plan while transiting waters offshore of Ventura and Los Angeles counties while in route to the Port of Long Beach and back to the platforms. Thus, air emissions associated with vessel use during all associated project activities will be controlled the same as those permitted vessels currently in compliance with SBCAPCD regulatory requirements.

See Table 2.2.1 for the estimated emissions for the proposed well conductor removal.

Table 2.2.1. Point Arguello Conductor Removal Project Emissions

Project Phase*	NOx	ROC	co	SOx	PM ₁₀	GHG*	
Peak Daily (lbs./day)							
Platform Hidalgo	8.14	1.89	28.25	2.21	0.17	12,771	
Platform Harvest	9.56	1.46	26.55	2.22	0.17	11,457	
Platform Hermosa	8.14	1.89	28.25	2.21	0.17	12,771	
Supply Vessels	825.55	74.62	510.58	1.26	117.94	106,914	
Vessel Transit (SB county)	403.48	40.25	187.61	0.53	75.90	53,453	
Vessel Transit (Ven/LA counties) ¹	778.9	75.89	391.74	1.06	137.81	53,543	
Total Permitted Emissions ² (Santa Barbara County)	1,254.87	120.11	781.24	8.43	194.35		
	Peak.	Annual (tp)	<i>)</i>	•			
Platform Hidalgo	0.38	0.06	0.65	0.05	0.01	559	
Platform Harvest	0.47	0.03	0.54	0.05	0.01	477	
Platform Hermosa	0.38	0.06	0.65	0.05	0.01	559	
Supply Vessels	1.65	0.11	0.81	0.00	0.17	326	
Vessel Transit (SB county)	14.12	1.41	6.57	0.02	2.66	1,871	
Vessel Transit (Ven/LA counties)	20.9	0.90	4.34	0.01	1.68	1,222	
Total Permitted Emissions (Santa Barbara County)	17.0	1.67	9.22	0.17	2.86		
Total Project Emissions	37.9	2.57	13.56	0.18	4.54	5,014	

^{*}CO₂E conversion factors were provided in California's GHG Inventory, 2019

The GHG emission sources associated with the proposed project activities are internal combustion engines associated with the vessels, with the predominant GHG emitted being carbon dioxide (CO₂). GHG emissions are calculated based on estimated fuel usage for those engines.

¹ Vessel transit out of Santa Barbara county is not permitted by SBCAPCD

² Daily emissions are peak per phase and may not overlap

Air Quality Protection Measures. Impacts to air quality are expected to be reduced through the following project incorporated environmental protection measures submitted by Freeport:

- Project related vessels will comply with all requirements of Freeport's approved Boat Monitoring and Reporting Plan.
- Project related vessels will comply with the reduced cruising speed limit of 10 knots specified in the approved Boat Monitoring and Reporting Plan offshore Santa Barbara County.
- Freeport shall maintain the reduced cruising speeds (10 knots) specified in the approved Boat Monitoring and Reporting Plan for the entire trip from the Point Arguello facilities to and from Port Hueneme and the Port of Long Beach.
- Freeport shall utilize the Northern Traffic Separation Scheme (NTSS) during vessel transit to and from the Port of Hueneme and Port of Long Beach.
- Minimize idling time of heavy-duty trucks at the staging area within the POLA/POLB.

2.2.3 Conclusion

The data presented in Table 2.3.1 indicate that the expected emissions for the proposed well conductor removal project would emit a total of 37.9 tons of NO_x and lesser amounts of the other criteria pollutants. Direct project emissions within Santa Barbara county are estimated at 17.0 tons of NO_x and are fully controlled and permitted by the SBCAPCD under current PTOs for the Point Arguello facilities. No modifications to applicable permits are envisioned as a result of the well conductor removal activities. Vessel emissions and emission protection measures for the Port Arguello facilities are specified in Freeports' approved Boat Monitoring and Reporting Plan. Further commitments have been made by Freeport to maintain reduced cruising speeds (10 knots) specified in the approved Boat Monitoring and Reporting Plan for the entire vessel transit from the Point Arguello facilities to and from Port Hueneme and the Port of Long Beach. The projected short-term emissions are not expected to result in any exceedances of either the California or Federal ambient air quality standards or National PSD Increment Standards from equipment and vessels needed to conduct the well conductor removal operations.

The GHG emission inventory for 2017 shows that California's GHG emissions continue to decrease. In 2017, emissions from GHG emitting activities statewide were 424 million metric tons of CO₂ equivalent (MMTCO₂e), 5 MMTCO₂e lower than 2016 levels (CARB, 2019). In addition, the most recent 2018 Port of Long Beach emission inventory estimated 297,800 metric tonnes per year from ocean going vessels (POLB, 2019). SBCAPCD has established a screening threshold of 10,000 metric tons of CO₂e per year. Therefore, the GHG associated with well conductor removal related emissions (4,741.0 MTCO₂E) would represent a negligible percentage of the annual GHG emissions produced statewide, the annual Port of Long Beach totals and less than Santa Barbara county thresholds.

Based on these considerations and the implementation of the project incorporated mitigation measures, the potential impacts to onshore air quality from the sectioning and removal of the well conductors are expected to be temporary and insignificant. The potential impacts to onshore air quality resulting from the well conductor removal activities are within allowable emission levels currently permitted by the SBCAPCD.

2.2.4 Cumulative Impacts

Section 1.8 describes the assumptions and lists the projects considered in the cumulative analysis for the Arguello conductor removal project. Potential sources of cumulative air quality impacts in the project area which overlap both spatially and temporally include emissions from on-going and proposed oil and gas activities in Federal and State waters and offshore marine shipping and tankering operations. For this analysis, it is assumed that due to the prevailing onshore wind conditions, the geographic scope for cumulative air quality impacts will be those projects or actions which exist or are pending or approved in the central Santa Barbara Channel and southern Santa Barbara County.

Oil and Gas Projects. Federal and State oil and gas activities considered in this analysis include the drilling of new wells within existing leases from existing Pacific OCS platforms, exploration well abandonment, and future decommissioning. However, no proposals are anticipated for either exploration, well abandonment or decommissioning of platforms are reasonably foreseeable at this time.

The existing energy-related projects considered in Federal and State waters include air emissions from Platform Irene, and the pre-abandonment activities at the Point Arguello Unit Platforms Harvest, Hermosa, and Hidalgo. The existing OCS platforms identified within the vicinity of the proposed project are within the jurisdiction of the SBCAPCD and have current PTOs. The emission sources from those facilities have been controlled and are in full compliance with SBCAPCD Rules and Regulations. Thus, the additional incremental emissions levels expected with the proposed project are not expected to have a cumulative air quality impact with existing controlled Federal oil and gas activities.

Non-Oil and Gas Projects and Actions.

Marine Shipping and Tankering. The other emission sources considered in this analysis are shipping and tankering operations. Marine vessel transits average approximately 19 per day and close to 7000 transits per year. Emissions from ocean-going marine vessels traversing the Santa Barbara Channel as of August 1, 2012 are required to comply with low sulfur fuel standards imposed both by the state of California Ocean-Going Vessel regulation and the North American Emission Control Area requirements within 24 nautical miles of the California coast.

The 2005 emission inventory for Santa Barbara County estimates that NO_x emissions from OCS ships and commercial boats account for approximately 40 tons per day of NO_x , or about 42.71 percent of the total NO_x inventory. Maritime shipping on the OCS also accounts for approximately 3 tons of PM per day. As emissions from the proposed project are within allowable permitted levels that have been fully offset per SBCAPCD Rules and Regulations, it is expected that the cumulative air quality impact of marine shipping and tankering will not change with the proposed project.

GHG Emissions. The U.S. GHG emissions for all energy related activities in 2017 were 6,457 million tons (5,743 teragrams (Tg)) of CO₂e after accounting for sequestration from the land sector. (EPA, 2019). GHG Emissions from California oil and gas extraction activities represent 14.5 million tons (13.2 Tg) CO₂e for approximately 19 percent of the industrial sector emissions. Oil and gas extraction emissions remained relatively constant from 2016 to 2017. This GHG inventory includes the current operations of Point Arguello. The use of fossil fuels to support the Arguello conductor removal project activities would generate GHGs but would not result in any overall change to the U.S. GHG inventory.

Cumulative Conclusion. The potential for the incremental emissions increase associated with the Arguello conductor removal project to cumulatively impact regional air quality is considered to be

insignificant. Emission increases associated with the proposed project would be fully permitted by SBCAPCD and are not expected to contribute significantly to the potential impact to regional air quality that may be expected from existing offshore oil and gas activities, marine shipping and tankering and GHG emissions.

2.2.5 Overall Conclusions

Increased emissions from the proposed well conductor removal activities are within allowable emission levels currently permitted by the SBCAPCD for the Point Arguello project in accordance with SBCAPCD Rules and Regulations. Projected emission increases due to removal operations and supply boat trips are well within the limits imposed by the PTO. Thus, the potential for violations of the ambient air standards from the proposed Arguello conductor removal project is negligible, through existing emission protection measures and agreements and the implementation of the existing permit requirements in place for Point Arguello. Additional agreements by Freeport to maintain vessel speed requirements for the entire vessel transits from the platforms to the Port of Long Beach per the approved Boat Monitoring and Reporting Plan will provide additional emission controls while outside of the jurisdiction of the SBCAPCD.

The full air quality regulatory transfer in jurisdiction from the Minerals Management Service (MMS) to EPA/SBCAPCD occurred in 1994 and has resulted in fully permitted, controlled and mitigated Point Arguello facilities. In addition, information provided by Freeport regarding the quantification and assessment of GHG emissions resulting from the proposed project demonstrate that proposed activities would be less than preliminary GHG thresholds established by the SBCAPCD and negligible amounts by statewide and at the Port of Long Beach.

2.3 Water Quality

2.3.1 Affected Environment

Offshore water quality is determined by several factors, including natural seawater properties such as transparency and turbidity, oxygen, nutrients, and trace metals. The addition of anthropogenic pollutants can change these properties to the extent that the resulting water quality could affect the plankton, fish, and other biological entities living in marine waters. The table below (Table 2.3.1) describes the water quality characteristics of the Southern California Bight (SCB). For a detailed description of the oceanography and water quality in the Southern California Planning Area see: https://www.boem.gov/Environmental-Setting-of-Southern-California/

Table 2.3.1. Key Water Quality Parameters for the Southern California Bight.

Parameter	Characteristics
Temperature	At surface ranges from 14.5 °C in December-April to 19 °C in July-September (Daily et. al. 1993)
Salinity	33.4-33.6 parts per thousand (Daily et. al. 1993)
Dissolved oxygen	5.5-6 ml/L at the surface, decreasing with depth to 2 ml/L at 200 m; below 350 m, as low as 1 ml/L; upwelling can bring this oxygen-poor water to the surface waters, especially from April to July (Lynn et. al. 1982; Daily et. al. 1993; Hickey 1993)

Parameter	Characteristics
pН	Range from about 7.869 to 8.266 at Point Conception (Hofmann et. al. 2011).
Nutrients	Important for primary production; include nitrogen, phosphorus, and silicon; Depleted near the surface but increasing with depth (SCCWRP 1973; Eganhouse and Venkatesan 1993).
Surface light transmittance	Visual transparency along the coast for all seasons varies from less than 6m to more than 15m (SCCWRP 1973).
Trace Metals	The levels of metals in the waters of the southern California bight are within ranges reported for seawater in various areas around the world (SCCWRP 1973).
Organics	May enter the marine environment from municipal and industrial wastewater discharges, runoff, natural oil seeps, and offshore oil and gas operations.

The rainy season accounts for more than 95% of the total annual runoff to the SCB (Schiff et al., 2000). Stormwater plumes are correlated with the size of storm events. Even small amounts of precipitation can cause a plume to develop and plumes can vary greatly in size depending on the amount of precipitation (Nezlin and Digiacomo, 2005; Warrick et al., 2007). Immediately during and after storms, plumes tend to emerge from the river mouth and turn to the left, contrary to the Coriolis influence (Warrick et al., 2007). Strong northerly or northwesterly winds push the plumes south, usually remaining within 10km (6 mi) of the coast (Warrick et al., 2007). When these strong, post-storm winds relax, the river plumes move further from the coast and can travel as much as 24 km (15 mi) from shore and thus into the Project area (Nezlin and DiGiacomo, 2005).

The paradox of these plumes is that the higher the flow, the greater the dilution. Additionally, the only time the plumes would reach the vicinity of the Point Arguello Unit would be during times of high flow. Thus, pollutants carried by these plumes would be well diluted by the time they reach the project area.

The comprehensive California Monitoring Program (CAMP) Phases II and III, which lasted from 1986 to 1995, studied the effects of water-based drilling mud and drill cuttings discharged as a result of thirty-nine development wells drilled from the Point Arguello Field platforms between 1986 and 1989. The trajectory computations revealed a general transport of drilling fluid plumes toward the northwest; hence, high particulate flux was observed at Platform Hidalgo. Prevailing currents alone transport the majority of drilling fluids to the northwest of Platform Hidalgo as supported by sediment-trap observations (Coats, 1994). The heavier rock cuttings are usually transported less than 600 ft (de Margerie, 1989) and decreases species abundances within an approximately 300 ft distance (Jones et al., 2007) beyond the discharge point. Approximately 80 to 90 percent of the particulates are removed by these near-field depositional processes (Neff, 2005). Mud depositions traveled 3.7 mi (Battelle, 1991) away from the platform but were minor compared to natural sediment fluctuations in the region (SAIC and MEC, 1995).

2.3.2 Impact Analysis

Impact Factor: Discharges and Bottom Disturbance

Discharges of fully grouted abrasive fluid (seawater, garnet abrasive grains, grout, steel cuttings) for all three platforms are expected to be 399 barrels (bbl) total. Discharges, from all three platforms, of ungrouted abrasive fluid (seawater, garnet abrasive grains, steel cuttings) are expected to total 13,079 bbl. These discharges will occur over the estimated 39-day period to remove the 62 conductors from all three platforms.

For context, at the time of the 1984 Environmental Impact Statement (EIS), it was estimated there would be as much as 18,000 bbl/day of produced water discharged from Platforms Hermosa, Hidalgo, and Harvest for a total of 54,000 bbl/day for all three platforms. The 1984 EIS also analyzed additional produced water from the Gaviota outfall (50,000 bbl/day max). Thus, the produced water discharges from cutting and removing the conductors over the entire project period are substantially less than the daily discharges expected in prior analyses and are well within what was analyzed in the 1984 EIS.

Workover fluid from the project will be discharged in accordance with the National Pollutant Discharge Elimination System (NPDES) General Permit for Offshore Oil and Gas Exploration, Development, and Production Operations for Southern California (Permit No. CAG280000) (Table 2.3.2), that was granted continued permit coverage via EPA letter dated March 4, 2019 (EPA Letter to file).

Table 2.3.2. Maximum Annual Allowable Produced Water Discharges

- HD 10 - 10 1-10 11 11 11 11 11 11 11 11 11 11 11 11 1				
Facility	Maximum Annual Allowable Produced			
	Water Discharged (bbl)			
Harvest	32,850,000			
Hermosa	40,250,000			
Hidalgo	18,250,000			

(Permit No. CAG280000)

The conductor will be cut below the mudline and create some turbidity in the water column as it is cut and pulled toward the surface.

Marine growth attached to the conductors will be removed and fall to the seafloor. This will create turbidity in the water column from the biomass traveling to the seafloor and from the benthic sediments being disturbed by the deposition. These impacts will be of short duration. Grant et al. (1995) examined impacts of shellfish aquaculture on benthic communities and found that sediment oxygen demand was similar between sites and deposition did not create a hypoxic environment. The biomass deposition on the seafloor from the cleaning of the conductors is unlikely to create a hypoxic or oxygen minimum zone.

2.3.3 Conclusion

These activities would cause a small increase in turbidity and impacts to water quality would be short-term and localized.

2.3.4 Cumulative Analysis

Offshore Energy Projects. Platforms in the Point Arguello Field are currently shut-in with little activity on the shut-in platforms. However, there are ongoing activities in Federal waters offshore southern California. The cumulative effects of oil and gas development and production have been identified in other environmental documents (MMS, 1992; MMS, 1995; MMS, 1996). Nearby platforms potentially could affect water quality by discharging sewage. Sanitary wastes are treated through a U.S. Coast Guard-approved marine sanitation devise and are treated to meet EPA permit limits.

Non-Energy Projects and Activities. The only action that could overlap temporally or spatially with the water quality-associated aspects of the conductor removal project is intermittent river runoff. As discussed above, these high runoff periods are associated with winter storm conditions followed by upwelling-favorable winds which can drive the Santa Ynez and Santa Maria river plumes south past Point Conception. Therefore, water quality could be occasionally affected by these river plumes. However, the greatest dilution and dispersion of any pollutants also occurs during the only time the plumes would reach the vicinity of the Point Arguello Field, that is, during times of high flow. Pollutants carried by the plume would have little effect and be well diluted, probably to background, by the time any of the plume reaches the project area. No additive effect with routine discharges would occur.

Cumulative Conclusion

Cumulative impacts to water quality are not expected from the proposed Project when added to other activities in the area.

2.3.5 Overall Conclusions

These activities would cause a small increase in turbidity and impacts to water quality would be short-term and localized. Discharges from this project fall well within what was analyzed in the 1984 EIS for routine and accidental operations on water quality.

2.4 Benthic Resources

2.4.1 Affected Environment

Point Arguello Platforms of Hidalgo, Harvest, Hermosa, and are located at depths of 131, 206, 185 m (430, 675, 603 ft) where the southern Santa Maria Basin meets the western edge of the Southern California Bight. This area is locally referred to as Point Conception and is a well-studied boundary separating the Oregonian and Californian biological provinces for many marine animals. The affected environment for benthic resources regarding this project includes the seafloor geology and invertebrate species (i.e. habitats) on and surrounding the three platforms. The three overall types of benthic habitats are 1) soft or unconsolidated substratum; 2) hard-bottom substrate such as carbonate or rock outcrops (e.g. rocky reef); and 3) platform structures and habitats immediately created by the presence of a platform. Argonne National Laboratory (2019) describes these habitats and only new or project specific information is added below.

Benthic Soft-Substrate Habitat. In a comprehensive three-year study of invertebrates living in soft bottom sediments (i.e. benthic infauna or macrofauna) conducted offshore Point Conception, Hyland et al. (1991) reported over 886 species. Many species (67 %) occurring in the project area have northern faunal affinities (Oregonian Province), 27 % exhibit primarily southern affinities (Californian Province), and 31 % are endemic to the region (Hyland et al. 1990).

Benthic Natural Reef Habitat. Hard-bottom habitats in the project area near Platforms Hidalgo, Harvest, and Hermosa are discontinuous patches of exposed rock separated by soft bottom (Steinhauer et al. 1994; SAIC and MEC 1995). Many surveys of hard-bottom communities in this region of the Santa Maria Basin have been conducted (e.g., Nekton 1981; Dames and Moore 1982; 1983; Nekton and Kinnetic Laboratories 1983; and PXP 2012). In addition, nine rocky reefs were quantitatively surveyed from 1986 to 1995 to determine the cumulative effects of offshore drilling and production activities on

the hard substrate communities (Diener and Lissner 1995). The nearest mapped reef near Platform Hidalgo is 820 ft (250 m) to the southeast, in 1988 a 66 ft (20 m) reef was mapped to the right of Platform Harvest, and 820 ft (250 m) east of Platform Hermosa. Hardin et al. (1994) reported 263 taxa from low-relief (<0.5 m) and 222 taxa from high-relief (>1.0 m) structures with the 15 most abundant taxa in high-relief habitat totaling about 26.6 % cover. Ten of the most abundant species were anthozoans, followed by poriferans, ophiuroids, polychaetes, and urochordates. Common species included *Stylantheca porphyra* (purple encrusting hydrocorals), *Balanophyllia elegans* (orange cup coral), *Paracyathus stearnsii* (brown cup coral), and *Corynactis california* (club-tipped anemone).

<u>Platform-Associated Habitats.</u> Invertebrate communities are densely found on the platform jacket and conductors. Hard shelled clams and mussels are found primarily within 30 ft (9 m) of the surface and more soft-bodied species extend to 100 ft (30.5 m). Invertebrate communities are not well described on these platforms, however, the closest platform 131 ft (40 km) to the east, was included in a regional analysis showing a distinct community of other oil and gas platforms in southern California (Page et al. 2019). Review of three video surveys (Love et al. 2019) found structure-forming sponges at all three Platforms, a cold-water coral (*Lophelia pertusa*) at Platforms Hermosa and Harvest, as well as three seawhip-like species in the Alcyonacea order at Platform Harvest.

A feature at the bottom of platforms, often called shell mounds, form from sediment typical of the regional area, residual drilling muds, and shells from marine growth removed from subsurface platform structures (Page et al. 1999; Bomkamp et al. 2004). Mussels (largely *Mytilus spp.*, scallops and other shell-forming invertebrates likely live for some time but eventually die and their shells can accumulate (See Chapter 2.5 Fishes). The size of a shell mound is dependent on the history of the particular platform. MEC and Sea Surveyor (2003) noted small and scattered shell debris at Platform Hidalgo, no information from Platform Harvest and two mounds with an approximate diameter of 20 ft (6 m) to the north of Platform Hermosa (66 ft [20 m]). Video surveys between 1997 and 2005 found the shell debris to be more extensive than the remote sensing surveys. Dominant taxa were asteroid and ophiuroid echinoderms, large sea anemones, *Metridium* spp., the side-gilled slugs, *P. californica*, which are not dominant taxa on soft sediments (Goddard and Love 2010).

2.4.2 Impact Analysis

Impact Factor: Discharges and Bottom Disturbance

Increased turbidity from the conductor removal and discharges could potentially impact benthic organisms by burial, exposure to chemicals, or increased water turbidity or chemicals (Schaanning et al. 2008; Trannum et al. 2009). These depositions can change a soft bottom habitat by increasing organic content, sand percentage, and grain size (Peterson et al., 1996). Depositions can also clog feeding structures of some filter feeding organism.

Sedimentation and turbidity were considered in the original analysis of the construction (ADL 1984) for a larger discharge and over a longer time than the proposed project (See Chapter 2.3 Water Quality). The effects of water-based drilling mud and drill cuttings discharged on soft bottom and neighboring hard-bottom epifauna were studied in detail at these platforms during the comprehensive California Monitoring Program (CAMP) Phases II and III, which lasted from 1986 to 1995. Researchers concluded that any minor biological effects due to the drilling muds were related to physical effects of the increased particle loading and not from chemical toxicity (Battelle, 1991; SAIC and MEC 1995). Negative impacts occurred to some hard-bottom species within approximately 0.6 mi (1 km) of the

discharge source (Diener and Lissner, 1995). Bioassay results were variable but suggest that discharges may affect the viability of some hard-bottom organisms near to the platform (SAIC and MEC, 1995b). Discharge volumes released during these studies were larger than the predicted volumes for this project, and results were based on intense sampling efforts. Therefore, impacts from increased turbidity and discharged materials for the proposed project, similar to those used in drilling, will be minimal and of short duration.

Biomass accumulating on the seafloor from cleaning platforms has the theoretical potential to cause and anoxic plume as described in Chapter 2.3 Water Quality. A detrimental water quality event is unlikely because this has not occurred observationally from any platform and most are cleaned regularly. Furthermore, a study examining the seafloor habitat under an aquaculture facility, which was a much larger volume, found no difference in the benthic community structure after over 20 years (Callier et. al 2007). The potential effects of noise and habitat loss are considered in Chapter 3.

The accumulation on the seafloor of shell debris, discharges, garnet abrasive grains and grout (as described above and in Chapter 3) will add to the general hardening of soft sediments and mix in with the existing shell debris and natural reefs, near to the platforms. The applicant estimated that the larger grain-sized garnet abrasive grains and grout are not likely to extend beyond 59 ft (18 m) distance from the platforms. Shell debris and mounds extend to 66ft (20 m; from remote sensing data) at Platform Hermosa and video surveys done at the same time show that to be an underestimate. Platform Harvest shell mounds have not been mapped and were last video surveyed in 2004. Given the existing information, the rocky reef 66 ft (20 m) from Platform Harvest is likely to receive discharged larger-sized materials such as garnet, grout or shell debris. To mitigate this lack of information and to verify that the natural reef feature was not affected, the applicant will conduct a final video survey of the seafloor at Platform Harvest. This survey will start from Platform Harvest and have transects of the rocky reef feature(s). The survey, data, and report will adhere to BOEM Notice to Lessees number (NTL No.) 2006-P02 and with consideration of NTL No. 2009-G39 as appropriate.

2.4.3 Conclusion

Prior studies indicate that the well conductor removal activities would result in temporary sediment suspension, which would rapidly settle out of the water column and within the general area of its origin. The reduction of ~15 percent of platform volume may slightly reduce habitat for recruiting fishes and invertebrates. Impacts from the proposed project are expected to be undetectable, temporary in duration, and confined to the area near the platforms, particularly as the total quantities to be discharged are substantially smaller than the historic discharge amounts.

2.4.4 Cumulative Analysis

The existing energy-related projects considered in Federal and State waters include discharges from Platform Irene and operational activities at the Point Arguello Unit Platforms Harvest, Hermosa, and Hidalgo. No proposals are anticipated for either exploration, well abandonment or decommissioning of platforms are reasonably foreseeable at this time.

2.4.5 Overall Conclusions

Impacts from the proposed project are expected to be undetectable, temporary in duration, and immediately near the platforms, particularly as the total quantities to be discharged are substantially smaller than the historic discharge amounts.

2.5 Fishes and Essential Habitat

2.5.1 Affected Environment

Platforms Harvest, Hermosa, and Hidalgo, are located at depths of 675 ft (206 m), 603 ft (184 m), and 430 ft (131 m), respectively, in the southern Santa Maria Basin offshore Santa Barbara County, California. This area is a transition zone between the Oregonian and Californian (or San Diegan) biogeographic provinces for many marine animals, including fishes (Burton, 1998). The habitats potentially affected by the proposed project are natural soft sediments (e.g. mud) and water column habitats, and the resident fish populations that use the submerged portion of the platforms as an artificial reef. Allen et al. (2006) describe the fish communities associated with soft sediment and water column habitats. Love et al. (2019) and Meyer-Gutbrod et al. (2019) describe the resident fish populations that reside on or near these platforms, which are overwhelmingly dominated by rockfishes (*Sebastes* spp.). These citations are incorporated by reference for this analysis.

2.5.2 Impact Analysis

Impact Factors: Seafloor disturbance and noise

Freeport plans to remove 62 conductors from Platforms Harvest (19 conductors, 760 ft length [232 m] x 2 ft [0.6 m] diameter), Hermosa (14 conductors, 688 ft length [210 m] x 2 ft [0.6 m] diameter), and Hidalgo (14 conductors, 515 ft length [157 m] x 2 ft [0.6 m] diameter). Removal of conductor pipes will reduce the amount (weight) of artificial hard substrate by an estimated 21% for Platform Harvest, 18% for Platform Hermosa, and 17% for Platform Hidalgo. The reduction of platform infrastructure may temporarily disturb resident reef fishes but is not expected to alter the distribution and abundance of existing platform fish communities because most of each platform jacket infrastructure will remain in place.

Freeport estimates that 45 vd³ (34 m³), 69 vd³ (53 m³), and 33 vd³, (25 m³) of marine growth will be removed from the conductor pipes of Platforms Harvest, Hermosa, and Hidalgo, respectively, and deposited onto the existing shell mounds beneath the platforms. For the duration of past offshore production operations, BSEE regulations required operators of offshore platforms to clear marine growth (primarily mussels, Mytlilus spp.) from shallow, submerged portions of the platform on a regular basis to reduce structure fatigue. The removed growth was added to the seabed beneath the platform. and, when combined with natural deposition of mussels resulting from wave action or overgrowth, the material formed a shell mound on the mud habitat beneath each platform. Past biological surveys have demonstrated that this shell mound habitat is a favored substrate for many juvenile rockfishes (Meyer-Gutbrod et al., 2019). For the proposed Freeport project, the addition of marine growth removed from conductor pipes (which constitute about one fifth or less of each existing platform's submerged infrastructure) to existing shell mound habitat is estimated to be less than what is deposited during these regular cleaning events and is not anticipated to enlarge the existing shell mound footprint. Likewise, any minor changes to water quality will be less than what occurred in past cleaning activities with the exception of local turbidity levels, which may be slightly higher when the conductor pipes are removed from the seabed due to the small amounts of mud that may cling to the pipes and be resuspended into the water column. The increase in turbidity levels (if any) will be minimal and of short duration. The proposed project does not include any anchoring activities.

Since the conductor pipes will be removed using abrasive cutting techniques and not by use of explosives (and because the cutting will occur from inside the conductor pipes), the noise associated with the project will be minimized. Although there are no studies that evaluate noise associated with the use of garnet grains, a somewhat recent study measured the noise characteristics of diamond wire cutting in conductor removal operations, which is expected to be similar (Pangerc et al. 2017). The authors demonstrated that signal characteristics, believed to be associated with the sound radiated from the diamond wire cutting, are not easily discernible above the background noise at the time or in the area in which the measurements were carried out.

Other potential impacting factors, such as those that might originate from marine vessels or artificial light at night, are not expected to be above the baseline levels that exist during offshore production operations. Discharges associated with the project (e.g. the abrasive fluids) will be under a National Pollutant Discharge Elimination System (NPDES) permit, described elsewhere in this analysis. and are not regulated by either BSEE or BOEM.

2.5.3 Conclusion Impacts

In summary, the project proposed by Freeport to remove conductors at Platforms Harvest, Hermosa, and Hidalgo would have minimal adverse effects to fishes and essential fish habitat (EFH), and those that do occur would be temporary in duration. Freeport has planned the project to minimize adverse effects by avoiding anchoring activities and the use of explosives.

2.5.4 Cumulative Analysis

Federal and State oil and gas activities considered in this analysis include the drilling of new wells within existing leases from existing Pacific OCS platforms, exploration, well abandonment, and future decommissioning. However, no proposals are anticipated for either exploration, well abandonment or decommissioning of platforms are reasonably foreseeable at this time.

2.5.5 Overall Conclusions

Potential effects from the proposed project are expected to be either undetectable or temporary in duration and within the local vicinity of the platforms.

2.6 Marine Mammals and Sea Turtles

2.6.1 Affected Environment

There are approximately 31 species of marine mammal species known to occur in Southern California waters surrounding the project area, including 7 baleen whale, 19 toothed whale and dolphin species, 5 species of seals and sea lions and the southern sea otter (Table 2.6.1). Detailed species descriptions, including status, habitat ranges, population trends, predator/prey interactions, and species-specific threats are described in a document prepared for BOEM by Argonne National Laboratory (2019). Additional information is provided in the letter of concurrence received from NMFS (NMFS, 2020). We therefore incorporate these documents by reference and summarize relevant information and conclusions for marine mammals and sea turtles below.

Table 2.6.1 lists the species listed under the Endangered Species Act (ESA) and the Marine Mammal Protection Act (MMPA) that are expected to occur in the project area.

Table 2.6.1. Protected marine mammal and sea turtle species

Common name	Scientific Name	ESA/MMPA Status				
Baleen whales						
Blue whale*	Balaenoptera musculus	Endangered/Depleted				
Fin whale*	Balaenoptera physalus	Endangered/Depleted				
North Pacific Gray whale*	Eschrichtius robustus	-				
Humpback whale*	Megaptera novaeangliae	Endangered/Depleted				
Minke whale*	Balaenoptera acutorostrata	-				
Sei whale*	Balaenoptera borealis	Endangered/Depleted				
Toothed and beaked whales		1				
Sperm whale*	Physeter macrocephalus	Endangered/Depleted				
Killer whale	Orcinus orca	-				
Risso's dolphin	Grampus griseus	-				
Northern right whale dolphin	Lissodelphis borealis	-				
Bottlenose dolphin	Tursiops truncatus	-				
Long-beaked common dolphin	Delphinus capensis	-				
Short-beaked common dolphin	Delphinus delphis	-				
Pacific white-sided dolphin	Lagenorhynchus	-				
	obliquidens					
Dall's porpoise	Phocoenoides dalli	-				
Harbor porpoise	Phocoena phocoena					
Sea lions and seals						
Harbor seal	Phoca vitulina	-				
Northern elephant seal	Mirounga angustirostris					
Guadalupe fur seal*	Arctocephalus townsendi	Threatened/Depleted				
Northern fur seal	Callorhinus ursinus	-				
Sea Turtles						
Leatherback sea turtle	Dermochelys coriacea	Endangered				
Loggerhead sea turtle*	Caretta caretta	Endangered				

^{*}Critical habitat has not been designated for these species.

2.6.2 Impact Analysis

Impact Factor: Noise

For conductor removal, since the cutting takes place 15 feet below the sediment line, the continuous mechanical noise that the abrasive cutting tool generates is at an equivalent in-water source level of 147 dB re 1 μ Pa @1m. When marine mammals are exposed to continuous noise, the sound threshold at which they are thought to exhibit changes in behavior (including, but not limited to, migration, breathing, nursing, breeding, feeding, or sheltering) is 120 dB re 1 μ Pa @1m (70 FR 1871, Marine Mammal Hearing). From the location of the cutting tool, taking the water depth and the bathymetry of the location into consideration, and the physics of how sound travels in water, it is expected that this behavioral threshold will be limited to within approximately 17.3 meters (m) of the cutting activity, above the ocean's floor.

Sound source level is not the only element of the noise to consider when analyzing impacts to protected species. This type of mechanical noise falls within the 500-8000 hertz (Hz) frequency bands, with most of the energy at 1000 Hz (Occupational Safety and Health Administration, 2013; Pappachan et al., 2017) and is detectable by ESA-listed whale species. However, as for the source level, since the cutting will be conducted 15 feet below the sediment line, the higher (5-20 kHz) frequencies will be quickly attenuated into the sediment further reducing the amount of sound radiated into the water.

Although the sound generated by the well conductor cutting is likely to be above ambient sound levels, protected marine mammal and sea turtle species would have to remain within the small zone of ensonification (<17.3 m from the cutting activity) in order to experience any potential behavioral disturbance. As a precaution, during informal consultation with NMFS under Section 7 of the ESA, NMFS has required that visual environmental protection measures be undertaken to minimize any instances of this potential behavioral disturbance to ESA-listed whales (NMFS, 2020). In summary, these measures require that during day-time operations:

- Trained crewmembers will conduct a 30-minute visual clearance of a 200 m clearance zone before and after each initial conductor cutting to ensure that no ESA-listed whales and sea turtles are present before cutting commences and after cutting is completed; and
- If species are detected, initial cutting will be delayed until the ESA-listed whales or sea turtles
 are more than 200 m away from the cutting site (NMFS, 2020).

BSEE will require the abovementioned visual environmental protection measures as a permit condition.

Considering the above analysis and environmental protection measures, as well as the intermittent nature of the initial well conductor cutting events at, and between, the various platforms (~60-90 minutes every ~15 hours) (D. Rose, personal communication, Feb. 24, 2020) and the reduced spatial and temporal overlap with marine mammals and sea turtle species (NMFS, 2020; Argonne National Lab, 2019) during these activities, BOEM has determined that noise associated with the proposed action will have negligible effects on marine mammal and sea turtle species. NMFS has concurred with BOEM that ESA-protected marine mammal and sea turtle species are not likely to be adversely affected (NMFS, 2020).

The project-related vessel traffic is summarized below with regard to potential vessel strikes. As for noise generated by the vessels, a total of 70 round trips are expected over the 6 month project period, amounting to approximately one trip every three days, mainly between the platforms and the Port of Long Beach. The Port of Long Beach, Draft Master Plan Air Emission Inventory (POLB, 2019) states that 7000 vessel transists occur annually amounting to 19 transits per day. The incremental addition of project-related vessel traffic noise to the existing soundscape is therefore expected to be negligible.

Impact Factor: Vessel Traffic Strikes

The *Harvey Challenger* is the primary vessel planned for use for this project. The length is 220 ft overall, with a 1424 gross tonnage, and the cruising speed is limited to 10 knots. The *Masco Endeavor* is not planned for these activities, though may be used as needed for a supply vessel in place of the *Harvey Challenger*. The vessels are prohibited from being used in the Point Arguello Field simultaneously. These vessels use Port Hueneme as their current docking location.

The vessel typically makes one trip per week to the field for servicing the Arguello platforms. This would continue through the conductor removal project. Total trips for conductor cutting and removal:

- Port Hueneme to platforms, six round trips
- o Inter-platform, four trips
- Platforms to Long Beach, 60 round trips

The following environmental protection measures were provided by Freeport as part of their project submittal to minimize any potential risk of vessel strike to protected species:

- The supply boat will be using the same National Traffic Separation Scheme (NTSS) that large ocean-going vessels use to transit the coastline en route to/from the Port of Long Beach.
- Within the area offshore Santa Barbara County, an established vessel corridor to transit to and from the home port of Port Hueneme will be used.
- Employ Standard avoidance procedures contained in the BSEE-funded wildlife and fisheries training
 program that include vessels monitoring and keeping vigilant watch for protected species and
 following NMFS guidance to remain at least 100 m away from all whale species, and 50 m away
 from dolphins and sea turtles.
- Transit vessel speed reduction of 10 knots.

Employing the above environmental protection measures minimizes the potential for vessel strikes with marine mammals and sea turtles during project-related vessel operations.

Additionally, considering the overall reduced spatial and temporal overlap with marine mammals and sea turtle species (NMFS, 2019; Argonne National Lab, 2019), BOEM has determined that the risk of vessel strikes with marine mammal and sea turtle species as a result of vessel traffic related to the proposed action is negligible. NMFS has concurred with BOEM that ESA-protected marine mammal and sea turtle species are not likely to be adversely affected (NMFS, 2020).

2.6.3 Conclusion

Based on the analysis of the impact producing factors of project and vessel noise and traffic associated with the proposed action, including mitigation measures provided by Freeport and after consultation with NMFS under the ESA, the proposed activities are anticipated to have a negligible impact on marine mammal and sea turtles that occur in the action area. There is no overlap between the proposed action area and any critical habitat, so no impacts to critical habitat would occur as a result of the proposed activities.

2.6.4 Cumulative Analysis

Sources of cumulative impacts included in this analysis include ongoing and proposed oil and gas activities in Federal and State waters, marine shipping and tankering, commercial fishing vessels. The oil and gas platforms near the Point Arguello Field platforms are currently shut-in with mainly maintenance and crew vessel transfers that occur daily. The Port of Long Beach, Draft Master Plan Air Emission Inventory (POLB, 2019) states that 7000 vessel transists occur annually amounting to 19 transits per day. BOEM has determined that the proposed project, including mitigations, does not add to these activities to the extent that marine mammals and sea turtles would be adversely affected.

2.6.5 Overall Conclusions

Given the analyses presented in this section, including the cumulative analysis and mitigation measures, as well as the concurrence received from NMFS (NMFS, 2020), we expect incidental effects associated

with the proposed action would be short term and have negligible impacts on marine mammal and sea turtle species.

2.7 Coastal and Marine Birds

2.7.1 Affected Environment

The marine and coastal bird population off southern California is both diverse and complex, being composed of as many as 195 species (Baird, 1993). This community of birds has been described in detail in previous studies and environmental documents (e.g., Sowls et al., 1980; Briggs et al., 1981; 1987; Hunt et al., 1981; Carter et al., 1992; Baird, 1993; Mason et al., 2007). Of the many different types of birds that occur in this area, two groups are generally the most sensitive to the potential impacts of projects on the OCS: seabirds (e.g., ducks, loons, grebes, shearwaters, storm-petrels, cormorants, gulls, terns and alcids) and shorebirds (e.g., plovers and sandpipers). While some of these birds breed in the area, others may spend their non-breeding or "wintering" period there or may simply pass through during migration.

Seabirds: Seabirds can be divided into four major groups based on habitat use, behavior, and/or phylogenetic relationships: nearshore, pelagic, breeding species, and non-breeding gulls and terns.

- Nearshore species generally occupy relatively shallow waters close to shore. While in southern California, these species spend almost their entire time on the water surface. In southern California, nearshore species occur in highest numbers during the winter months; relatively few remain during the summer.
- 2. Pelagic species generally occupy deeper waters than nearshore species and may be found far from shore. These species spend much of their time on the water surface or diving for food. Although the period of highest density varies from species to species, most of the pelagic birds are nonbreeding visitors in southern California.
- 3. Breeding species in the vicinity of the proposed project area nest mainly on the Channel Islands, although a few also nest on the mainland. From 1989-1991, the total breeding seabird population on the Channel Islands was estimated at over 100,000 birds (Carter et al., 1992). Location, numbers of nests and at-sea densities vary greatly from species to species.
- 4. Many gulls and terns, although an important component of southern California avifauna, do not readily fit into any of the above categories. Some are coastal in nature, while others remain far offshore

Shorebirds: In addition to seabirds, there are a number of shorebirds that occupy coastal habitats in the vicinity of the proposed project. More than 40 shorebird species have been recorded in southern California (Garrett and Dunn, 1981; Lehman, 1994); however, only about 24 species occur regularly in the area. Almost all locally occurring shorebirds migrate to southern California from northern breeding areas; very few shorebirds breed in this area. Although the majority of shorebirds occupy coastal wetlands, including estuaries, lagoons, and salt and freshwater marshes, they also utilize other coastal habitats, including sandy beaches, rocky shores, and open ocean. Because of their migratory nature and the fact that few breed in southern California, shorebirds are most abundant in this area from fall through spring; comparatively few shorebirds remain in southern California during the summer months (McCrary and Pierson, 2002).

Several bird species that have the potential to occur within the project area have been afforded protected status by the state and/or federal governments due to declining populations and/or habitats. In addition, all native birds within the area are protected by the Migratory Bird Treaty Act of 1918 (MBTA), which is enforced by the Fish and Wildlife Service (FWS). Special-status marine bird species found within the vicinity of the proposed activities are listed below in Table 2-1.

Table 2.7.1. Special-Status Marine and Coastal Birds Within or Near the Project Area.

Common Name	Scientific Name	Federal Status	State Status		
Brant	Branta bernicla	BMC	SSC		
Light-footed Ridgway's Rail	Rallus obsoletus levipes	Е	Е		
Western Snowy Plover	Charadrius nivosus	T, BCC, BMC	SSC		
Marbled Murrelet	Brachyramphus marmoratus	T,BMC	Е		
Scripps's Murrelet	Synthliboramphus scrippsi	BCC, BMC	T		
Cassin's Auklet	Ptychoramphus aleuticus	BCC, BMC	SSC		
Rhinoceros Auklet	Cerorhinca monocerata		TW		
Tufted Puffin	Fratercula cirrhata		SSC		
California Gull	Larus californicus		TW		
California Least Tern	Sternula antillarum browni	E, BMC	Е		
Elegant Tern	Thalasseus elegans		TW		
Black-footed Albatross	Phoebastria nigripes	BCC, BMC			
Short-tailed Albatross	Phoebastria albatrus	E, BMC	SSC		
Ashy Storm-Petrel	Hydrobates homochroa	BCC, BMC	SSC		
Black Storm-Petrel	Hydrobates melania		SSC		
Hawaiian Petrel	Pterodroma sandwichensis	E, BMC			
Pink-footed Shearwater	Ardenna creatopus	BCC, BMC			
Black-vented Shearwater	Puffinus opisthomelas	BCC, BMC			
Double-crested Cormorant	Phalacrocorax auritus	BMC	TW		
Brown Pelican	Pelecanus occidentalis	DE	DE, FP		

Status: E-Endangered, T-Threatened

DE – Delisted (formerly Endangered), C – Candidate

BCC - Bird of Conservation Concern, BMC - Bird of Management Concern,

SSC - Species of Special Concern, TW - Taxa to Watch, FP - Fully Protected

2.7.2 Impact Analysis

The proposed project as described in Section 1.4 has the potential to impact coastal and marine birds. Several of these species are likely to occur in the vicinity of the project area during the proposed construction period (summer 2020). The distribution and abundance of birds in the project area would largely be affected by ocean temperatures, currents, prey distribution, and season. Impacts to birds with a strictly coastal distribution are not anticipated so those species are not discussed and analyzed, including the federally threatened Western Snowy Plover.

Federal and State Listed Species. Four federal or state listed species have the potential to occur in the project area. The California Least Tern is unlikely to occur in the vicinity of the project area

encompassing the area of platforms Hidalgo, Harvest, and Hermosa. California Least Terns are summer residents that breed along the coast of southern and central California. The species is present in California from mid-April to mid-September and does nest on several beaches in northern Santa Barbara and southern San Luis Obispo Counties. While studies conducted at some of the larger colonies in southern California show that at least 75 percent of all foraging activity during breeding occurs in the ocean (Atwood and Minsky 1983), approximately 90-95 percent of ocean feeding occurred within 1 mile of shore in water depths of 60 feet or less. California Least Terns were rarely seen foraging at distances between 1-2 miles from shore and were never encountered farther than 2 miles offshore (Atwood and Minsky 1983).

Scripps's Murrelets could occur within the vicinity of the project site during their breeding season from January to September, with a peak of abundance between late February and July. Within the United States, this species breeds on San Miguel, Santa Cruz, Anacapa, Santa Barbara, and San Clemente Islands (IUCN 2018). During the breeding season, Scripps's Murrelets are generally concentrated in the Southern California Bight. Their distribution at sea during this time varies based on conditions in the marine environment. They disperse to forage in cool upwelling areas with the greatest densities occurring near Santa Barbara and Anacapa Islands and north of Point Conception along the coast. If any are in the project area, they have the potential to be attracted by lighting during night operations.

The Marbled Murrelet breeds as far south as the Santa Cruz Mountains and is rare in southern California during the non-breeding season (mid-November to mid-April). During the breeding season, birds occasionally disperse south to the waters off San Luis Obispo and northern Santa Barbara Counties. However, Marbled Murrelets are generally found in nearshore waters within a few miles of shore so it is unlikely to occur near the project area, which is approximately 6 nautical miles off the coast. If they were within the project area, they have the potential to be attracted by lighting during night operations.

The Short-tailed Albatross is not expected to occur in the vicinity of the project site due to its rarity and the lack of records in the project vicinity. Most individuals found off California in recent years have been during the fall and early winter with a few records in late winter and early spring (California Birds Record Committee, 2007).

Special Status Bird Species. A number of other special status marine bird species have the potential to occur in the project area during construction activities. Several of these species occur year-round like the Cassin's Auklet, California Gull, Double-crested Cormorant, and Brown Pelican; although they can be more common during some seasons than others. Other species could occur in the project area seasonally.

Impacting Factors. The primary impacting factor that may affect marine birds from the proposed project is artificial lighting associated with the well conductor removal activities.

The holding or trapping effect of bright, artificial lighting can deplete the energy reserves of migrating birds, resulting in diminished survival and reproduction. For example, light entrapment may delay migrating birds from reaching breeding or foraging grounds or leave them too weak to forage or escape predation. Seabirds have been observed to continuously circle platforms until exhausted, whereupon

they fall to the ocean or land on the platforms (Montevecchi, 2006; Wolf, 2007). Similarly, light entrapment may negatively affect breeding seabirds by increasing their time away from their nests, leaving the nests vulnerable to predation for longer periods of time, as well as causing parent chick separation of at-sea birds. In addition, time and energy spent circling lights may impede a bird's ability to successfully forage for enough food to feed their young.

Although lights associated with the offshore oil platforms off southern California do appear to attract seabirds, it is not known whether or to what extent such attraction disrupts migration or foraging behavior. Specifically, although the Point Arguello Platforms have been operating for over 20 years, there has been no indication that platform lighting has significantly affected any seabird species. A BOEM study that assessed bird interactions with offshore petroleum production platforms in the San Pedro Basin, Santa Barbara Channel, and Santa Maria Basin found no incidence of light disorientation or light entrapment by nocturnally migrating birds during 524 hours of nighttime observations (Johnson et al. 2011).

Birds found within the vicinity of the proposed operations may be affected by lighting of the work area during nighttime operations. The tower to be used for the well conductor extraction process is approximately one-half of the size of a typical full-sized drill rig that has been used at the Point Arguello platforms during the life of platform operations. Lighting on the well extraction tower is distributed over the approximately 90-foot height and the deck conductor trough is at an elevation about 6 feet above the main deck. Total lighting wattage (2880 W) is lower than the established baseline for these operations and there will be no incremental lighting impacts from the conductor removal project.

While the project is not expected to increase lighting levels above the current baseline, night operations may attract bird species that are susceptible to artificial light attraction. In some cases, a bird may strike a work vessel or the platform leading to injury or death. Federally endangered or threatened birds are not expected to occur in the project area, and it is highly unlikely that any would be affected by the proposed activities. However, several special-status species, including the Ashy Storm-Petrel and the California threatened Scripps's Murrelet, may occur in the project vicinity and could be attracted by vessel lighting. Fledgling storm-petrels, shearwaters, and some alcids are more attracted to artificial lights than are adults and are particularly vulnerable when they are dispersing away from their natal areas.

Freeport provided the following coastal and marine bird protection measures as part of their application submittal to minimize the effects of project-related artificial lighting on birds:

- Lighting will be directed inboard and downward to reduce the potential for seabirds to be attracted
 to the work area. Shielding and directing lights in all work areas so that minimal additional light is
 shown outside the work area;
- The lighted work areas will be routinely inspected for birds that may have been attracted to the increased artificial lighting;
- If an injured bird is discovered on the platform, the bird will be transported on the next returning
 work vessel to an approved wildlife care facility and the incident reported to the BSEE
 Environmental Enforcement Office in the Pacific Region; and

A log of all birds found onboard the platform that may have been attracted by the addition of
increased levels of artificial light will be maintained with the status and health of birds on retrieval
and release. A daily report of birds found will be reported to the BSEE Environmental Enforcement
Office in the Pacific Region. The log will be provided to BSEE when the proposed project has been
completed.

2.7.3 Conclusion

Considering both the affected environment and the potential impacting factors of the proposed action, we conclude that this project would have no significant impacts to marine birds and no effects to federally listed species including the Short-tailed Albatross, California Least Tern and Marbled Murrelet. The state listed Scripps's Murrelet could occur in the vicinity of the proposed project and, if present, could be attracted to the area at night by project-related lighting. However, based on the artificial lighting levels of the project, which would not exceed the current baseline, and the proposed mitigations to reduce the effects of artificial lighting on birds, we believe that effects to the species would not be significant. If the project occurs prior to the fledging period of the marine bird species breeding on the Channel Islands, the possibility of impacts from light attraction would be reduced further.

2.7.4 Cumulative Analysis

Section 1.6 describes the projects and activities considered in the cumulative analysis for the proposed project. Possible sources of cumulative impacts specific to marine birds are those that introduce more artificial lighting and generate attenuated noise in excess of 90 dB near nesting, roosting, and feeding areas. Sources of cumulative impacts include ongoing and proposed oil and gas activities in Federal and State waters, marine shipping and tinkering, and commercial fishing vessels that use bright lights to attract fish or squid to the surface. Potential cumulative impacts are discussed below.

Cumulative impacts related to ongoing offshore oil and gas activities that may have long-term effects on marine birds are oil spills, operations-generated noise, and night lighting. These impacts have occurred or may occur from existing federal and state projects. The platforms off southern California are far enough from marine bird nesting areas that attenuated noise should not reach levels that could disturb nesting activities. If noise near the platforms reached levels in excess of 90 dB, birds would likely avoid the area and are not likely to suffer harm as a result. The effects of platform and vessel lighting on marine birds are poorly documented in southern California, but incidental observations and carcasses salvaged from platforms suggest that there are some effects related to artificial lighting. While there is a potential for artificial lighting effects as a result of the proposed project, the artificial lighting levels and the project-specific mitigations proposed by Freeport should ensure that the project does not result in an increase to cumulative impacts.

Cumulative Conclusion. Because of the temporary and relatively minor nature of well conductor removal activities at Platforms Hidalgo, Harvest, and Hermosa, noise and lighting effects on marine birds are not considered significant new cumulative impacts. The impact from artificial lighting and

project-generated noise from the proposed activities would only contribute an incremental and insignificant impact to marine birds.

2.7.5 Overall Conclusion

Artificial lighting associated with night operations could attract marine birds to the project area, several of which have special-status designations. While the potential for marine birds to be attracted to the area is unpredictable and highly influenced by weather, time of year, and species-specific factors, the implementation of mitigation measures identified in this EA to reduce the effects of artificial lighting on coastal and marine birds is expected to result in these effects being insignificant.

2.8 Commercial Fishing

2.8.1 Affected Environment

Platforms Harvest, Hermosa, and Hidalgo, are located at depths of 675 ft (206 m), 603 ft (184 m), and 430 ft (131 m), respectively, in the southern Santa Maria Basin offshore Santa Barbara County, California. Most of the fishers that use fishing grounds near these platforms likely hail from the port complexes associated with Morro Bay or Santa Barbara. Dominant species that are harvested in this geographic area, depth zone and habitats are likely Pacific groundfishes and coastal pelagic species (CDFW, 2019). Offshore, gear used to harvest these species include trawl, hook-and-line, longline, handline, stick gear, troll, hand rake, purse seine, drum seine, trap, and drift and set gill nets.

Inclement weather conditions prevail in the project area. Strong winds, rough waves and foggy conditions often make the project area hazardous for marine vessels, and it is the location for several well-known maritime disasters. Being relatively isolated from ports and piers, and having few coastal access points, the project area is one of the more inaccessible regions along the California Coast. Together, these hazardous and isolated conditions contribute to the low fish harvest rates found in the project region. Scholtz et al. (2006) conducted interviews with commercial fishermen to determine the relative importance of fishing grounds along the central California Coast from Pidgeon Point to Point Conception and documented that the project area was of low importance compared to other areas. Stephens et al. (2006) reviewed National Marine Fisheries Service triennial trawl data for the Point Conception area (just south of Point Arguello) and found that there was little evidence of long-term declines for most deeper shelf and slope fish species, which suggests that the area is only lightly fished.

2.8.2 Impact Analysis

The proposed activities associated with conductor pipe removal will primarily be confined to the existing platform footprint. Since very little, if any, fishing activity occurs next to oil platforms, the proposed activities are not expected to have a detectable impact to commercial fisheries.

Freeport estimates that there will be approximately one trip by a marine vessel every 3 days to haul materials and supplies. The majority of boat trips are not extra trips associated with this project but are part of the existing schedule of trips required for ongoing operations. Freeport is actively participating in the Joint Oil/Fisheries Liaison Office (JOFLO), which exists to mediate any potential space-use conflicts between the offshore and commercial fishing industries. The staff from JOFLO have been

briefed on the project and have previously met with vessel support staff to ensure clear understanding of the approved vessel traffic corridors and techniques used to avoid fishing operations. Given these considerations, it is unlikely the proposed project will have a detectable impact on commercial fishing operations.

2.8.3 Conclusion

In summary, the project proposed by Freeport to remove conductor pipes at Platforms Harvest, Hermosa, and Hidalgo would have minimal adverse effects on commercial fishing operations in the local or regional area. Freeport will communicate with the Joint-Oil Fisheries Liaison Office to minimize any unforeseen conflicts that could arise during project operations.

2.8.4 Cumulative Analysis

Federal and State oil and gas activities considered in this analysis include the drilling of new wells within existing leases from existing Pacific OCS platforms, exploration, well abandonment, and future decommissioning. However, no proposals are anticipated for either exploration, well abandonment or decommissioning of platforms are reasonably foreseeable at this time.

Planned activities proposed by the project are not expected to have detectable effects to commercial fishing.

2.9 Environmental Justice

The effects on minority and low-income populations were considered for this analysis in accordance with Executive Order 12898 (*Federal Register*, 1994) and the Council of Environmental Quality's (CEQ) Environmental Justice Guidance Under the National Environmental Policy Act (CEQ, 1997). The populated areas that may be affected by the proposed project are the staging areas located at the Port of Los Angeles (POLA), Port of Long Beach (POLB), and Port Hueneme, and the immediately surrounding communities. Minority and low-income populations in these areas were identified using Council on Environmental Quality guidance for agencies. U.S. Census Bureau and other demographic data sources indicate that relatively high-percentage minority and low-income populations are present in the POLA/POLB and Port Hueneme areas. However, due to the limited scope and short duration of proposed project activities and personnel at the staging areas, the project is not expected to cause any significant adverse effects in the Port of Los Angeles, Port of Long Beach, or Port Hueneme areas or surrounding communities. Therefore, no significant disproportionately high adverse human health or environmental effects on minority and low-income populations are expected.

3.0 ALTERNATIVES TO THE PROPOSED PROJECT

3.1 No Action Alternative

BSEE is required to evaluate the No Action Alternative per CEQ NEPA regulations (CFR. § 1502.14). The No Action Alternative serves as a baseline to compare the impacts of the Proposed Action.

Under this alternative, Freeport would not remove the well conductors and casings and not be able to conduct permanent well abandonment operations on the Point Arguello Platforms per BSEE regulatory requirements to remove the facilities at the end of their economic life. None of the impacts expected to result from the well conductor removal activities would occur. The purpose and need for the proposed action would not be achieved. Without the ability to remove the well conductors and casings on

Platforms Harvest, Hidalgo and Hermosa; Freeport would not be able to fully decommission their facilities as is required under the OCS Lands Act. Thus, the removal of the well conductors and casings from the Arguello facilities is critical to the full removal of the structure from federal waters and decommissioning of the facilities at the end of their economic life. No other alternatives were considered for this EA.

4.0 CONSULTATION, COORDINATION and COMMUNICATION

This section describes the consultation and coordination process conducted by the BOEM in the development of this EA as well as key points of communication with other agencies and between Freeport and other agencies. The process was designed to disseminate and share information among interested parties, promote dialogue and communication among those parties, and facilitate interagency planning and coordination.

Three types of consultation, coordination, and communication were undertaken for this EA:

- 1. Informal consultations with FWS and NMFS related to ESA, MMPA, and EFH.
- 2. Coordination and communication with other Federal, State, and local agencies; and
- 3. Other key communications.

Informal consultations with FWS and NMFS. Informal consultations on Endangered and Protected Species per ESA and MMPA, respectively, were conducted because of the 180 day duration of time needed for the project including transit times approximately every 3 days to the Ports of Hueneme and Long Beach, and the support vessel will utilize dynamic positioning and other vessel speed reductions currently in-place. In addition, an informal EFH assessment and review was conducted per the Magnuson-Stevens Fishery Conservation and Management Act.

<u>FWS</u>. An analysis of the project was conducted and a "No Effect' determination was concluded by BOEM that the activities proposed by Freeport to remove the well conductors on the Point Arguello facilities would have no effect on protected species under the jurisdiction of the USFWS.

NOAA - NMFS. Staff provided project descriptions and information to NMFS on November 1, 2019 via e-mail requesting NMFS concurrence with BOEM's conclusion on the minimal effects of the proposed activities on EFH. Included in that submittal was BOEM's analysis of the EFH would have minimal adverse effects on EFH and would be temporary in nature regarding the reduction of platform infrastructure from removal of the conductors, underwater sound measurements, marine vessels and artificial night-time lighting. Staff followed up on November 13, 2019 with a subsequent voice mail message. On November 25, 2019, an e-mail response was received from NMFS stating their concurrence with the BOEM assessment of impacts to EFH and no additional conservation measures are required.

BOEM additionally provided a Biological Evaluation on December 17, 2019 to NMFS describing the proposed project for concurrence with BOEM's conclusion that the Freeport proposed well conductor removal project at the Point Arguello facilities would not likely to adversely affect marine mammals or other protected species. BOEM informally requested a concurrence from NMFS with BOEM's conclusion that the proposed Freeport well conductor removal project would have minimal adverse effects on marine mammals and other protected species and no additional marine mammal conservation measures are proposed. On June 15, 2020, a letter of concurrence was received from NMFS stating their

concurrence with the BOEM assessment and proposed monitoring that the project will not adversely affect listed species.

Coordination and communication with other Federal, State, and local agencies. The following agencies provided permits to Freeport. The permitting processes involved coordination and communication with BOEM.

<u>Army Corps of Engineers (USACE)</u>. It was determined that the project does not require a Rivers and Harbors Act Section 10 authorization (Section 1.3).

Santa Barbara County Air Pollution Control District (SBCAPCD). All marine vessels and equipment utilized for the well conductor removal activities are presently under existing Permits to Operate (PTO) issued by the SBCAPCD and no new modifications are required to current air permits. In addition to the PTO, Freeport is required to comply with all specifications within the updated Boat Monitoring and Reporting plan for the M/V Harvey Challenger to meet emission and reporting requirements of the PTO permit for marine vessels.

Other Key Communications. No other key points of communication were conducted for this analysis.

5.0 LIST OF PREPARERS

BOEM, Pacific Office of the Environment

Mark Eckenrode Document Coordinator, Air Quality Specialist

Lisa Gilbane Benthic Biologist
Susan Zaleski Oceanographer
Desray Reeb Marine Biologist
David Pereksta Avian Biologist
Donna Schroeder Fisheries Biologist

Justin Pearce Environmental Protection Specialist Katsumi Keeler Environmental Protection Specialist

6.0 REFERENCES

Allen, L.G., Pondella, D.J. and Horn, M.H. eds., 2006. The ecology of marine fishes: California and adjacent waters. Univ of California Press.

Argonne National Laboratory. 2019. Environmental Setting of the Southern California OCS Planning Area. US Department of the Interior, Bureau of Ocean Energy Management. OCS Report BOEM 2019-038.

Arthur D. Little Inc. (ADL). 1984. Point Arguello Field and Gaviota Processing Facility Area Study and Chevron/Texaco Development Plans EIS/EIR. Prepared for the County of Santa Barbara, U.S. Minerals Management Service, California State Lands Commission, California Coastal Commission, and California Secretary of Environmental Affairs. Prepared by Arthur D. Little, Santa Barbara, CA.

Atwood, J.L. and D.E. Minsky. 1983. Least tern foraging ecology at three major California breeding colonies. Western Birds 14:57-72.

Baird, P.H. 1993. Birds. Pp. 541-603 in: M.D. Dailey, D.J. Reish, and J.W. Anderson (eds.). Ecology of the Southern California Bight: A Synthesis and Interpretation. Berkeley, CA: University of California Press.

Battelle. 1991. California OCS Phase II Monitoring Program. Final Report. Report submitted to the U.S. Department of the Interior, Minerals Management Service under contract No. 14-12-0001-30262. MMS OCS Study 91-0083.

Briggs, K.T., E.W. Chu, D.B. Lewis, W.B. Tyler, R.L. Pitman, and G.L. Hunt, Jr. 1981. Distribution, numbers, and seasonal status of seabirds of the Southern California Bight. Pp. 1-399, Book I, Part 111. Investigators' reports, summary of marine mammal and seabird surveys of the Southern California Bight area, 1975- 1978. Publ. #PB-8 1-248-205, U.S. National Tech. Info Serv., Springfield, VA.

Briggs, K. T., W. B. Tyler, D. B. Lewis, and D. R. Carlson. 1987. Bird communities at sea off California: 1975-1983. Studies in Avian Biology, No. 11. 74 pp.

Burkett, E.E., N.A. Rojek, A.E. Henry, M.J. Fluharty, L. Comrack, P.R. Kelly, A.C. Mahaney, and K. M. Fien. 2003. Report to the California Fish and Game Commission: Status review of Xantus' murrelet (Synthliboramphus hypoleucus) in California. Calif. Dept. of Fish and Game, Habitat Conservation Planning Branch Status Report 2003-01. 96 pp+appendices.

Burton, R.S., 1998. Intraspecific phylogeography across the Point Conception biogeographic boundary. Evolution, 52(3), pp.734-745.

California Birds Record Committee (Hamilton, R.A., M.A. Patten, and R.A. Erickson, editors). 2007. Rare Birds of California. Western Field Ornithologists. Camarillo, CA.

California Department of Fish and Wildlife (CDFW) 2019. Final California Commercial Landings. https://www.wildlife.ca.gov/Fishing/Commercial/Landings. Downloaded November 1, 2019.

Callier, M.D., C.W. McKindsey, G. Desrosiers. 2007. Multi-scale spatial variations in benthic sediment geochemistry and macrofaunal communities under a suspended mussel culture. Mar Ecol Prog Ser 348:013-115.

Carter, H.R., G.J. McChesney, D.L. Jaques, C.S. Strong, M.W. Parker, J.E. Takekawa, D.L. Jory, and D.L. Whitworth. 1992. Breeding populations of seabirds in California, 1989-1991. Vols. 1 and 2. Report to US Department of the Interior, Minerals Management Service, Washington, D.C. Prepared under Inter-agency Agreement 14-12-001-30456.

CDFG. 2008. California Marine Life Protection Act: Master Plan for Marine Protected Areas. Approved February 2008. http://www.dfg.ca.gov/mlpa/, referenced January 24, 2013.

Coats, D. 1994. Deposition of drilling particulates off Point Conception, CA. Mar. Env. Rev. 37:95-127. Dames and Moore. 1982. Site Specific Marine Biological Survey of Chevron Exploration Leases OCS-P 0446, 0447, 0450, 0451, 0452.

Council on Environmental Quality. 1997. Environmental Justice. Guidance under the National Environmental Policy Act, December 10, 1997. https://www.epa.gov/sites/production/files/2015-02/documents/ej_guidance_nepa_ceq1297.pdf. Accessed October 1, 2019.

Dailey, M.D., J. W. Anderson, D.J. Reish, and D.S. Gorsline. 1993. The Southern California Bight: Background and Setting, in: Dailey, M.D., D. Reish, and J. Anderson, eds. 1996. M.D. Dailey, D.J.

Reish, and J.W. Anderson (eds.), Ecology of the Southern California Bight: A Synthesis and Interpretation, University of California Press, pp. 1 – 18.

Dames and Moore. 1983. Site-specific biological survey, Chevron Platform Hermosa project, western Santa Barbara Channel. Report to Chevron, USA, Inc.

de Margerie, S. (1989). Modeling Drill Cutting Discharges. New York: Elsevier Applied Science.

Diener, D.R. and A.L. Lissner. 1995. Long-term variability of hard-bottom epifaunal communities: effects from offshore oil and gas production and development. *In:* SAIC and MEC. Appendix D. Monitoring assessment of long-term changes in biological communities in the Santa Maria Basin: Phase III. Final Report OCS Study MMS 95-0049. Submitted to the US Department of the Interior, MMS, Camarillo, CA.

Eganhouse, R.P. and M.I. Venkatesan. 1993. The Southern California Bight: Background and Setting, in: Dailey, M.D., D. Reish, and J. Anderson, eds. 1996. M.D. Dailey, D.J. Reish, and J.W. Anderson (eds.), Chemical Oceanography and Geochemistry, University of California Press, pp. 71 – 189.

Grant, J., A. Hatcher, D.B. Scott, P. Pocklington, C.T. Schafer, G.V. Winters. 1995. A multidisciplinary approach to evaluating impacts of shellfish aquaculture on benthic communities. Estuaries 18(1A): 124-144.

Federal Register. 1994. Executive Order 12898 – Federal Actions to Address Environmental Justice in Minority Populations and Low Income Populations. February 16, 1994. 59 FR 32, pp. unknown. http://www.gpo.gov/fdsys/pkg/FR-1994-02-16/html/94-3685.htm. Accessed October 1, 2019.

Garrett, K., and J. Dunn. 1981. Birds of southern California: status and distribution. Los Angeles Audubon Society, Los Angeles, CA. 408 pp.

Hardin, D.D., J.T. Toal, T. Parr, P. Wilde, and K. Dorsey. 1994. Spatial Variation in Hard-Bottom Epifauna in the Santa Maria Basin, California: The Importance of Physical Factors. Marine Environmental Research 37: 165-193.

Harms, S. and C. Winant (1998). "Characteristic patterns of the circulation in the Santa Barbara Channel." Journal of Geophysical Research 103(C2): 3041-3065.

Hickey, B.M. 1993. The Southern California Bight: Background and Setting, in: Dailey, M.D., D. Reish, and J. Anderson, eds. 1996. M.D. Dailey, D.J. Reish, and J.W. Anderson (eds.), Physical Oceanography, University of California Press, pp. 19 – 70.

Hickey, B. M., E. L. Dobbins, and S. E. Allen. 2003. Local and remote forcing of currents and temperature in the central southern California bight. Journal of Geophysical Research 108(C3), 3081.

Hofmann GE, Smith JE, Johnson KS, Send U, Levin LA, et al. (2011) High-Frequency Dynamics of Ocean pH: A Multi-Ecosystem Comparison. PLoS ONE 6(12): e28983. doi:10.1371/journal.pone.0028983

Hunt, G.L., Jr., R.L. Pitman, M. Naughton, K. Winnett, A Newman, P.R. Kelly, and K.T. Briggs. 1981. Distribution, status, reproductive ecology, and foraging habits of breeding seabirds. Summary of marine mammal and seabird surveys of the Southern California Bight area, 1975-1978. Publ. #PB-8 1-248-205, U.S. National Tech. Info Serv., Springfield, VA.

Hyland, J. E. Baptiste, J. Campbell, J. Kennedy, R. Kropp, C. Robinson and S. Williams. 1990. Macroinfaunal infaunal assemblages in the Santa Maria Basin off the coast of southern California. In: M. Steinhauer and E. Imamura (eds.). California OCS Phase II Monitoring Program, Year III Annual Report. Prepared for the US Department of the Interior, Minerals Management Service, Camarillo, Ca.

Hyland, J., E, Babtiste, J. Campbell, J. Kennedy, R. Kropp, S. Williams. 1991. Macroinfaunal communities of the Santa Maria Basin on the California outer continental shelf and slope. Marine Ecology-Progress Series 78(2): 147-161.

IUCN 2018. International Union for Conservation of Nature's Red List of Threatened Species. Availbale at: https://www.iucnredlist.org/

Johnson, J.A., J. Storrer, K. Fahy, and B. Reitherman. 2011. Determining the Potential Effects of Artificial Lighting From Pacific Outer Continental Shelf (POCS) Region Oil and Gas Facilities on Migrating Birds. Prepared by Applied Marine Sciences, Inc. and Storrer Environmental Services for the U.S. Department of the Interior, Bureau of Ocean Energy Management, Regulations and Enforcement. Camarillo, CA. OCS Study BOEMRE 2011-047.

Jones, D. O. B., Wigham, B. D., Hudson, I. R., & Bett, B. J. (2007). Anthropogenic disturbance of deep-sea megabenthic assemblages: a study with remotely operated vehicles in the Faroe-Shetland Channel, NE Atlantic. Marine Biology, 151(5), 1731-1741. doi:10.1007/s00227-007-0606-3

Lehman, P. 1994. The birds of Santa Barbara County, California. Vertebrate Museum, Univ. California, Santa Barbara, CA. 337 pp.

Love, M.S., Claisse, J.T. and Roeper, A., 2019. An analysis of the fish assemblages around 23 oil and gas platforms off California with comparisons with natural habitats. Bulletin of Marine Science, 95(4), pp.477-514.

Love M.S., M.M. Nishimoto, L. Snook, L. Kui. 2019. An analysis of the sessile, structure-forming invertebrates living on California oil and gas platforms. Bull Mar Sci. 95(4):583-596.

Lynn, R. J., K. A. Bliss and L. E. Eber, 1982. Vertical and horizontal distributions of seasonal mean temperature, salinity, sigma-t, stability, dynamic height, oxygen, and oxygen saturation in the California Current, 1950-1978. Cal COFI Atlas 30.

Mason, J. W., G.J. McChesney, W.R. McIver, H.R. Carter, J.Y. Takekawa, R.T. Golightly, J.T. Ackerman, D.L. Orthmeyer, W.M. Perry, J.L. Yee, M.O. Pierson, and M.D. McCrary, 2007. At-sea distribution and abundance of seabirds off southern California: a 20-year comparison. Studies in Avian Biology, No. 33. 95 pp.

McCrary, Michael, D., and Pierson, M, O. 2002. Shorebird abundance and distribution on beaches of Ventura County, California. U.S. Dept. of Interior Minerals Management Service, Pacific OCS Region. OCS Study MMS 2000-010. March, 73p.

MEC Analytical Systems and Sea Surveyor. 2003. An Assessment and Physical Characterization of Shell Mounds Associated with Outer Continental Shelf Platforms Located in the Santa Barbara Channel and Santa Maria Basin, California Nekton, Inc. 1981. A biological survey of a hard-bottom feature, Santa Maria Basin, CA. Report to ARCO Oil and Gas Company.

Meyer-Gutbrod, E.L., Love, M.S., Claisse, J.T., Page, H.M., Schroeder, D.M. and Miller, R.J., 2019. Decommissioning impacts on biotic assemblages associated with shell mounds beneath southern California offshore oil and gas platforms. Bulletin of Marine Science, 95(4), pp.683-702.

MMS. 1992. Proposed comprehensive Outer Continental Shelf natural gas and oil resource management program for 1992-1997. Environmental Impact Statement. MMS 92-0004.

MMS. 1995. Outer Continental Shelf natural gas and oil resource management program: Cumulative Effects, 1987-1991. U.S. Department of the Interior, Minerals Management Service, Herndon, Virginia. MMS 95-0007.

MMS. 1996. Final Environmental Impact Statement, Outer Continental Shelf Oil & Gas Leasing Program: 1997-2002. U.S. Department of the Interior, Minerals Management Service, Herndon, Virginia.

Montevecchi, W.A. 2006. Influences of artificial light on marine birds. Pp 94-113. In: Rich, C. and T. Longcore (eds.) Ecological Consequences of Artificial Night Lighting. Island Press. Washington, D.C.

National Marine Fisheries Service (NMFS). June, 2020. Letter of Concurrence.

Nekton and Kinnetic Laboratories. 1983. Site-specific faunal characterization survey for Platform Harvest, OCS lease P 0315, Point Conception, CA. Report to Texaco, USA.

Nezlin, N. P., P. M. DiGiacomo, S. B. Weisburg, D. W. Diehl, J. A. Warrick, M. J. Mengel, B. H. Jones, K. M. Reifel, S. C. Johnson, J. C. Ohlmann, L. Washburn, E. J. Terrill. 2007. Southern California Bight 2003 Regional Monitoring Program: V. Water Quality. i-157.

Nezlin, N. P. and P. M. DiGiacomo. 2005. Satellite ocean color observations of stormwater runoff plumes along the San Pedro Shelf (southern California) during 1997–2003. Continental Shelf Research 25:1692–1711.

NOAA Technical Memorandum NMFS AFSC-323. Seattle, WA: National Marine Mammal Laboratory.

Occupational Safety and Health Administration. 2013. Technical Memorandum. Section 111, Chapter 5: B.5. https://www.osha.gov/dts/osta/otm/new_noise/#whatisnoise, referenced October 9, 2019.

Page H.M., S.F. Zaleski, R.J. Miller, J.E. Dugan, D.M. Schroeder, B. Doheny. 2019. Regional patterns in shallow water invertebrate assemblages on offshore oil and gas platforms along the Pacific continental shelf. Bull Mar Sci. 95(4):617-639.

Pangerc, T., Robinson, S., Theobald, P. and Galley, L., 2016, July. Underwater sound measurement data during diamond wire cutting: First description of radiated noise. In Proceedings of Meetings on Acoustics 4ENAL (Vol. 27, No. 1, p. 040012). ASA.

Pappachan, B.K., W. Caesarendra, T. Tjahjowidodo, and T. Wijaya. 2017. Frequency Domain Analysis of Sensor Data for Event Classification in Real-Time Robot Assisted Deburring. Sensors. 17(1247):1-18.

Peterson C.H., M.C. Kinnicutt II, R.H. Green, P. Montagna, D.E. Harper Jr, E.N. Powell, P.F. Roscigno 1996. Ecological consequences of environmental perturbations associated with offshore hydrocarbon production: a perspective on long-term exposures in the Gulf of Mexico. Canadian Journal of Fisheries and Aquatic Sciences 53:2637-2654.

Plains Exploration and Production Company (PXP). 2012. Revisions to the Platform Hidalgo Development and Production Plan to Include Development of the Western Half NW/4 of Lease OCS-P 0450, Report, Accompanying Information Volume, and Attachments. Project http://boem.gov/Oil-and-Gas-Energy-Program/Leasing/Regional-Leasing/Pacific-Region/Arguello-DPP.aspx.

Port of Long Beach (POLB). 2019. Port of Long Beach, Draft Master Plan Air Emission Inventory. http://www.polb.com/civica/filebank/blobdload.asp?BlobID=15173 referenced October 30, 2019.

SAIC and MEC. 1995. Appendix A: Physical Oceanography (Currents, Waves, Tides, Winds, Satellite Imagery, Physical Measurements Arrays, and Particle Transport Modeling) In: Minerals Management Service. 1995. Monitoring Assessment of Long-Term Changes in Biological Communities in the Santa Maria Basin: Phase III, Final Report. Report submitted to the U.S. Department of the Interior, Minerals Management Service/National Biological Service, Under Contract No. 14-35-0001-30584. OCS Study MMS 95-0049.

Schaanning M.T., H.C. Trannum, S. Øxnevad, J. Carroll, and T. Bakke. 2008. Effects of drill cuttings on biogeochemical fluxes and macrobenthos of marine sediments. Journal of Experimental Marine Biology and Ecology 361, 49–57.

Schiff, K. C., M. J. Allen, E. Y. Zeng and S. M. Bay. 2000. Southern California. Marine Pollution Bulletin 41:76-93.

Scholz, A., C. Steinback, and M. Mertens. 2006. Commercial fishing grounds and their relative importance off the Central Coast of California. Report submitted to the California Marine Life Protection Act Initiative, April 20, 2006.

SCCRWP, 2003. Southern California Coastal Water Research Project. Annual Report, 2001-2002.

Southern California Coastal Water Research Project (SCCWRP). 1973. Technical Report 010.Sowls, A.L., A.R. Degange, J.W. Nelson, and G.S. Lester. 1980. Catalog of California seabird colonies.

U.S. Dept. Interior, Fish and Wildlife Serv. Rpt. FWS/OBS-80-37.

Steinhauer, M., E. Crecelius, W. Steinhauer 1994. Temporal and spatial changes in the concentrations of hydrocarbons and trace metals in the vicinity of an offshore oil-production platform." Marine Environmental Research 37(2): 129-163.

Trannum, H. C., H. C. Nilsson, M.T. Schaanning, S. Øxnevad. 2009. Effects of sedimentation from water-based drill cuttings and natural sediment on benthic macrofaunal community structure and ecosystem processes. Journal of Experimental Marine Biology and Ecology 383(2) 111-121.

Stephens, J., Wendt, D., Wilson-Vandenberg, D., Carroll, J., Nakamura, R., Nakada, E., Reinecke, S. and Wilson, J., 2006. Rockfish Resources of the South Central California Coast: analysis of the resource from partyboat data, 1980-2005. The California Cooperative Oceanic Fisheries Investigations Reports, 47.

U.S. Navy. 2002. Vessel Traffic Separation Scheme.

Warrick, J. A., P. M. DiGiacomo, S. B. Weisberg, N. P. Nezlin, M. Mengel, B. H. Jones, J. C. Ohlmann, L. Washburn, E. J. Terrill, and K. L. Farnsworth. 2007. River plume patterns and dynamics within the Southern California Bight. Continental Shelf Research 27:2427–2448.

Wiese, F.K., W.A. Montevecchi, G.K. Davoren, F. Huettmann, A.W. Diamond, and J. Linke. 2001. Seabirds at risk around offshore oil platforms in the North-west Atlantic. Marine Pollution Bulletin 42:1285-1290.

Wolf, S. 2007. Petition to list the Ashy Storm-Petrel (*Oceanodroma homochroa*) as a threatened or endangered species under the Endangered Species Act. Center for Biological Diversity, Fallbrook, California. 51 p.

Appendix A - Air Emission Estimates

Summary of Peak Emissions by Platform and Activity

Activity/Platform/Emi	i N		R			С			S				Р				Р							
	lbs/	lbs/d	tons/qt	tons/	lbs/	lbs/d	tons/	tons/	lbs/	lbs/d	tons/	tons/	lbs/	lbs/d	tons/	tons/	lbs/	lbs/d	tons/	tons/	lbs/	lbs/d	tons/	tons/
1. Platforms Project Platform Hidalgo																								
Conductor Removal	0.3	5.29	0.24	0.33	0.04		0.0	0.0	0.25	3.48	0.1	0.2	0.02	0.21	0.0	0.01	0.0	0.08	0.0		0.01	0.08	0.0	0.00
Ancillary Equipment	0.3	2.86	0.05	0.05	0.17	1.33	0.0	0.0	3.10	24.76	0.4	0.4	0.25	2.00	0.0	0.04	0.0	0.10	0.0	0.0	0.01	0.10	0.0	0.00
Total Platform Hidalan	0.7 ₄	8.14	0.29	0.38	0.21	1.89	0.05	0.06	3.35	28.25	0.59	0.65	0.27	2.21	0.04	0.05	0.02	0.17	0.01	0.01	0.02	0.17	0.01	0.01
Platform Harvest																								
Conductor Removal	0.4	6.70	0.30	0.42	0.01	0.13	0.0	0.0	0.13	1.78	0.0	0.1	0.02	0.22	0.0	0.01	0.0	0.08	0.0	0.0	0.01	0.08	0.0	0.00
Ancillary Equipment	0.3	2.86	0.05	0.05	0.17	1.33	0.0	0.0	3.10	24.76	0.4	0.4	0.25	2.00	0.0	0.04	0.0	0.10	0.0	0.0	0.01	0.10	0.0	0.00
Total Platform Harvest	0.8 5	9.56	0.35	0.47	0.18	1.46	0.03	0.03	3.23	26.55	0.51	0.54	0.27	2.22	0.04	0.05	0.02	0.17	0.01	0.01	0.02	0.17	0.01	0.01
Platform Hermosa																								
Conductor Removal	0.3	5.29	0.24	0.33	0.04	0.55	0.0	0.0	0.25	3.48	0.1	0.2	0.02	0.21	0.0	0.01	0.0	0.08	0.0	0.0	0.01	0.08	0.0	0.00
Ancillary Equipment	0.3	2.86	0.05	0.05	0.17	1.33	0.0	0.0	3.10	24.76	0.4	0.4	0.25	2.00	0.0	0.04	0.0	0.10	0.0	0.0	0.01	0.10	0.0	0.00
Total Platform	0.7 1	8.14	0.29	0.38	0.21	1.89	0.05	0.06	3.35	28.25	0.59	0.65	0.27	2.21	0.04	0.05	0.02	0.17	0.01	0.01	0.02	0.17	0.01	0.01
Supply Boats A																								
Port Hueneme to	32.1	112.4	0.17	1.40	2.95	10.31	0.0	0.0	19.1	67.06	0.2	0.4	0.05	0.17	0.0	0.00	5.0	17.49	0.0	0.1	4.80	16.79	0.0	0.10
SB County Line to	32.1	353.3	0.53	1.06	2.95	32.41	0.0	0.0	19.1	210.7	0.2	0.4	0.05	0.53	0.0	0.00	5.0	54.97	0.0	0.1	4.80	52.77	0.0	0.11
Platforms	2	2					વ	6	R	5	1	2			Λ		Λ		5	1			-5	
2. Equipment																								
Trucking to Port	23.7	571.0	0.20	0.81	5.45	130.9 n	0.0 5	0.1 q	25.2	605.3	0.2	0.8 R	0.11	2.61	0.0	0.00	1.7 4	41.75	0.0	0.0 R	1.74	41.75	0.0	0.06
From Port Hueneme B																								
Port Hueneme to	32.1	112.4	0.11	0.11	2.95	10.31	0.0	0.0	19.1	67.06	0.0	0.0	0.05	0.17	0.0	0.00	5.0	17.49	0.0	0.0	4.80	16.79	0.0	0.02
SB County Line to	32.1	353.3	0.35	0.35	2.95	32.41	0.0	0.0	19.1	210.7	0.2	0.2	0.05	0.53	0.0	0.00	5.0	54.97	0.0	0.0	4.80	52.77	0.0	0.05
Diatforme	2	2					2	3	R	5	1	1			0		Λ		5	5			- 5	
Interplatiorm ^{C,D}	32.1	118.9 1	0.12	0.24	2.95	9.80	0.0	0.0	19.1 6	89.08	0.0 9	0.1 8	0.05	0.20	0.0	0.00	5.0 n	12.92	0.0	0.0	4.80	12.40	0.0	0.02
3. Conductor &																								
Long Beach & Port	32.1	554.0	8.31	19.39	2.95	55.27	0.8	0.8	19.1	257.6	3.8	3.8	0.05	0.72	0.0	0.01	5.0	108.5	1.6	1.6	4.80	104.2	1.5	1.56
Platforms to SB County	32.1	403.4	6.05	14.12	2.95	40.25	0.6	1.4	19.1	187.6	2.8	6.5	0.05	0.53	0.0	0.02	5.0	79.07	1.1	2.7	4.80	75.90	1.1	2.66
Line	2	8					0	1	6	1	1	7			1		0	1	9	7			4	
Project Totals	56.7	984.0	8.18	17.00	8.58	172.6	0.8	1.6	47.6	819.5	5.2	9.2	0.42	5.35	0.1	0.17	6.7	120.9	1.3	2.9	6.55	117.8	1.2	2.86

- Notes: Emission Estimates provided by Freeport

 A. Assumes two additional supply boat round trip per platform from Port Hueneme to the platforms (3 per quarter).

 B. Assumes two supply boat round trip between Port Hueneme and the platforms to mobilize and demobilize equipment.

 C. Assumes 4 supply boat round trips between two platforms to transfer equipment.

 D. Emissions associated with interplatform moves are all within 25-mile boundary and part of the PTO.

 E. Assumes travel from platforms to Long Beach and Port Hueneme every third day during 180-day period

Appendix B - Point Arguello Unit Facilities

Point Arguello Unit Facilities

Harvest

Original operator: Texaco

Current operator of record: Freeport McMoRan Oil & Gas

 Location:
 34°28'N, 120°40'W

 Distance from shore:
 10.8 km (6.7 mi) (OCS)

 Water depth:
 202 m (662 ft)

Date installed: 1985
First production: 1991
Number of well slots: 50
Number of conductors: 25

Produces: oil and gas

Platform jacket dimensions: 61 x 97 m (200 x 319 ft) (bottom)

Platform footprint: 5,890 m²
Platform base surface area: 1,544 m²
Platform midwater surface area: 7,577 m²
Total removal weight: 35,150 tons
Shell mound size: unknown

Hermosa

Original operator: Chevron

Current operator of record: Freeport McMoRan Oil & Gas

Location: 34°27'N, 120°38'W
Distance from shore: 10.9 km (6.8 mi) (OCS)

Water depth: 179 m (587 ft)

Date installed: 1985
First production: 1991
Number of well slots: 48
Number of conductors: 16

Produces: oil and gas

Platform jacket dimensions: 61 x 85 m (200 x 280 ft) (bottom)

Platform footprint: 5,203 m²
Platform base surface area: 1,319 m²
Platform midwater surface area: 83,784 m²
Total removal weight: 30,868 tons

Shell mound size: two mounds: 30 x 60 ft and 20 ft diameter

Shell mound volume: <500 yd³
Shell mound height: 2 ft
Shell mound bottom slope: 5%

Hidalgo

Original operator: Chevron

Current operator of record: Freeport McMoRan Oil & Gas

Location: 34°29'N, 120°42'W

Distance from shore: 9.5 km (5.9 mi) (OCS)
Water depth: 129 m (423 ft)

Date installed: 1986
First production: 1991
Number of well slots: 56
Number of conductors: 14

Produces: oil and gas

Platform jacket dimensions: 78 x 53 m (257 x 176 ft) (bottom)

Platform footprint: 4,333 m²
Platform base surface area: 1,662 m²

PEIS for Oil & Gas Decommissioning Activities on the POCS

Platform midwater surface area: 71,629 m²
Total removal weight: 23,384 tons
Shell mound size: small and scattered

Shell mound volume: $<500 \text{ yd}^3$ Shell mound height: <2 ftShell mound bottom slope: 4.3% Appendix C - National Marine Fisheries Service Letter of Concurrence



UNITED STATES DEPARTMENT OF COMMERCE National Oceanic and Atmospheric Administration NATIONAL MARINE FISHERIES SERVICE West Coast Region 501 West Ocean Boulevard, Suite 4200 Long Beach, California 90802-4213

June 23, 2020

Refer to NMFS No: WCRO-2019-03765

Richard Yarde Regional Supervisor, Office of Environment BOEM, DOI Regions 8, 9, 10, 12 760 Paseo Camarillo, Suite 102 Camarillo, California 93010

Re: Endangered Species Act Section 7(a)(2) Concurrence for the Point Arguello Field Platforms Well Conductor Casing Removal Project

Dear Mr. Yarde:

On the 17th of December, 2019, NOAA's National Marine Fisheries Service (NMFS) received your request for a written concurrence that the approval of an Application for Permit to Modify (APM) by the Bureau of Ocean Energy Management (BOEM) is not likely to adversely affect (NLAA) species listed as threatened or endangered or critical habitats designated under the Endangered Species Act (ESA). This response to your request was prepared by NMFS pursuant to section 7(a)(2) of the ESA, implementing regulations at 50 CFR 402, and agency guidance for preparation of letters of concurrence. This letter supersedes the letter sent on June 15th 2020 due to the need to make a technical correction to the inspection time window.

This letter underwent pre-dissemination review using standards for utility, integrity, and objectivity in compliance with applicable guidelines issued under the Data Quality Act (section 515 of the Treasury and General Government Appropriations Act for Fiscal Year 2001, Public Law 106-554). A complete record of this consultation is on file at Long Beach Office

Proposed Action and Action Area

The applicant (Freport-McMoRan Oil & Gas) is removing 62 24-inch in diameter Well Conductor Casings from three off-shore oil platforms known as The Point Arguello Unit located on the outer continental shelf of the Santa Barbara Channel (Figure 1). Support vessels for the action will come from Port Hueneme. The cut conductor casings are going back to shore via barge to the Port of Long Beach. Fourteen conductors have been identified for removal from the Hidalgo Platform at 430ft deep, 19 conductors from the Harvest Platform at 675ft deep, and 29 conductors from the Hermosa Platform at 603ft deep.

The proposed action will occur in two phases over a period of approximately 6 months. The first phase will use a precision high pressure water and garnet abrasive grain stream to cut through the conductors. This initial cut will be performed 15ft below the mudline. It will take approximately 15 hours to get the equipment in place however, the actual cutting during this initial phase will take up to approximately 1.5 hours. Phase two will involve pulling the conductor pipe onto the platform using a well extraction tower and cutting the pipe out of the water into 45ft sections

with either a diamond wire or guillotine saw. The 45ft sections of pipe will be brought to Long Beach, 60 round trips total for all three platforms.

These activities are set to occur in an action area that includes the Point Arguello facilities on the outer continental shelf of the Santa Barbara Channel as well as support vessels coming from Port Hueneme and the route to the Port of Long Beach from the Point Arguello Facilities for the cut pipe sections.

In order to mitigate the potential impact to listed species from acoustic impacts BOEM submitted the following monitoring plan.

- 1. Specific crewmembers will be assigned to conduct visual clearance for ESA-listed whales (blue, fin, sei or humpback whales).
- 2. These crewmembers will:
 - a. be trained with the Wildlife and Fisheries Training video generated by Pacific Offshore Operators, LLC.
 - b. have visual acuity in both eyes (correction is permissible) sufficient to discern
 moving targets at the water's surface with ability to estimate target size and
 distance. Use of binoculars or spotting scope may be necessary.
 - c. the ability to communicate orally, by radio or in person, with project personnel to provide real time information on marine mammals observed in the area, as needed.
 - d. complete the form provided, as detailed as possible, describing conditions prior
 to, and after, the initial cut for each conductor, including any sighting event,
 during periods of visual clearance/inspection.
- 3. Visual clearance includes:
 - a. 30-minute inspection of a 200 m clearance zone, made from the cutting site on the platform, seaward, to ensure no ESA-listed whales are within the clearance zone before initial cutting starts.
 - b. 30-minute inspection of a 200 m clearance zone, after initial cutting has been completed, made from the cutting site on the platform, in a seaward are, to detect if any ESA-listed whales were exposed to cutting activities.
- 4. Clarification of various possible scenarios:
 - a. If the 200 m zone is clear of ESA-listed whales for 30 minutes but initial cutting is delayed, for any reason, another 30 minute visual inspection/clearance of the 200 m clearance zone must be done.
 - b. If no ESA-listed whales are seen within the 200 m clearance zone, cutting can be started immediately, and continue until completion.
 - c. If an ESA-listed whale is sighted within the 200 m clearance zone, cutting will be delayed until the whale has moved more than 200 m away from the cutting site, at which time cutting may commence.
 - d. If an ESA-listed whale is seen subsequent to the start of cutting, the crewmember assigned to visual duties must note the occurrence using the form provided, but cutting may continue.
- 5. Reporting requirements:
 - All forms will be submitted to the BSEE compliance officer within 30 days after completion of all conductor removal activities.

- Any observations of injured or dead marine mammals, related or unrelated to the activities, will be immediately reported to NOAA's West Coast Region Stranding Hotline at 1-866-767-6114.
- c. Any observations of entangled marine mammals will be reported to the Entanglement Reporting Hotline at 1-877-767-9425 and/or the USCG: VHF Ch. 16.

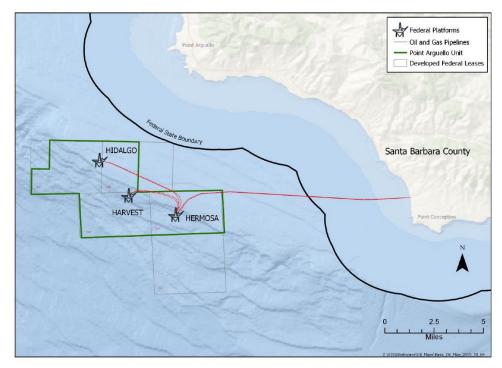


Figure 1. Location of Point Arguello Field wells

Action Agency's Effects Determination

BOEM has determined that noise and vessel strikes are the only potential impacting factors associated with the action and provided the following analysis

Noise impacts

The only sound source provided that has the potential to cause adverse effects to listed species for this project is a high pressure abrasive grain cutting tool that will be lowered inside the conductor pipe to cut it 15 feet below the mudline. This continuous sound source has a sound level in air of 92dBA re 20µPa. For in water acoustics a conversion factor of 26 dB [20×log(20/1)] plus an addition of 35.5 dB, to account for water density and sound speed in water, results in a point sound source of 154 dB re 1 µPa @1m. Given that the cutting will occur 15ft below the mudline there is an additional correction due to the attenuation of sound through the sediment. Studies of this attenuation for explosive removal techniques, which have a similar

frequency content (Dzwilewski, et al., 2003; Argo and Dzwilewski, 2019), show that the coupling efficiency of about 44% is expected for 24 inch diameter pipes. This is equivalent to an approximately -7 dB and results in a point sound source of (154-7, or) 147 dB re 1 μ Pa @1m. Assuming spherical spreading the sound should reduce to 120 dB, the current threshold for level B harassment of marine mammals, at 22.3 meters¹. Given that this point source will be approximately 5 m below the mudline the isopleth will only extend 17.3 m above the sea floor

Vessel strike

Vessel operations will follow the normal operating procedures already in place for platform support vessels. Vessels will be limited in speed to 10 knots and the crews have been trained with the Wildlife and Fisheries training video generated by Pacific Offshore Operators. Vessels will use the National Traffic Separation Scheme routes. BOEM concluded that using these routes and practicing standard avoidance procedures with the additional reduced spatial and temporal overlap of the species minimizes the potential impacts.

BOEM concluded that the potential impacting factors from the action may affect but are not likely to adversely affect (NLAA): blue whale (Balenoptera musculus), fin whales (B. physalua), humpback whale (Megaptera novaeangliae), sei whale (B. botealis), sperm whale (Physeter microcephalus), Guadalupe fur seals (Arctocephalus townsendi). Additionally for the following species BOEM determined that there is little temporal and spatial overlap of the project action area with these species and therefore the actions are NLAA for leatherback sea turtles (Dermochelys coriacea, loggerhead sea turtle (Caretta caretta), scalloped hammerhed shark (Sphyrna lewini), steelhead trout (Oncorhynchus mykiss), and green sturgeon (Acipenser medirostris) BOEM determined no effect to any associated designated critical habitat.

The following are listed species that BOEM has made a determination of NLAA for the associated activities.

Common name	Scientific Name	Potential Impacting Factors	ESA listing	Critical Habitat determination	Citation(s) for listing determinations
Blue whale	Balaenoptera musculus	Vessel strike and sound	Endangered	N/A	35 FR 18319; December 2, 1970
Fin whale	Balaenoptera physalus	Vessel strike and sound	Endangered	N/A	35 FR 8491; June 2, 1970
Humpback whale - Central America distinct population segment (DPS)	Megaptera novaeangliae	Vessel strike and sound	Endangered	N/A	81 FR 62260; September 8, 2016

¹ Under the Marine Mammal Protection Act level B acoustic thresholds are used to determine when behavioral disturbance of a marine mammal has occurred. In the ESA context, these thresholds are informative as the thresholds at which we might expect either behavioral changes or physical injury to an animal to occur, but the actual anticipated effects would be the result of the specific circumstances of the action.

Humpback whale - Mexico DPS	Megaptera novaeangliae	Vessel strike and sound	Threatened	N/A	81 FR 62260; September 8, 2016
Sei whale	Balaenoptera borealis	Vessel strike and sound	Endangered	N/A	35 FR 12024; December 2, 1970
Sperm whale	Physeter macrocephalus	Vessel strike and sound	Endangered	N/A	35 FR 18319; December 2, 1970
Guadalupe fur seal	Arctocephalus townsendi	Vessel strike and sound	Threatened	N/A	50 FR 51252; December 16, 1985
Leatherback sea turtle	Dermochelys coriacea	Vessel strike and sound	Endangered	No effect	35 FR 8491 June 2, 1970
Loggerhead sea turtle	Caretta caretta	Vessel strike and sound	Endangered	N/A	76 FR 58868 September 22, 2011
Scalloped hammerhead shark	Sphyrna lewini	Sound	Endangered	N/A	79 FR 38213;
Steelhead trout - Southern California ESU	Oncorhynchus mykiss	Sound	Endangered	No effect	71 FR43937 August 18, 1997
Steelhead trout - South-Central California ESU	Oncorhynchus mykiss	Sound	Threatened	No effect	62 FR 43937 August 18, 1997
Green sturgeon	Acipenser medirostris	Sound	Threatened	No effect	71 FR 17757 April 7, 2006

Consultation History

An Essential Fish Habitat consultation was conducted between NMFS and BOEM and a response was sent from NMFS on 11/25/2019. NMFS received BOEM's request for ESA consultation on December 17th 2019. Additional information was requested through email in December and a response was received in early January. BOEM submitted a monitoring plan in March for the observation of ESA listed cetaceans. The original schedule was updated by BOEM via email on May 29th 2020 due to the adjusted timing due to the COVID-19 evacutations

ENDANGERED SPECIES ACT

Effects of the Action

Under the ESA, "effects of the action" are all consequences to listed species or critical habitat that are caused by the proposed action, including the consequences of other activities that are caused by the proposed action. A consequence is caused by the proposed action if it would not occur but for the proposed action and it is reasonably certain to occur. Effects of the action may occur later in time and may include consequences occurring outside the immediate area involved in the action (50 CFR 402.02). In our analysis, which describes the effects of the proposed action, we considered 50 CFR 402.17(a) and (b). When evaluating whether the proposed action is not likely to adversely affect listed species or critical habitat, NMFS considers whether the effects are expected to be completely beneficial, insignificant, or discountable. Completely beneficial effects are contemporaneous positive effects without any adverse effects to the species or critical habitat. Insignificant effects relate to the size of the impact and should never reach the scale where take occurs. Effects are considered discountable if they are extremely unlikely to occur.

This analysis considers vessels strikes and noise as possible effects of the proposed action.

Effects to Large Whales

Large whales that may be commonly found within the action area include blue whales, fin whales, and humpback whales. Both blue whales and fin whales are listed globally as endangered under the ESA, while both the endangered Central America distinct population segment (DPS) and the threatened Mexico DPS of humpbacks forage in the area, generally in the spring and summer before they migrate south to their breeding grounds.

The Eastern North Pacific Stock of blue whales ranges from the northern Gulf of Alaska to the eastern tropical Pacific (Carretta et al. 2016). Nine biologically important areas for blue whale feeding are identified off the California coast (Calambokidis et al. 2016). Most of this stock is believed to migrate south to spend the winter and spring in high productivity areas off Baja California, in the Gulf of California, and on the Costa Rica Dome. Therefore, we would anticipate that during the late spring, summer, and early fall, blue whales may be found within the action area. Blue whales occur primarily in offshore deep waters (but sometimes near shore, e.g. the deep waters in Monterey Canyon, CA) and feed almost exclusively on euphausiids.

The North Pacific population of fin whales summers from the Chukchi Sea to California, and winters from California southward. Fin whales occur year-round off California, Oregon, and Washington in the California Current, with aggregations in southern and central California (Carretta et al. 2017). Association with the continental slope is common (Schorr et al. 2010). Fin whales feed on planktonic crustaceans, including Thysanoessa sp. euphausiids and Calanus sp. copepods, and schooling fish, including herring, capelin and mackerel (Aguilar 2009).

Humpback whales are found in all oceans of the world and migrate from high latitude feeding grounds to low latitude calving areas. They are typically found in coastal or shelf waters in summer and close to islands and reef systems in winter (Clapham 2009). Humpbacks primarily occur near the edge of the continental slope and deep submarine canyons, where upwelling concentrates zooplankton near the surface for feeding.

As mentioned above, the two DPSs that forage off California include the endangered Central America DPS and the threatened Mexico DPS. There is still some mixing between these populations on the feeding grounds although they are still considered distinct populations.

Sei whales are rarely seen during NMFS ship-board surveys and there has only been one stranding (ship strike) in the action area over the last 30 years; therefore, we do not anticipate there to be an effect to this species. Sperm whales are typically found foraging in deep water, canyons and escarpments and would therefore rarely be found in the action area (particularly within the routes used to transport personnel from the mainland to the platforms); therefore we do not anticipate there to be an effect of this action on sperm whales.

Vessel Strikes

Large whales are at risk of vessel strikes. Based on documented reports over the last 30 years (1986-2019), within the action area (San Luis Obispo County south to San Diego County), a total of 52 large whales have been struck by vessels and stranded (1.7/year). Of this total, there were 14 blue whales, 18 fin whales, 1 sei whale, 6 humpback whales, 25 gray whales, and 17 unidentified whales, some of which were likely gray whales, given that 25 ship-struck whales within the defined action area were identified as gray whales. Apportioning the unidentified ship-struck whales to a particular ESA-listed whale species based on the proportion of identified species in the stranding records, a total of 17 blue whales (0.5/year), 22 fin whales (0.7/year) and 7 humpbacks (0.3/year) may have been struck by vessels over the last 33 years. In most cases, we have little to no information on the size, speed, and/or location of the vessel strikes, particularly since large oil tankers and cargo vessels have entered into ports carrying a dead whale on their bow with no knowledge of a strike. We are also aware that ship strikes determined due to reports and/or stranded animals are an underestimate of actual strikes based on previous studies (Rockwood et al, 2017).

The southern California Bight has been identified as an important foraging area for blue, fin, and humpback whales (Redfern et al. 2013; Calambokidis et al. 2015) and they can be found year-round, particularly humpback whales (Becker et al. 2017). Feeding hotspots for blue and humpback whales have been found in waters near the ports of Los Angeles and Long Beach, where they may intersect with vessels transiting to and from the ports, which could increase their vulnerability to being struck by a vessel.

There have been no reports of vessel strikes associated with oil and gas development and production in the 30 year record. Vessels will be limited to a maximum speed of 10 knots. The role of ship speed and impacts on large whales has been studied and found that the probability of serious injury or mortality increases with ship speeds (Conn and Silber 2013). Similarly, vessel speed may have some effect on the likelihood of a strike occurring where probability of a strike increases with vessel speed (Gende et al. 2011; McKenna et al. 2015). Further, vessel (and platform) operators are required to complete wildlife and fisheries awareness training, which should help minimize the risk of a whale strike by allowing vessels an opportunity to evade large whales detected in the area. The combination of observers and vessel speed limits is expected to minimize the chances of a vessel strike, including strikes that could cause serious injury or mortality. In addition, the number of vessel transits over the course of the proposed action, 60 round trips, compared to the Port of Long Beach, Draft Master Plan Air Emission Inventory (POLB, 2019) which states that 7000 vessel transits occur annually amounting to 19 transits per day, and the low numbers of blue whales, fin whales, and humpback that are struck by vessels in

the action area, we anticipate that the likelihood of a large whale (i.e., fin whales, blue whales, the Mexico humpback whale DPS, and the Central America humpback whale DPS) being struck by vessels for this project to be extremely low, and therefore discountable. While we do not expect strikes to occur, vessel speeds should also minimize the severity of impacts to large whales should a strike occur.

Noise Exposure

Given the monitoring plan described above and the small isopleth that will occur near the sea floor in 400 to 700 ft depth coupled with the fact that these large whales are not known to be benthic feeders reduces the chances of the whales entering the 120 dB isopleth. Therefore the potential for noise exposure is extremely low and therefore discountable.

Effects to Guadalupe fur seal

Guadalupe fur seals, an otariid species designated as threatened in 1985, may be found in the action area, although they are generally considered rare, particularly compared to the vast abundance of non-listed pinnipeds found in the area. Guadalupe fur seals pup and breed primarily at Guadalupe Island, Mexico. In 1997, a second rookery was discovered at Isla Benito del Este, Baja California, and a pup was born at San Miguel Island, California (Melin and DeLong 1999). Since 2008, individual adult females, subadult males, and between one and three pups have been observed annually on San Miguel Island and an adult male has regularly been found at San Nicolas Island (NMFS-AKFSC unpublished data).

Researchers know little about the whereabouts of Guadalupe fur seals during the non-breeding season, from September through May, but they are presumably solitary when at sea. Guadalupe fur seals may primarily extend their range approximately 20 km from the breeding areas to account for the main haulout and foraging areas. While distribution at sea is relatively unknown until recently, Guadalupe fur seals may migrate at least 600 km from the rookery sites, based on observations of individuals. Indeed, strandings of Guadalupe fur seals have occurred along the entire U.S. west coast, particularly in recent years, suggesting that the seal may be expanding its range (Hanni et al. 1997; NMFS-West Coast Region-stranding program unpublished data).

Vessel Strikes

Like all otariids, Guadalupe fur seals are fast and nimble swimmers and are very likely to move out of the way of vessels. Based on our review of 34 years of stranding records (1986-2019, there have been no reports of vessel strikes of Guadalupe fur seals. Therefore, the likelihood that a Guadalupe fur seal would be struck as a result of vessel activity associated with the proposed action is extremely low, and discountable.

Noise Exposure

Guadalupe fur seals are known to forage mostly at night at depths of around 65ft and are not anticipated to dive down to a depth where they would enter the 120dB isopleth additionally these initial cuts will only occur during the day, therefore effects from noise exposure is extremely unlikely and therefore, discountable.

Effects to Sea Turtles

Leatherback turtles lead a completely pelagic existence, foraging widely in temperate and tropical waters except during the nesting season, when gravid females return to tropical beaches to lay eggs. Leatherbacks are highly migratory, exploiting convergence zones and upwelling areas for foraging in the open ocean, along continental margins, and in archipelagic waters.

Satellite tracking of post-nesting females and foraging males and females, as well as genetic analyses of leatherback turtles caught in U.S. Pacific fisheries or stranded on the U.S. west coast indicate that leatherbacks found off the California are from the western Pacific nesting population (Benson et al. 2007, 2011), which is declining at an alarming rate (Talipatu et al. 2013). Leatherbacks rarely strand in southern California, although recently, a subadult leatherback stranded in Sunset Beach (October, 2017). Leatherback critical habitat was designated in 2012 and is located within the northern part of the action area, specifically from Point Arena to Point Arguello east of the 3,000 meter depth contour. The primary constituent element considered essential for the conservation of leatherbacks is "the occurrence of prey species, primarily scyphomedusae of the order Semaeostomeae (Chrysaora, Aurelia, Phacellophora, and Cynea, of sufficient condition, distribution, diversity, and density necessary to support individual as well as population growth, reproduction, and development of leatherbacks."

The endangered north Pacific loggerhead DPS documented off the U.S. west coast are primarily found south of Point Conception, California in the Southern California Bight (Bight), which is within the action area. These turtles originate from nesting beaches in Japan, where the number of females returning to nest has been increasing in recent years. Increases in loggerhead density are typically tied to warm water conditions in the Bight and density significantly decreases in other years. For example, NMFS conducted aerial surveys of the Bight in 2015 (a year when the sea surface temperatures were anomalously warm, and an El Niño was occurring) and documented thousands of loggerheads throughout the area (T. Eguchi, NMFS, personal communication, 2017), likely feeding on pelagic red crabs and pyrosomes, their preferred prey.

Vessel Strikes

Our west coast stranding program has collected records of vessel strikes and other human interaction-related (or undetermined) strandings of sea turtles since the late 1950s, although recorded strandings increased in the early 1980s. From 1958 through 2019 leatherbacks, and loggerheads have rarely been reported as likely struck by vessels in the action area, with 4 leatherbacks (0.07/year), and 3 loggerhead (0.05/year) reported over the last 61 years. Given the rarity of these events reported, and the generally low density of leatherbacks and loggerheads in the action area, we consider the probability of vessel strikes associated with the proposed activity to be extremely low, and discountable.

Noise Exposure

Given that the 120 dB isopleth is at the sea floor between 400ft to 700ft depths no turtles are anticipated to be in the vicinity during the initial cut and the effects of noise exposure are therefore discountable.

Scalloped Hammerhead Shark

Scalloped hammerhead sharks can be found in coastal warm temperate and tropical seas worldwide. They occur over continental and insular shelves, as well as adjacent deep waters, but are seldom found in waters cooler than 22° C (Compagno 1984; Schulze-Haugen and Kohler 2003). These sharks range from the intertidal and surface to depths of up to 450-512 m (Sanches 1991; Klimley 1993), with occasional dives to even deeper waters (Jorgensen *et al.*, 2009). They have also been documented entering enclosed bays and estuaries (Compagno 1984).

The Eastern Pacific DPs of scalloped hammerhead sharks have a core range from 32°N latitude south to northern Peru, around 4°S latitude. This is completely out of the action area, however

there have been 26 observations of scalloped hammerhead sharks in southern California waters since the first sighting in 1977 (Fusaro and Anderson 1980; Siegel 1985; Lea and Rosenblatt 2000; Shane 2001; Galante 2014). These observations have been sporadic and only associated with unusually warm water, as occurs during El Niño Southern Oscillation (ENSO) events.

Noise Exposure

Given the rarity of occurrence in southern California and the species preference for warm water, the chances of noise exposure near the sea floor during the initial cut are extremely unlikely and therefore discountable.

Vessel Strike

NMFS stranding network data has no reports of a scalloped hammerhead shark being struck by a vessel. These sharks can be found near the surface and they can be fast and agile swimmers and will likely move away from an approaching vessel to avoid a strike. Additionally the ships will be operating at reduced speeds and have crews trained to watch for marine animals therefore NMFS anticipates that a vessel strike of a scalloped hammerhead shark is extremely unlikely to occur and is therefore discountable.

Stealhead trout - South-Central and Southern California coastal ESUs

The South-Central California Coast steelhead ESU is listed as threatened and is comprised of a suite of steelhead populations that inhabit coastal stream networks from the Pajaro River (within Monterey Bay) south to, but not including the Santa Maria River NMFS conducted its most recent five-year status review for this ESU in 2016 (NMFS 2016a) and concluded that little had changed since the last status review in 2011, with declines attributed to agriculture, mining and urbanization activities that have resulted in the loss, degradation and fragmentation of riverine habitat. Little is known of the oceanic distribution of this ESU, although NMFS (2016a) noted that ocean harvest of steelhead is extremely rare (and prohibited by California Department of Fish and Wildlife) and is therefore likely an insignificant impact, although past exploitation rates likely contributed to its decline.

The Southern California Coast steelhead ESU is listed as endangered and is comprised of a suite of steelhead populations that inhabit coastal stream networks from the Santa Maria River system south to the U.S.-Mexico border. NMFS recently conducted a five-year status review for this ESU (NMFS 2016b). As with most U.S. west coast salmon and steelhead stocks, this ESU has declined substantially from their historic numbers. Multiple factors have contributed to the decline of individual populations, including the loss of freshwater and estuarine habitat, periodic poor ocean conditions, and a variety of land-use, flood control, and water management practices, which have impacted many watershed-wide processes. As with the South-Central California Coast steelhead ESU, little is known of threats to steelhead during their oceanic life stage.

Noise Exposure

The ocean going phase steelhead are epipelagic and seldom occur at depths greater than 10 meters (Light et al 1989). Additionally fish species generally have a higher threshold for behavioral responses to sound than marine mammals. It is very unlikely that steelhead would be present at depths between 400 to 700 feet where the initial cut will occur. It is unlikely that even if a fish was present, exposure to the sound would cause any behavioral response, therefore the effects of sound exposure are insignificant and discountable.

Green Sturgeon - southern DPS

The green sturgeon is an anadromous, long-lived, and bottom-oriented fish species in the family Acipenseridae. NMFS listed the Southern DPS of green sturgeon as threatened under the ESA in 2006 (71 FR 17757, April 7, 2006) and originates from coastal watersheds south of the Eel River, with spawning confirmed in the Sacramento River system. Critical habitat was designated in 2009 and included coastal marine areas (to a depth of 60 fathoms) and specified riverine, estuarine, and areas from Monterey Bay, California to the U.S.-Canadian border (outside of the SCPA). After migrating out of their natal rivers, subadult green sturgeon move between coastal waters and various estuaries along the U.S. West Coast. Relatively little is known about how green sturgeon use habitats in the coastal ocean and in estuaries, or the purpose of their episodic aggregations there at certain times (Lindley et al. 2011). While in the ocean, archival tagging indicates that green sturgeon occur between 0 and 200 m depths, but spend most of their time between 20—80 m in water temperatures of 9.5—16.0°C (Huff et al. 2011). They are generally demersal but make occasional forays to surface waters, perhaps to assist their migration (Kelly et al. 2007).

Noise Exposure

Little is known of the southern DPS of green sturgeon's presence within the action area, but they are rarely found south of Monterey Bay, where incidental take of the southern DPS has been documented in bottom-set trawl fishery targeting halibut. Given their preference for deeper coastal habitat, and their rare documented presence in the action area, it is highly unlikely that individuals from the southern DPS of green sturgeon would be exposed to the sound from the initial cut and this effect is discountable.

Conclusion

Based on this analysis, NMFS concurs with BOEM that the proposed action is not likely to adversely affect the subject listed species.

Reinitiation of Consultation

Reinitiation of consultation is required and shall be requested by BOEM or by NMFS, where discretionary Federal involvement or control over the action has been retained or is authorized by law and (1) the proposed action causes take; (2) new information reveals effects of the action that may affect listed species or critical habitat in a manner or to an extent not previously considered; (3) the identified action is subsequently modified in a manner that causes an effect to the listed species or critical habitat that was not considered in the written concurrence; or (4) a new species is listed or critical habitat designated that may be affected by the identified action (50 CFR 402.16). This concludes the ESA consultation.

Please direct questions regarding this letter to Thomas Coleman <u>Thomas.coleman@noaa.gov</u> (562) 980 3209

Sincerely,

Penny Ravelas

Long Beach Office Branch Chief Protected Resources Division

cc: Administrative File: 151422WCR2020PR00011

LITERATURE CITED

Aguillar, A. 2009. Fin whale Balaenoptera physalus. Pages 433-437, in W.F. Perrin, B. Wtirsig, and H.G.M. Thewissen (eds.), Encyclopedia of Marine Mammals, Academic Press, San Diego, CA. 1316 pages.

Barlow, J. and K.A. Forney. 2007. Abundance and population density of cetaceans in the California Current ecosystem. Fishery Bulletin 105:509-526.

Becker, E.A., K.A. Forney, BJ. Thayre, A.J. Debich, G.S. Campbell, K. Whitaker, A.B. Doub las, A. Gilles, R. Hoopes, and J.A. Hildebrand. 2017. Habitat-based density models for three cetacean species off southern California illustrate pronounced seasonal differences. Frontiers in Marine Science. May 2017; 4:121.

Benson, S.R., Forney, K.A., Harvey, J.T., Carretta, J.V., and Dutton, P.H. 2007. Abundance, distribution, and habitat of leatherback turtles (Dermochelys coriacea) off California 1990- 2003. Fisheries Bulletin 105:337-347.

Benson, S.R., T. Eguchi, D.G. Foley, K. A. Forney, H. Bailey, C. Hitipeuw, B.P. Samber, R.F. Tapilatu, V. Rei, P. Ramohia, J. Pita, and P.H. Dutton. 2011. Large-scale movements and highuse areas of western Pacific leatherback turtles, Dennochelys coriacea. Ecosphere. Volume 27. Article 84.

Calambokidis, J. and J. Barlow. 2013. Updated abundance estimates of blue and humpback whales off the US west coast incorporating photo-identifications from 2010 and 2011. Document PSRG-201313 presented to the Pacific Scientific Review Group, April 2013. 7 p.

Carretta, J. V., E. M. Oleson, J. Baker, D. W. Weller, A. R. Lang, K. A. Forney, M. M. Muto, B. Hanson, A. J. Orr, H. Huber, M. S. Lowry, J. Barlow, J.E. Moore, D. Lynch, L. Carswell, and R. L. Brownell Jr. 2016. U.S. Pacific Marine Mammal Stock Assessments: 2015. NOAA Technical Memorandum. NMFS. NOAA-TM-NMFS-SWFSC-561.

Carretta, J.W., K.A. Forney, E.M. Olson, D.W. Weller, A.R. Lang, J. Baker, M.M. Muto, B. Hanson, A.J. Orr, H. Huber, M.S. Lowry, J. Barlow, J.E. Moore, D. Lynch, L. Carswell, and R.L. Brownell. 2017. U.S. Pacific draft marine mammal stock assessments: 2016. NOAA-TM-NMFS-SWFSC-577.

Clapham, P.J. 2009. Humpback whale Megaptera novaeangliae. Pages 582-585, in W.F. Perrin, B. Wtirsig, and H.G.M. Thewissen (eds.), Encyclopedia of Marine Mammals, Academic Press, San Diego, CA. 1316 pages.

Compagno, L. J. V. 1984. Sharks of the World. An annotated and illustrated catalogue of shark species known to date. Part II (Carcharhiniformes). FAO Fisheries Synopsis No. 125, Vol. 4, Part II. FAO, Rome.

Conn, P.B., Silber, G.K., 2013. Vessel speed restrictions reduce risk of collision-related mortality for North Atlantic right whales. Ecosphere 4(4):43. http://dx.doi.org/10.1890/ES 13-00004.1

DZWILEWSKI, P. T. & FENTON, G. (2003): Shock Wave/Sound Propagation Modeling Results for Calculating Marine Protected Species Impact Zones During Explosive Removal of Offshore Structures. OCS Study MMS 2003-059, pp. 1-39. New Orleans, LA, U.S. Department of the Interior, Minerals Management Service, Gulf of Mexico OCS Region.

Fleischer, L.A. 1987. Guadalupe fur seal, Arctocephalus tow11se11di. In: J.P. Croxall and R.L. Gentry (eds), Status, biology, and ecology of fur seals, pp. 43-48, pp. 43-48. NOAA Technical Report NMFS 51.

Gende, S., N. Hendrix, K. Harris, B. Eichenlaub, J. Nelson, and S. Pyare. 2011. A Bayesian approach for understanding the role of ship speed in whaleship encounters. Ecological Applications 21:2233-2240.

Hanni, K.D., S.A. D.J. Long, R.E. Jones, P. Pyle, and L.E. Morgan. 1997. Sightings and strandings of Guadalupe fur seals in central and northern California, 1988-1995. Journal of Mammology. 78:684:690.

Huff, D. D., S. T. Lindley, P. S. Rankin, and E. A. Mora. 2011. Green Sturgeon Physical Habitat Use in the Coastal Pacific Ocean. PLOS ONE 6(9):e25156.

Jorgensen, S.J., Klimley, A.P. and A.F. Muhlia-Melo. 2009. Scalloped hammerhead shark Sphyrna lewini, utilizes deep-water, hypoxic zone in the Gulf of California. Journal of Fish Biology 74: 1682–1687

Kelly, J. T., A. P. Klimley, and C. E. Crocker. 2007. Movements of Green Sturgeon, *Acipenser medirostris*, in the San Francisco Bay Estuary, California. Environmental Biology of Fishes 79(3-4):1-44.

Klimley, A.P. 1993. Highly directional swimming by scalloped hammerhead sharks, Sphyrna lewini, and subsurface irradiance, temperature, bathymetry, and geomagnetic field. Marine Biology 117: 1–22.

Light, J. T., C. K. Harris, and R. L. Burgner. 1989. Ocean distribution and migration of steelhead (Oncorhynchus mykiss, formerly Salmo gairdneri). (Document submitted to the International North Pacific Fisheries Commission.) 50 pp. FRI-UW-8912. Fisheries Research Institute, University of Washington, Seattle.Lindley, S. T., M. L. Moser, D. L. Erickson, M. Belchik, D. W. Welch, E. L. Rechisky, J. T. Kelly, J. Heublein, and A. P. Klimley. 2008. Marine Migration of North American Green Sturgeon. Transactions of the American Fisheries Society 137(1):182-194.

M. F. McKenna, J. Calambokidis, E. M. Oleson, D. W. Laist, J. A. Goldbogen. 2015. Simultaneous tracking of blue whale and large ships demonstrates limited behavioral responses for avoiding collision. Endangered Species Research. Vol. 27: 219-232, 2015.

Melin, S. R., and R. L. DeLong. 1999. Observations of a Guadalupe fur seal (*Arctocephalus townsendi*) female and pup at San Miguel Island, California. Marine Mammal Science, 15(3), 885–887.

Nelson, T.C., P. Doukakis, S.T. Lindley, A.D. Schreier, J.E. Hightower, L.R. Hildebrand, R.E. Whitlock, and M.A.H. Webb. 2010. Modem technologies for an ancient fish: tools to inform management of migratory sturgeon stocks. A report for the Pacific Ocean Shelf Tracking (POST) Project.

NMFS. 2016b. 5-year review: summary and evaluation of Southern California Coast Steelhead Distinct Population Segment. National Marine Fisheries Service. West Coast Region. California Coastal Office. Long Beach, California.

Redfern, J., M. McKenna, T. Moore, J. Calambokidis, M.L. DeAngelis, E.A. Becker, J. Barlow, K.A. Forney, P. Fiedler, and SJ. Chivers. 2013. Assessing the risk of ships striking large whales in marine spatial planning. Conservation Biology 27:292-302.

Rockwood RC, Calambokidis J, Jahncke J. 2017 High mortality of blue, humpback and fin whales from modeling of vessel collisions on the U.S. West Coast suggests population impacts and insufficient protection. PLoS ONE 12(8): e0183052. https://doi.org/10.1371/journal.pone.0183052

Sanches, J.G. 1991. Catálogo dos principais peixes marinhos da República de Guiné-Bissau. Publicações avulsas do I.N.I.P. No. 16. 429 p. as cited in Froese, R. and D. Pauly, Editors. 2000. FishBase 2000: concepts, design and data sources. ICLARM, Los Baños, Laguna, Philippines. 344 p

Schorr, G.S., E.A. Falcone, J. Calambokidis, and R.D. Andrews. 2010. Satellite tagging of fin whales off California and Washington in 2010 to identify movement patterns, habitat use, and possible stock boundaries. Report prepared under Order No. JG 133F09SE4477 to Cascadia Research Collective, Olympia, WA from the Southwest Fisheries Science Center, National Marine Fisheries Service La Jolla, CA 92037 USA 9pp.

Schulze-Haugen, M. and N.E. Kohler (eds.). 2003. Guide to Sharks, Tunas, & Billfishes of the U.S. Atlantic and Gulf of Mexico. RI Sea Grant/National Marine Fisheries Service.

Tapilatu. R.F., P.H. Dutton, T. Wibbels, H.V. Fedinandus, W.G. Iwanggin, and B.H. Nugroho. 2013. Long-term decline of the western Pacific leatherback, Demwchelys coriacea; a globally important sea turtle population. Ecosphere 4(2):25.

